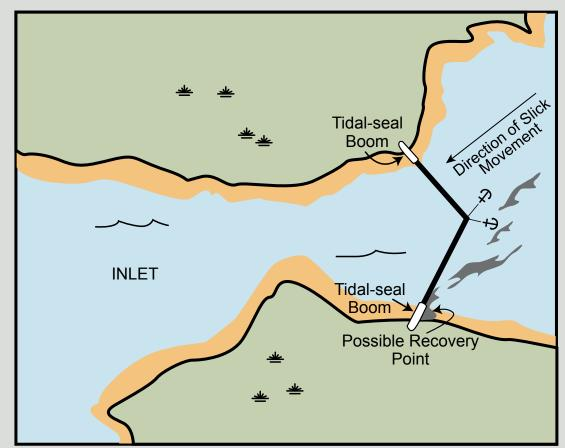
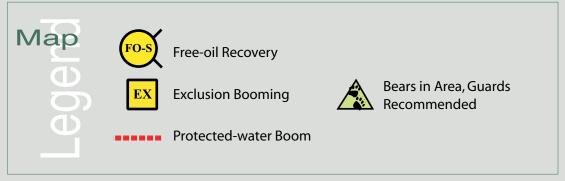
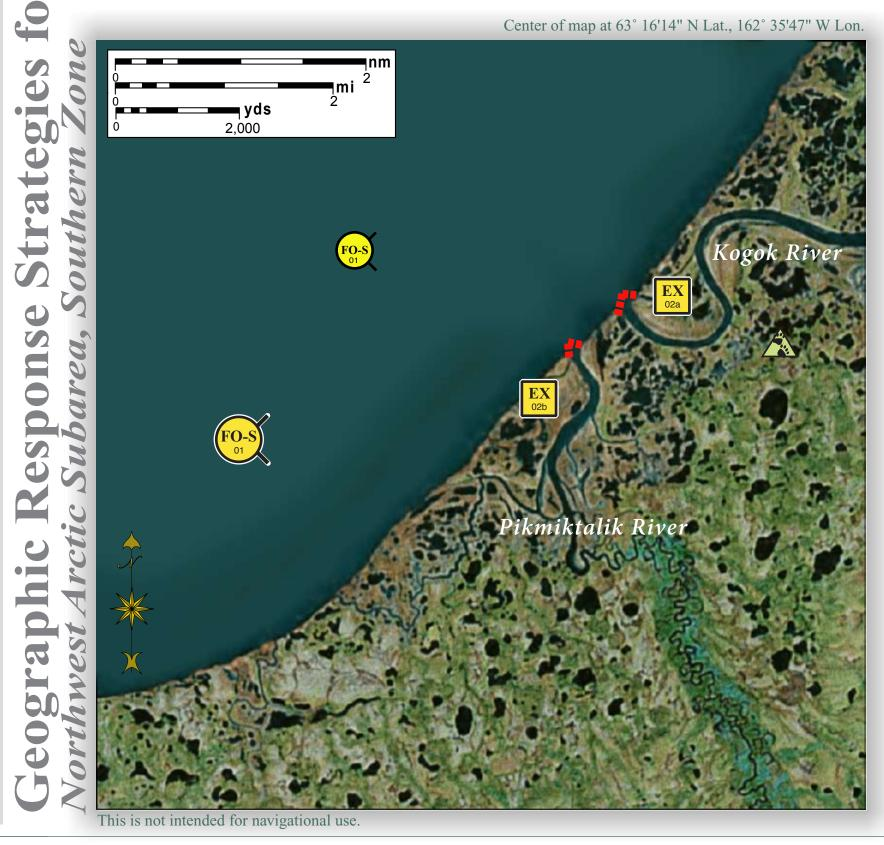
An example of the *Exclusion Booming Tactic*. Actual deployment should be adjusted for local conditions.





Aerial photography of this area is unavailable at this time, but may be included as it becomes available.

Kogok & Pikmiktalik Rivers, NWA-S30



ID	Location and Description	Response Strategy	Implementation	Response Resources	Staging Area	Site Access	Resources Protected (months)	Special Considerations
S-30-01	Kogok & Pikmiktalik Rivers Nearshore waters in the general area of: Lat. 63° 23.62 N Lon. 162°29.49 W	Free-oil Recovery Maximize free-oil recovery in the offshore & nearshore environment of Kogok & Pikmiktalik Rivers depending on spill location and trajectory.	Deploy free-oil recovery strike teams upwind and up current of Kogok & Pikmiktalik Rivers. Use aerial surveillance to locate incoming slicks.	Deploy multiple free-oil recovery strike teams as required to maximize interception of oil before it impacts sensitive areas.	Stebbins	Via marine waters Chart 16240	Same as S-30-02	Vessel master should have local knowledge. Use extreme caution, shoal waters with numerous reefs and rocks.
S-30-02 EX	Kogok & Pikmiktalik Rivers a. Lat. 63° 23.99 N Lon. 162°24.98 W b. Lat. 63° 22.29 N Lon. 162°26.91 W	Exclude oil from enteringing Kogok & Pikmiktalik Rivers. If ocean conditions do not allow deployment at river mouth, back up tactic into river until successful deployment.	Deploy anchors and boom with skiffs (class 6). Place and anchor the specified amount of protected-water boom at each location in a chevron pattern extending into the ocean. If this is strategy is unable to hold, deploy the array inside the entrance. Tend throughout the tide. Boom Lengths: a. 1000 ft. b. 1100 ft.	Equipment 2100 ft. protected-water boom 10 ea. anchor systems 5 ea. anchor stakes Vessels 1 ea. class 3 1 ea. class 6 Personnel/Shift 5 ea. vessel crew Tending Vessels 1 ea. Class 3 1 ea. class 6 Personnel/Shift 5 ea. vessel crew	Vessel Platform	Via marine waters Chart 16240	Fish- chinook, chum, coho, pink, sockeye salmon, dolly varden, white fish Birds-waterfowl concentration, seabird concentrations, shorebird concentration Habitat- low lying tundra, marsh Human use-subsistence, commercial fishing	Vessel master should have local knowledge. Title 41 permitting required from ADNR. A population of bears may be present in the area. A bear guard is required during shore operations. REPORT any cultural resources found during operations to the FOSC Historic Properties Specialist. Threatened or endangered species/habitat is present or possible in the area. Consult with NOAA and DOI prior to deployment. Site Survey: not surveyed Tested: not yet