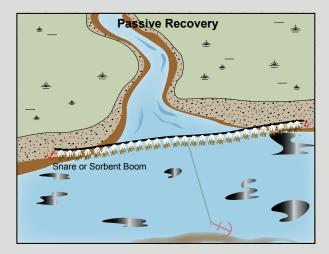
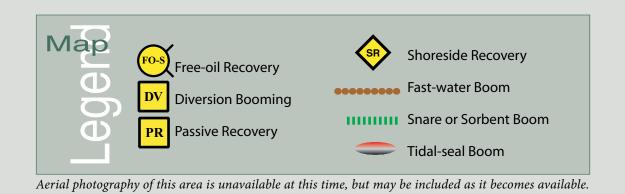


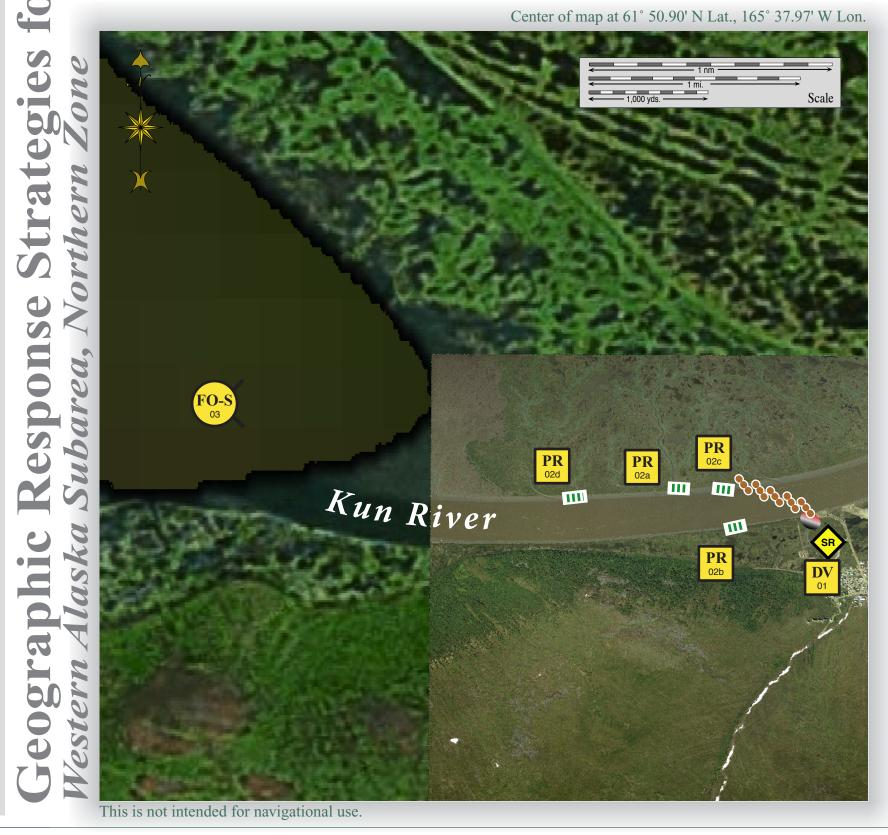
Actual deployment should be adjusted for local conditions.



An example of the *Passive Recovery Tactic*. Actual deployment should be adjusted for local conditions.



Kun River, WAK-N05



June 26, 2012

ID	Location and Description	Response Strategy	Implementation	Response Resources	Staging Area	Site Access	Resources Protected (months)	Special Considerations
N-05-01 DV	Kun River Lat. 61° 50.73'N Lon. 165°35.20'W	Divert and Collect Divert oil to shore side collection location on the shore of the Kun River.	Deploy anchors and boom with skiffs (class 6). Cascade the array in 300 ft sections of fast-water boom at the proper angle to divert incoming oil to the collection site. Complete the arrays with a 60-foot section of tidal seal boom. The tidal slough before the airport may be used as a recovery area. Set up shore-side recovery and tend throughout the tide.	Deployment Equipment 1500 ft. fast-water boom 60 ft. tidal seal boom 7 ea. anchor systems 4 ea. anchor stakes 1 ea. shore-side recovery systems Vessels 2 ea. class 6 Personnel/Shift 4 ea. vessel crew/general techs 2 ea. response techs Tending Vessels 1 ea. class 6 Personnel/Shift 2 ea. vessel crew/general techs 2 ea. skilled tech	Scammon Bay	Via marine waters Chart 16240-1	Fish- intertidal spawning- salmon (June-Sept.), herring, sheefish, white fish Birds-waterfowl and shorebird concentration Marine mammals- seals Habitat- exposed tidal flats, peat shoreline, marsh, Human use-subsistence	Vessel master should have local knowledge. Title 41 permitting required from ADNR. THREATENED OR ENDANGERED SPECIES/ HABITAT POSSIBLE. Discuss with DOI prior to on-site operations. Use appropriate measures as outlined in the STAR manual to protect the shoreline. Surveyed: not yet Tested: not yet
N-05-02 PR	Scammon Bay & Kun River a. Lat. 61° 50.86'N Lon. 165°35.94'W b. Lat. 61° 50.74'N Lon. 165°35.39'W c. Lat. 61° 50.88'N Lon. 165°35.64'W d. Lat. 61° 50.83'N Lon. 165°36.71'W	Passive Recovery Survey and identify the drainages from the tundra prior to deployment. Place passive recovery across the channels of the streams and drainages in the area near Scammon Bay & Kun River.	Place and anchor snare line or sorbent boom across the channels of streams in Scammon Bay & Kun River. Replace as necessary to maximize the recovery. Boom Lengths: a. 100 ft b. 50 ft c. 50 ft d. 50 ft	Deployment Equipment 250 ft. snare line or sorbent boom 1 ea. small anchor systems 7 ea. anchor stakes (Adjust equipment to reflect survey findings) Vessels/Personnel/Shift Same as N-05-01 Tending Vessels/Personnel/Shift Same as N-05-01	Scammon Bay	Via marine waters Chart 16240-1	Same as N-05-01	Vessel master should have local knowledge.
N-05-03	Scammon Bay & Kun River Nearshore waters in the general area of: Lat. 61° 50.90'N Lon. 165°37.97'W	Free-oil Recovery Maximize free-oil recovery in the offshore & nearshore environment of Scammon Bay & Kun River depending on spill location and trajectory.	Deploy free-oil recovery strike teams upwind and up current of the Scammon Bay & Kun River. Use aerial surveillance to locate incoming slicks.	Deploy multiple free-oil recovery strike teams as required to maximize interception of oil before it impacts sensitive areas.	Scammon Bay	Via marine waters Chart 16240-1	Same as N-05-01	Vessel master should have local knowledge. Use extreme caution, shallow waters with shifting channels and bars.