ADEC's Community-Based Air Sensor Network

Quarterly Call March 5, 2024 10:00 AM AKST

Corey James, corey.james@alaska.gov
Lydia Johnson, lydia.johnson@alaska.gov
Kelly Ireland, kelly.ireland@alaska.gov
Isaac Van Flein, isaac.vanflein@alaska.gov

Housekeeping Items

- Mute Please mute yourself for presentations.
- Please use chat during presentation as you have questions/comments.
 - 20-30 minutes of planned discussion time at end
 - Mark your calendar for next call! June 11 2024 at 10 am AK time



Agenda

Welcome!

Sensor network overview and progress

Data findings

Next steps

Questions and discussion





Focus of this call

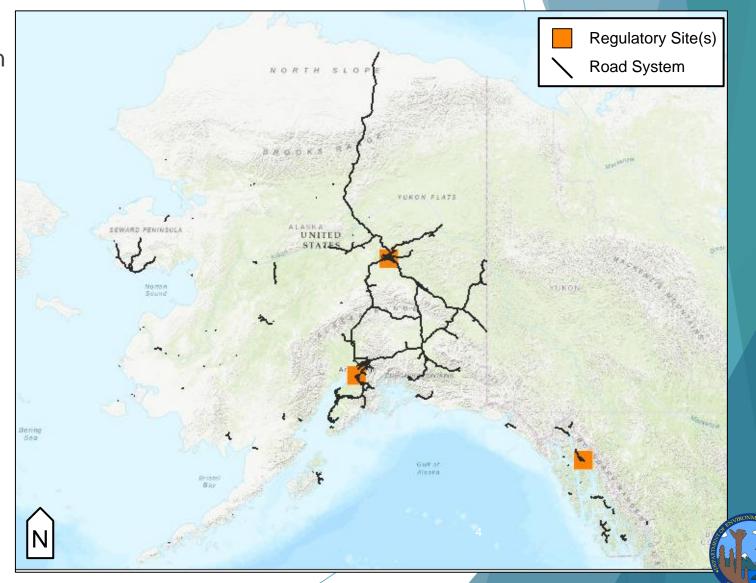
- Quarterly calls
 - ▶ Next is June 11th at 10 am
 - ▶ 3-year project
- ► Share DEC updates
- Get input
- Workgroup style discussion is encouraged!

Share Alaskan-based expertise



DEC's Regulatory Network

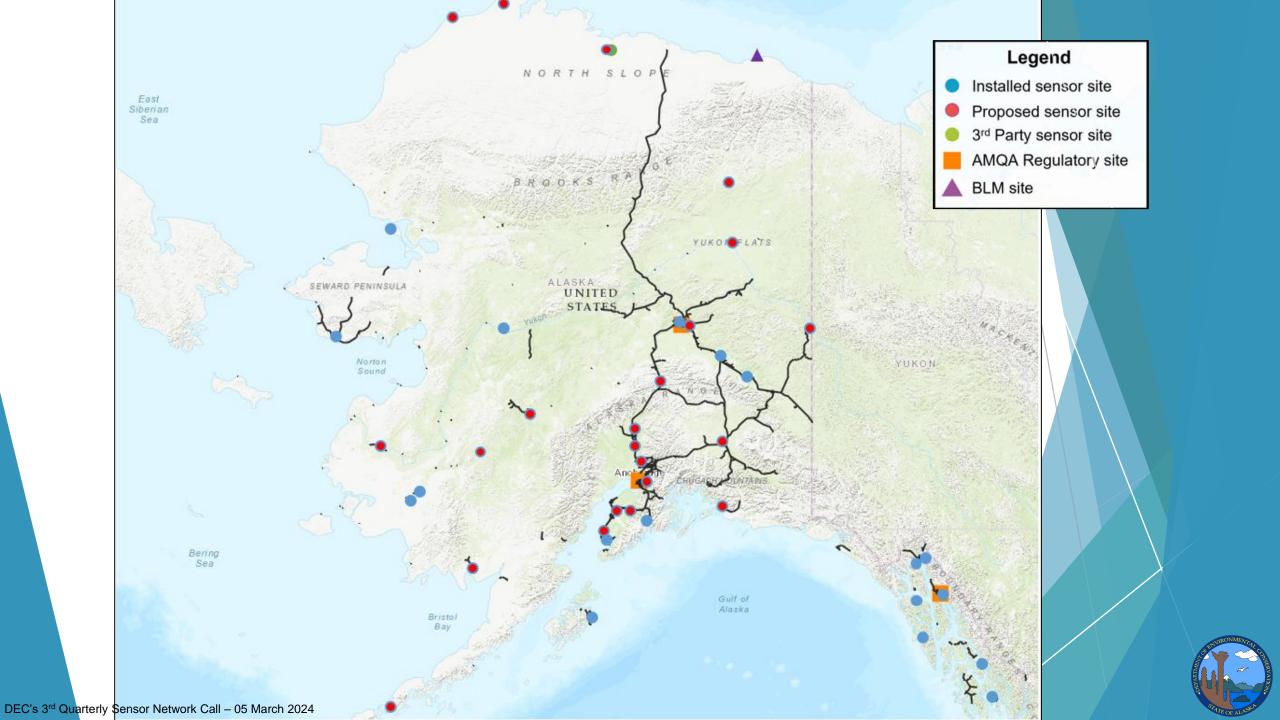
- Regulatory stations in 3 Metropolitan Statistical Areas (MSAs)
 - Anchorage / Mat-Su (4 sites)
 - ► Fairbanks (3 sites)
 - Juneau (1 site)
- Monitor criteria pollutants:
 - Particulate matter (PM_{2.5} and PM₁₀)
 - Gases:
 - Carbon monoxide (CO)
 - ► Nitric oxide (NO)
 - ► Ozone (O₃)
 - ► Sulfur dioxide (SO₂)



We are growing!

- Map as of February 3, 2024
- Continued expansion as we...
 - Deploy more sensors
 - Collaborate with communities doing their own studies and display their data
 - Add PurpleAirs from across the state and collaborate with ANTHC
 - Partnered with the AQEarth project to display Anchorage sensor data










Kotzebue






Napaskiak













DEC's 3rd Quarterly Sensor Network Call – 05 March 2024

Southeast Alaska Campaign January 2024

Deployed **new** sensors in:

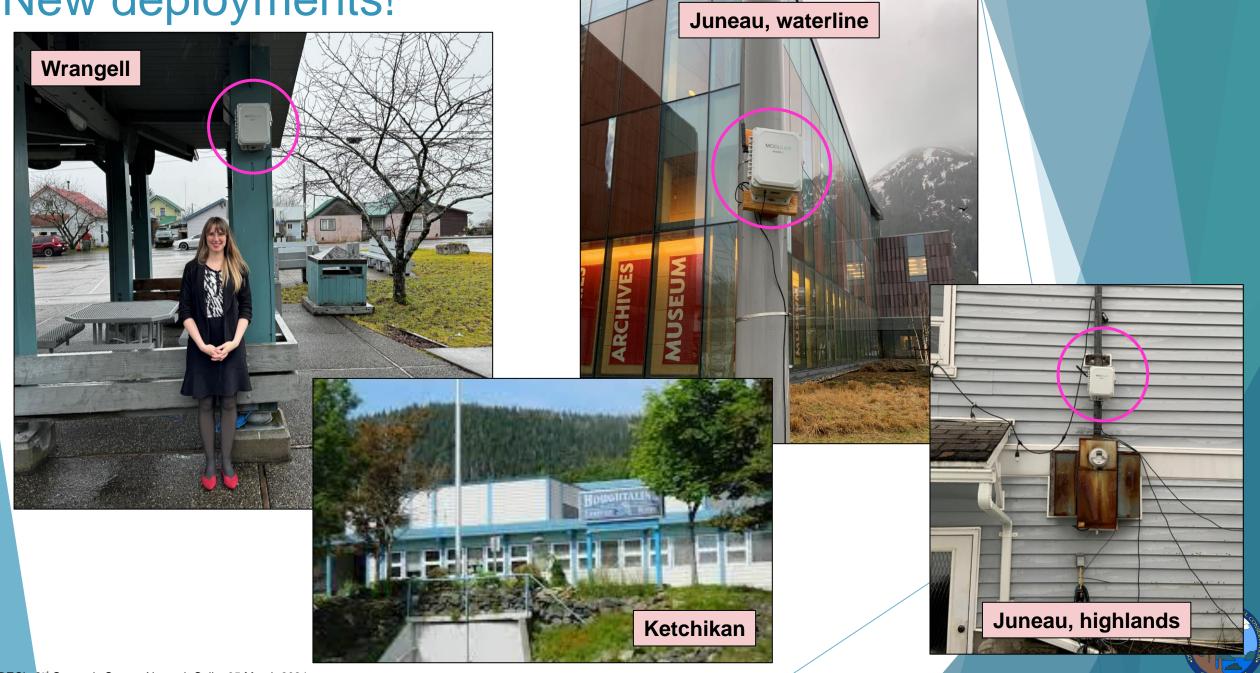
- Haines
- Hoonah
- Wrangell

Replaced sensors in:

- Juneau
- Ketchikan
- Skagway
- Sitka- deploying soon



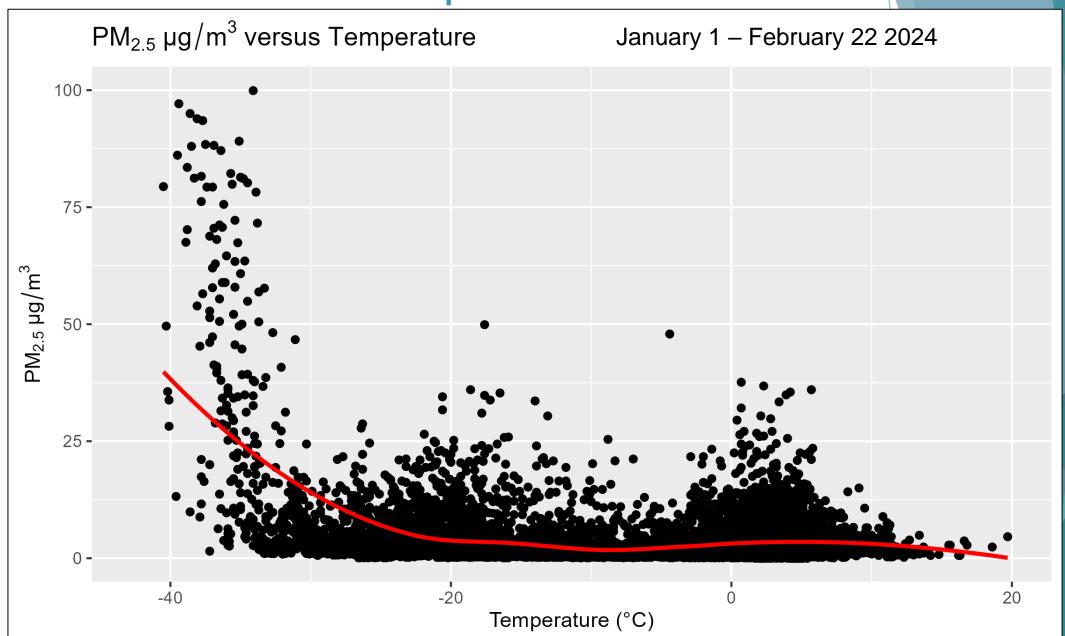
New deployments!





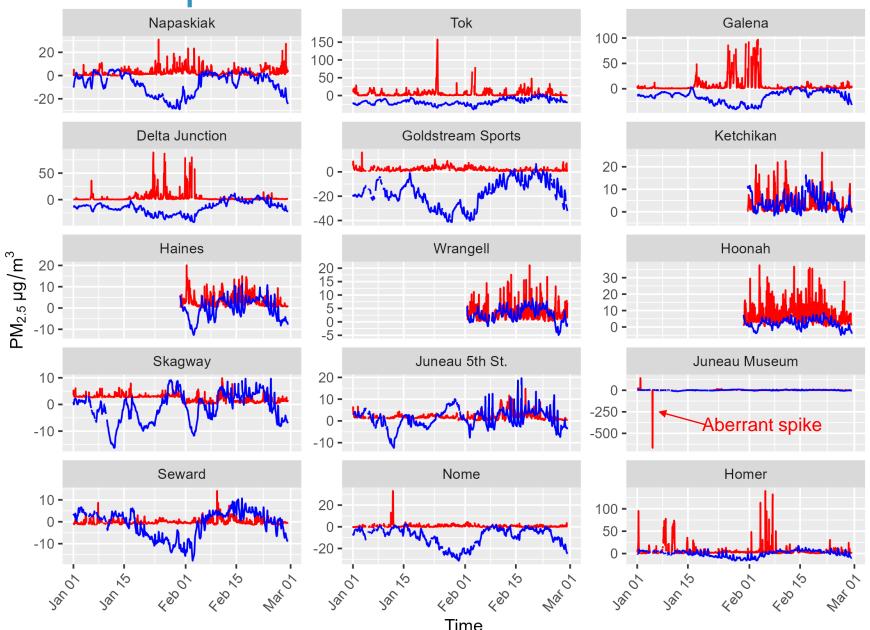


All Sites – PM2.5 vs. Temperature





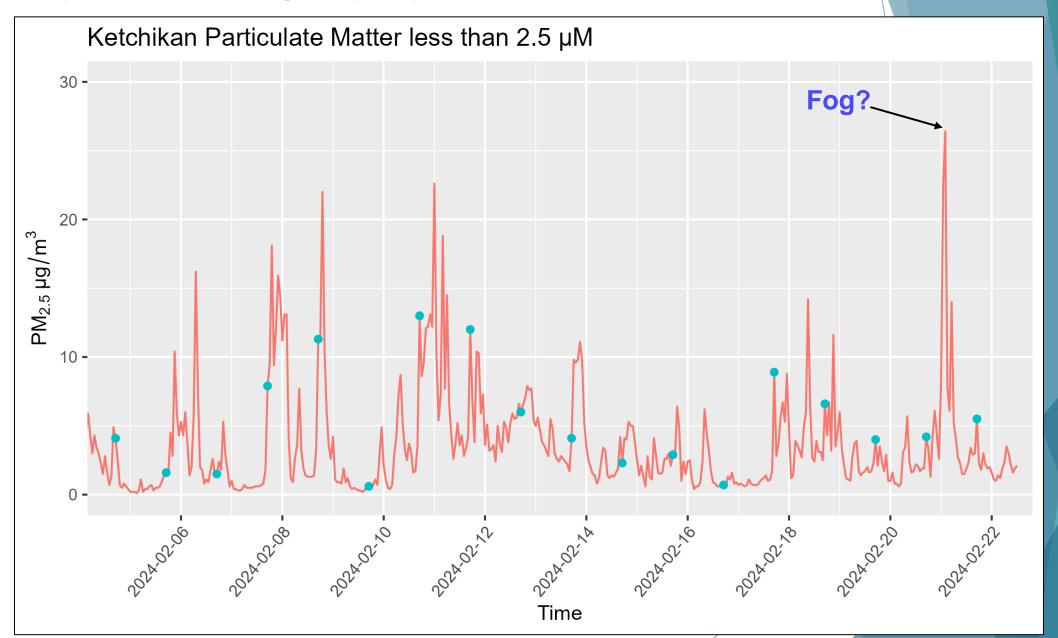
PM2.5 & Temperature



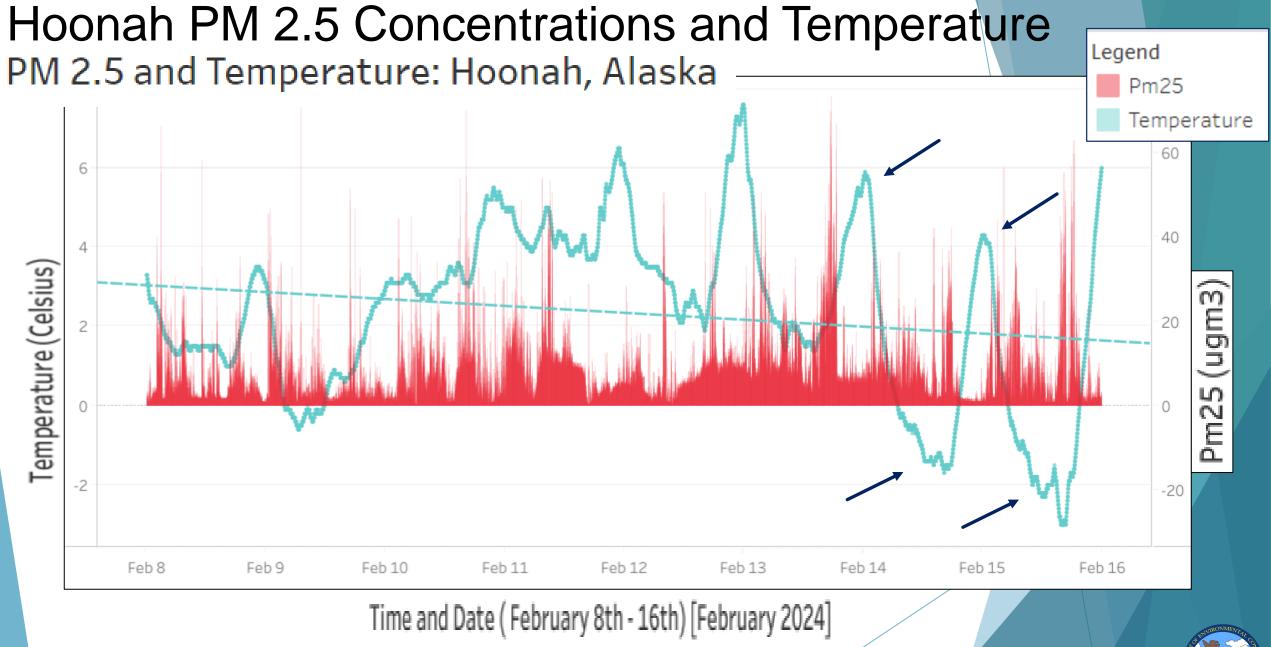




Ketchikan – PM2.5 Pattern

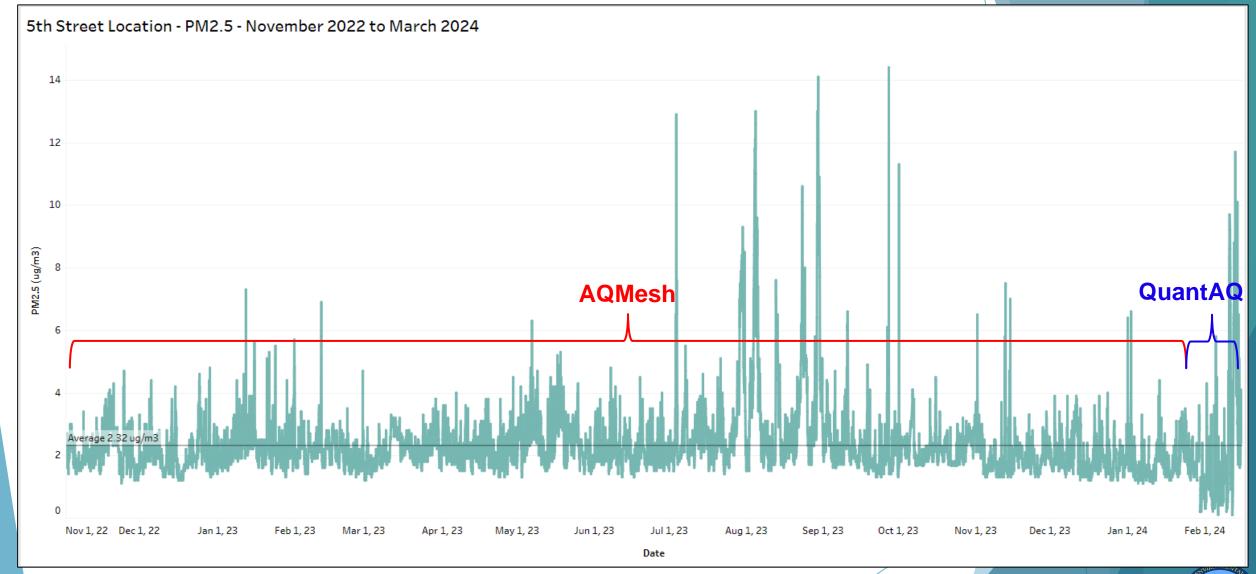




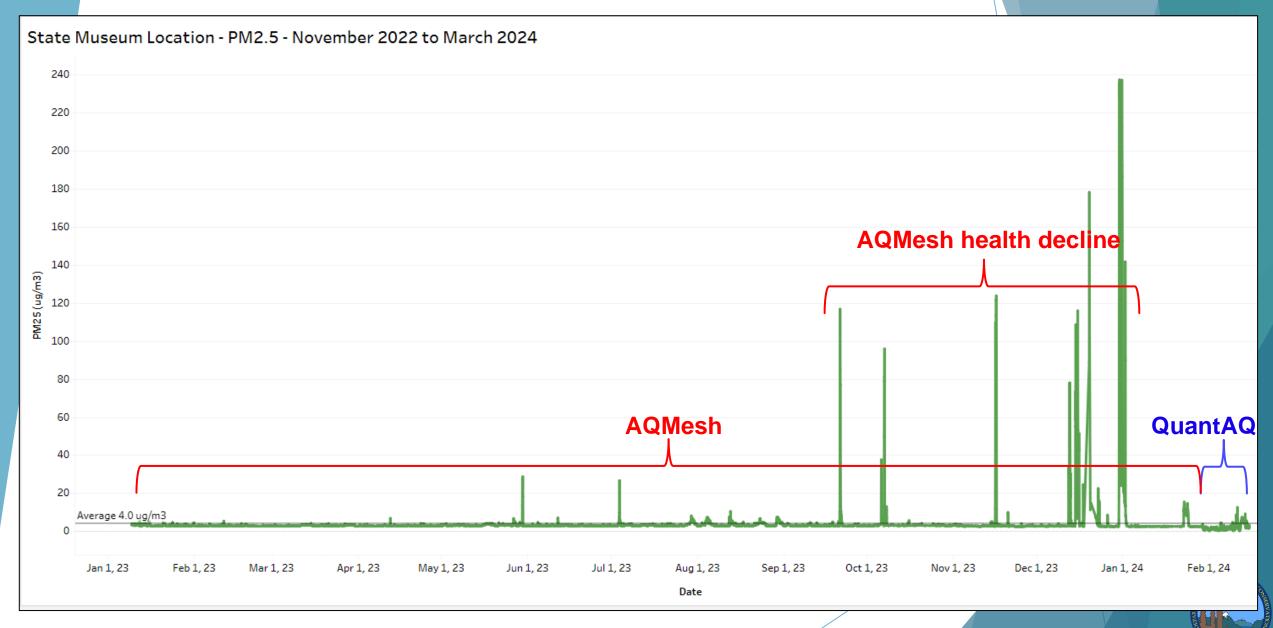




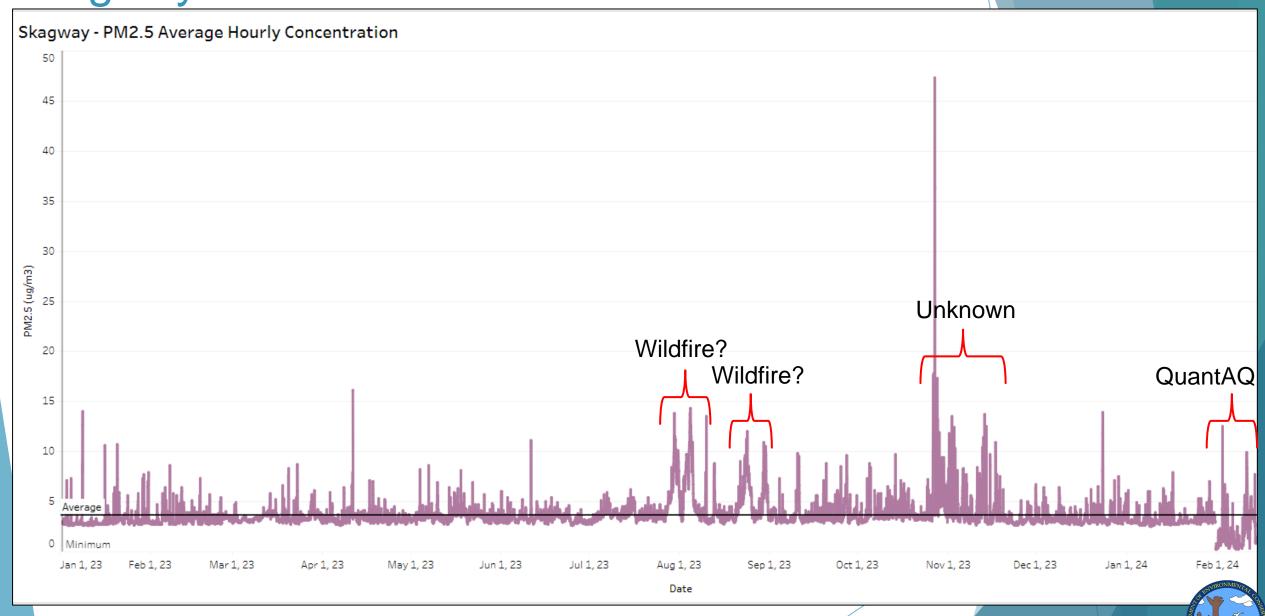
Juneau – 5th Street – PM2.5 Concentration



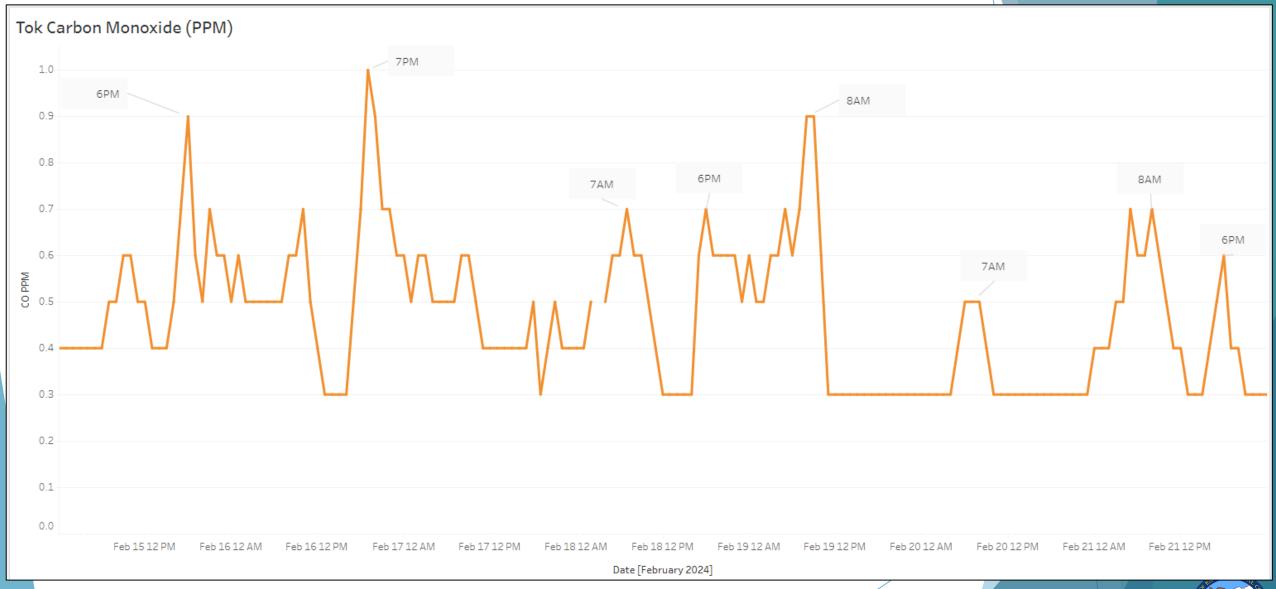
Juneau – Alaska State Museum – PM2.5 Concentration



Skagway – Wildfire Influence



Tok CO Concentrations





Rowing in the same direction

- Looking for Community Champions
 - ► Finding a location and deployment
 - Receive training on sensor
 - Join the network! On the map, network calls, semiannual data reports
 - Data available at request
- ► We want to host your air quality data on our website!
- DEC sensor network collaboration
 - Contact us for direct collaboration
 - ► Future calls and knowledge share
 - Hiring staff to help with tribal/rural air quality!
 - Semiannual data report- what do you want to see?




Thank you to our community partners!




















- Cathedral of the Nativity of the Blessed Virgin Mary
- Tok Community Library



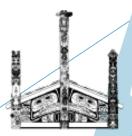






ALASKA STATE LIBRARIES ARCHIVES & MUSEUM







Questions

- Next quarterly call date: <u>June 11th @ 10-11am.</u> Link in chat will take you to registration and will be emailed to our contact list.
- Visit our Air Quality website: https://dec.alaska.gov/air/air-monitoring/responsibilities/database-management/alaska-air-quality-real-time-data/ (or Google 'Alaska air quality' and look for DEC AQI link)
- Contact info is in chat and in QR code

Resources

- Not sure what sensor to buy?
 - ► EPA Air Sensor Toolbox: <u>epa.gov/air-sensor-toolbox</u>
 - South Coast AQMD's AQ-SPEC program and evaluations: <u>aqmd.gov/aq-spec</u>
 - Contact us!
- ANTHC's PurpleAir program contact Andrew Willman
- Register for next call: https://events.gcc.teams.microsoft.com/event/44fb45e0-0be2-47f8-9459-1f4e160d871f@20030bf6-7ad9-42f7-9273-59ea83fcfa38



