# OIL & HAZARDOUS SUBSTANCE RELEASE PREVENTION & RESPONSE FUND

Fiscal Year 2007 - 2008

# **BIENNIAL REPORT**

July 1, 2006 through June 30, 2008



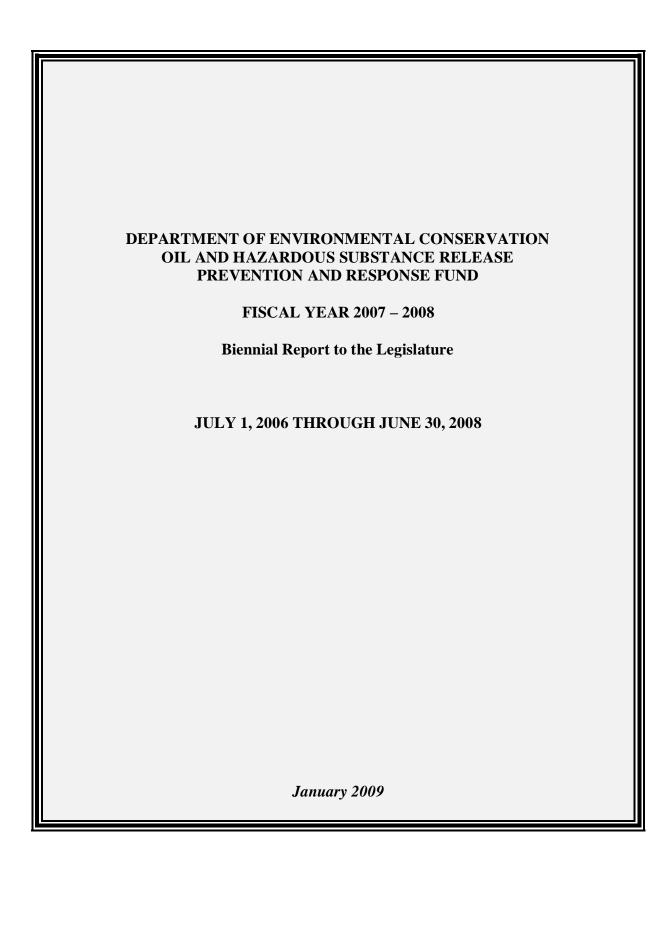
Alaska Department of Environmental Conservation

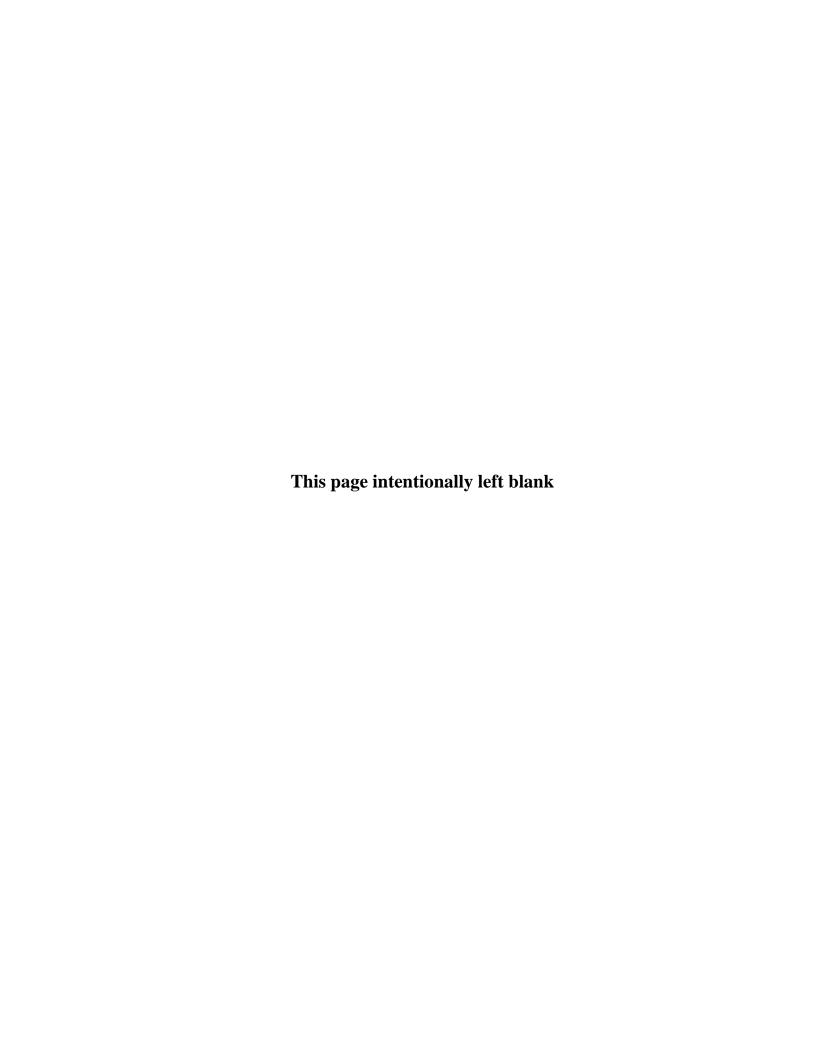
Prepared by the Division of Spill Prevention and Response

Presented to the First Session of the 26<sup>th</sup> Alaska Legislature January 20, 2009

Sarah Palin, Governor O Larr

Larry Hartig, Commissioner






# OIL AND HAZARDOUS SUBSTANCE RELEASE PREVENTION AND RESPONSE FUND BIENNIAL REPORT FISCAL YEAR 2007 & 2008

# **TABLE OF CONTENTS**

		Page
Introduction		1
Oil & Hazardous Substance	ce Release Prevention & Response Fund Diagram	3
Reports:		
Table A: Summary	of Fiscal Year 2007 & 2008 Expenditures and Obligations	4
Table B: Prevention	n Mitigation and Response Mitigation Revenues	6
Table C: Revenue S	Sources	17
Table D: Summary	of Response Contracts & Purchases in Excess of \$10,000.00	18
Table E: Summary	of Fiscal Year 2008 & 2009 Appropriations	20
Table F: Fiscal Yea	nr 2007 & 2008 Projects	22
Table G: Fiscal Yea	ar 2007 & 2008 Personal Services Costs for Projects	36
Tanks Site	entory of Active Contaminated Sites and Leaking Underground Storage es Ordered Alphabetically by Location and Showing Priority cions	55
	ntory of Active Contaminated Sites and Leaking Underground Storage es Ordered Alphabetically by Location	58
•	of Closed Contaminated and Leaking Underground Storage Tanks red Alphabetically by Location	79
Appendix 1: Comm	nunity Spill Response	115
Appendix 2: Project	Summaries	115
Appendix 3: Oil & H	Iazardous Susbstance Rleases Alaska Statutes	201



## Introduction

The Oil and Hazardous Substance Release Prevention and Response Fund (Response Fund) was created by the Legislature in 1986 to provide a readily available funding source to investigate, contain, clean up and take other necessary action to protect public health, welfare and the environment from the release or threatened release of oil or a hazardous substance. Alaska Statute 46.080.030 states: "It is the intent of the legislature and declared to be the public policy of the state that funds for the abatement of a release of oil or a hazardous substance will always be available." (SLA 1986 Sec.1 Ch. 59).

The statutes governing the Response Fund were amended in 1989, 1990, 1991, 1994, 1999, and 2006. These amendments increased the scope that defines how the Response Fund can be used and it also increased the Department of Environmental Conservation's (DEC) reporting requirements. In addition, the 1994 amendment made major changes to the Response Fund structure by dividing the Response Fund into two separate accounts. The first account is the response account and the second account is the prevention account. The changes became effective on July 1, 1994. The diagram on page three illustrates the current structure of the Response Fund.

The 1999 amendment changed the reporting requirement on the status of the fund from an annual report to the Legislature to a biennial report. The 2006 amendment changed the surcharge levied on crude oil produced in the state. The legislation imposed a prevention account surcharge of \$.04 (formerly \$.03) per barrel of oil produced from each lease or property in the state, less any oil the ownership or right to which is exempt from taxation. Sec. 26 of AS 43.55.201 was also amended to change the response account surcharge from \$.02 to \$.01 per barrel of oil produced from each lease or property in the state.

# Response Account

The response account may be used to finance the state's response to an oil or hazardous substance release disaster declared by the governor, or to address a release or threatened release that poses an imminent and substantial threat to the public health or welfare, or to the environment. To access the response account for any incident other than a declared disaster, DEC must notify the governor and the Legislative Budget and Audit Committee within 120 hours of using the money from this account.

The response account is financed by a \$.01 per barrel surcharge and money recovered from responsible parties. The surcharge is suspended when the combined balance of the surcharge account, the response mitigation account and the unreserved and unobligated balance in the response account reach \$50 million. The account

balance reached \$50 million for the first time during the quarter ending December 31, 1994. Therefore, beginning April 1, 1995, the surcharge collection was suspended.

Access to the fund for the response to the North Slope Pipeline spills occurred on November 20, 2006. This action lowered the balance of the account below \$50 million. On April 1, 2007, the Department of Administration imposed the \$.01 cent surcharge to restore the balance to \$50 million. The combined balance of the response account as of June 30, 2008 is \$43.2 million. As a result, the \$.01 cent surcharge has remained on through the fiscal year 2008.

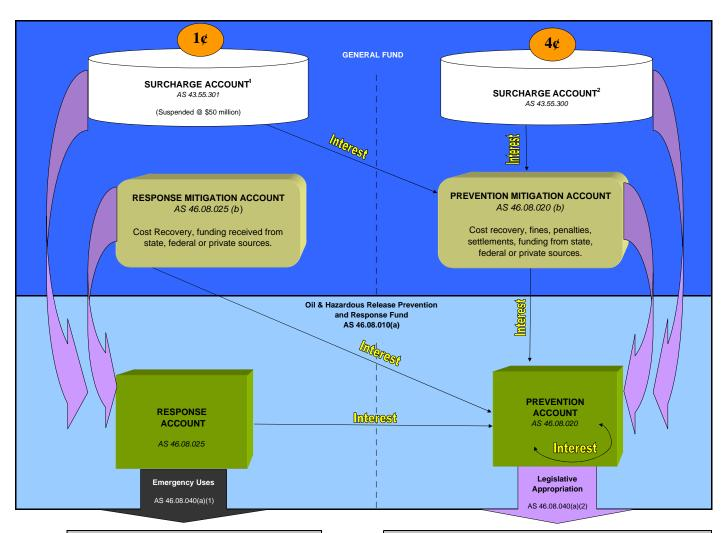
# **Prevention Account**

The prevention account may be used to respond to oil and hazardous substance releases that have not been declared a disaster by the governor. In addition, the prevention account is also used to fund Alaska's oil and hazardous substance release response and prevention programs. The Legislature appropriates money from the prevention account to support DEC for spill prevention and preparedness planning activities (AS 46.08.040(a)(2)).

The prevention account is financed with a \$.04 per barrel surcharge and fines, settlements, penalties and interest.

# Oil & Hazardous Substance Release Prevention and Response Fund (OHSRPRF)





- Investigate, evaluate, contain, cleanup, monitor and assess a release or threatened release of oil or hazardous substance that poses an imminent and substantial threat to public health or welfare or the environment.
- \* Match federal funds for release.
- \* Recover cost to the state, a municipality, a village, or a school district for cleanup.
- Recover state costs.
- $^{\rm 1}$  House Bill 3001C amended AS 43.55.201 Sec. 26 and changed the Surcharge from \$.02 to \$.01 effective 4/1/2006
- <sup>2</sup> House Bill 3001C amended AS 43.55.300 Sec. 28 and changed the Surcharge from \$.03 to \$.04 effective

- Investigate, evaluate, contain, and cleanup a release or threatened release of oil or hazardous substances.
- \* Establish and maintain spill response capability.
- \* Review oil discharge prevention and contingency plans.
- \* Maintain spill response contracts and agreements
- \* Conduct training, response exercises, inspections, and tests.
- \* Verify or establish preparedness of the state.
- \* Verify proof of financial responsibility.
- \* Acquire, repair and improve spill response equipment caches.
- \* Prepare, review and revise regional and state spill plans and local Hazmat plans \* Participate in federal oil discharge cleanup activities.
- \* Assess effects of a release.
- \* Recover state costs
- \* Restore the environment.

Revision Date: 12/4/2006

# Summary of Fiscal Year 2007 & 2008 Expenditures and Obligations

This table summarizes the expenditures and year-end obligations for appropriations funded by the Oil and Hazardous Substance Release Prevention and Response Fund (Response Fund) in Fiscal Year 2007 & 2008.

**Fable A** 

1,329.5 7,064.6 0.0 262.5 0.0 42.4 260.0 109.6 195.3 16.70.0 3,235.7 119.4 532.8 (In Thousands) 3,873.1 17,647.4 Total Fiscal Year 2008 0.0 0.0 21.6 15.5 120.1 266.0 0.0 0.4 Obligated 0.079,1 0.0 6,944.5 260.0 109.6 532.8 195.3 16.7 3,764.7 1,314.0 0.0 17,381.4 42.4 0.0 119.4 262.1 3,214.1 <u>Expen</u>ded 4,026.8 ,559.8 243.6 3,320.0 74.7 116.8 54.6 195.3 14.7 700.0 125.0 ,309.7 6,243.0 296.9 197.6 18,232.4 45.3 295.7 Total Fiscal Year 2007 0.0 2.3 3.2 0.5 5.4 0.0 126.4 292.4 120.8 179.3 720.7 Obligated Prior Year Operating (funds obligated and paid out of prior year appropriation) 43.0 284.0 125.0 241.9 3,193.6 71.4 ,559.8 195.3 14.7 700.0 3,734.4 ,188.8 296.9 9.761 7,511.7 116.3 6,063.7 Expended Note 2 Note 1 Note 1 Note 1 Note 1 Subtotal Fiscal Year 2007 & 2008 Operating Budget: Spill Prevention & Response Industry Preparedness Spill Prevention & Response Industry Preparedness Spill Prevention & Response Fund Administration Subtotal Fiscal Year 2007 & 2008 Capital Budget Spill Prevention & Response Fund Administration Spill Prevention & Emergency Response Program Spill Prevention & Emergency Response Program Spill Prevention & Response Contaminated Sites Spill Prevention & Response Contaminated Sites Northern Regions Highway & Aviation G.O.R. Spill Prevention & Response Director's Office Spill Prevention & Response Director's Office Subtotal Prior Fiscal Year Operating Budget: Appropriation Description Information & Administrative Services ocal Emergency Planning Committee Homeland Security and Emergency Central Highways G.O.R. State Support Services Prevention Account Laboratory Services Operating Budget: Capital Budget None

Table A (continued)

Prior Year Capital Budget

Tion I can capital Dauger						(In Thousands)
	Ħ	Fiscal Year 2007			Fiscal Year 2008	8
Appropriation Description	Expended	Obligated	Total	Expended	Obligated	Total
Chapter 135 SLA 2000						
Statewide Contamination Cleanup	529.2	181.9	711.0	192.0	39.2	231.3
Chapter 61 SLA 2001						
Statewide Contamination Cleanup	731.4	393.0	1,124.4	1,079.6	144.5	1,224.0
Chapter 1 SSSLA 2002						
Statewide Contamination Cleanup	144.4	207.8	352.2	789.1	0.099	1,449.1
Chapter 82 SLA 2003						
Depot and Corps System	80.8	10.1	6.06	22.8	8.4	31.2
Statewide Contamination Cleanup	364.4	86.2	450.7	418.8	1,455.1	1,873.9
Chapter 159 SLA 2004						
Spill VHF Upgrade	61.2	0.0	61.2	11.1	11.3	22.3
Contaminated Sites Cleanup	47.8	17.7	65.5	0.0	2,204.3	2,204.3
Hazardous Materials Response	89.0	20.8	109.8	17.4	83.7	101.1
Chapter 3 FSSLA 2005						
Wasilla Old Knik Landfill	0.0	4.9	4.9	0.0	4.9	4.9
Subtotal Prior Fiscal Year Capital Budget:	\$ 2,048.3	\$ 922.3	\$ 2,970.6	\$ 2,530.7	\$ 4,611.4	\$ 7,142.1
Kesponse Account						
	•	•				
Emergency Response	440.4	8,525.3	8,965.7	1,493.4	7,521.3	9,014.7
Total Fiscal Year 2007 & 2008 Expenditures and Obligations	\$ 20,284.5	\$ 10,180.0	\$ 30,464.5	\$ 21,938.3	\$ 12,398.7	\$ 34,336.9
Note 1: These amounts include reimburseable federal and interagency receipts within the response fund.  Note 2: These amounts include reimbursable federal, Commercial Passenger Vessel Environmental Ô[ { ] [趣) & 枚 3 編 本 3 編 本 4 本 4 本 4 本 4 本 4 本 4 本 4 本 4 本 4 本	federal and interagency receipts within the response fund ederal, Commercial Passenger Vessel Environmental Ô[ {	ipts within the r er Vessel Envir	esponse func onmental Ô[	l. {][ãeo}&^Á67″}å	å/æ}å/\$} å/\$  ∞¦æ*^}	& Á^&A@È
	•		•			i

# Prevention Mitigation and Response Mitigation Revenues Fiscal Year 2007 & 2008 Summary

**Table B** 

This table summarizes by project, deposits made in Fiscal Year 2007 & 2008 to the prevention and response mitigation accounts. All monies collected by the department as cost recovery, fines, penalties or settlement payments related to activity funded by the Oil and Hazardous Substance Release Prevention and Response Fund (Response Fund) are deposited in the mitigation accounts. These amounts do not include settlements that involved a Supplemental Environmental Project undertaken directly by the spiller.

								$(\Gamma$	(In Thousands)
		FISCAL YEAR 2007	200			F	FISCAL YEAR 2008		
PROJECT NAME	RESPONSE MITIGATION	PREVENTION MITIGATION		TOTAL	RESPONSE MITIGATION	Z	PREVENTION MITIGATION		TOTAL
12512 Old Glenn Hwy	-	\$			\$	,	\$ 0.5	\$	0.5
1554 Persinger Evert	•	8	1.	1.1	8		· •	S	•
3035 Huffman Rd	. ←	8	3.9	3.9	8		· •	S	•
578 Canoro Rd	. ←	€			8	,	\$ 1.6	∽	1.6
821 E 1st Ave Municipality of Anchorage	. €	\$	₹.	2.5	8	,	\$ 3.1	S	3.1
9 Village AC Store	· •	\$	6.	1.9	\$		· •	S	1
Adrian Gray	•	\$ 15	5.0	15.0	↔		\$ 33.0	S	33.0
Afognak Coastal Site	· •	8	0.4	0.4	↔		\$ 1.3	S	1.3
Afognak Koncor Logging	<del>S</del>	\$	2.4	2.4	\$	,	· •	S	1
AFSC #3	-	9	8.0	8.0	S	,	· •	<b>∽</b>	1
AK Oil Sales Kenai	•	\$	∞.	1.8	\$	,	\$ 0.5	<b>∽</b>	0.5
AK Pacific University	<del>S</del>	\$	<u>+</u>	1.1	8		\$ 3.5	S	3.5
ARRC Mi 263.4	· •	0	3.	0.5	€		\$ 1.3	S	1.3
ARRC Railroad M Slug	·	€	↔	,	S	,	\$ 0.1	S	0.1
ARRC Statewide	· •	· •	∽	,	↔	_	8.9	S	8.9
ARRC Train Mile 81	· ~	\$	∽	1	↔		\$ 4.2	S	4.2
AK Real Estate Park	· *	\$	ε: \$	1.3	↔	_	7.7	S	7.7
Akiachak Fuel Spill	· *	\$	<u>\$</u>	3.9	↔	_		S	•
Alaska Cleaners	· *	\$	<del>9</del>	1	↔	_	\$ 0.1	S	0.1
Alaska Gold New Gold	· *	\$	<del>9</del>	1	↔	_	\$ 4.2	S	4.2
Alaska Tanker Company, LLC							\$ 16.7		
Alyeska Pipeline Service	- ~	\$	<del>9</del>	1	\$	_	\$ 0.2	∽	0.2
Alyeska Brine Release	· *	\$	9:	2.6	<del>\$</del>	_		S	1
Alyeska Pipeline WID	-	\$ 13	9.	1	\$		\$ 13.0	8	13.0

Table B, (continued)

Fiscal Year 2007 & 2008 Summary

6.0 9.0 1.3 1.7 5.1 (In Thousands) TOTAL ∽ 6.0 4.6 1.0 8.0 9.0 3.2 FISCAL YEAR 2008 2.4 3.2 1.3 1.6 **PREVENTION** MITIGATION ∽ ∽ **↔ ↔** ∽ € **↔** ↔ MITIGATION RESPONSE 101.3 9.0 1.0 TOTAL  $\sim$ ∽ ∽ ∽ ∽ 101.3 20.6 2.5 1.0 6.9 9.0 FISCAL YEAR 2007 38.1 **PREVENTION** MITIGATION MITIGATION RESPONSE PROJECT NAME Amchitka-DOE Cost Recovery Beaver Creek Production Fac. Angoon Elementary School Anchorage School District Arco Beluga Field Pump **AVEC Kasigluk General** AT&T Ketchikan Relay Aurora Energy Oil Spill ASIG FKA Signature 1 AT&T Alascom South AVCP Housing Aniak AT&T Repeater Sites Bank Building Former Barrow Drum Ravine Aniak Middle School Arctic Village School Bentley Trust Lot203 Baranof Elementary Aniak Airport DOT **Bailey Power Plant** Bentley Trust Tax Bentley Trust Tax Arctic Cooperage AT&T Alascom Arctic Texaco Baker Huges Bethel ERA

Table B, (continued)

263.0 25.0 174.8 18.2 Fiscal Year 2007 & 2008 Summary 1.1 (In Thousands) TOTAL ∽ ∽  $\sim$ ∽  $\sim$ ↔ ∽ ∽ 2.9 4.6 9.0 263.0 25.0 174.8 2.4 FISCAL YEAR 2008 18.2 0.4 7.4 0.4 **PREVENTION** MITIGATION ∽ <del>\$</del> \$ ∽ ↔ ∽ ∽ **↔** ↔ ∽ ↔ ∽ ∽ MITIGATION RESPONSE S 6.0 0.5 0.1 0.7 0.1 TOTAL ↔ ↔ 8 ∽ S ↔ ↔  $\sim$ ∽ 11.6 0.5 6.0 FISCAL YEAR 2007 0.1 0.1 0.1 0.1 **PREVENTION** MITIGATION MITIGATION RESPONSE BP-Phillips Charter II.A.7- Corrosion Mon. BP-Phillips Charter II.A.7 Coordination BP-Phillips Charter II.A.5 R&D PROJECT NAME Chevron Intenational Airport Chevron 90430 Event 320 Chevron 1252 Event 456 Chevron 2555 Event 164 Chevron 6097 Event 180 Chevron 9014 Event 321 Chevron ASRC Pipeline Bower Property Barrow Boniface River Terrace BPXA North Slope Site Caribou Corp USD Oil Chevron Dutch Harbor Chevak Co Corp Tank Block 39 City Garage Calder Bay Mining Birch Creek Ranch **BPXA Well Cellar** Big State Logistics Bettles/Evansville Carlile Fuel Spill Chevron 95414 Chevron #5799 Chevron 8111 CD-2 Pad

Table B, (continued)

Prevention Mitigation and Response Mitigation Revenues Fiscal Year 2007 & 2008 Summary 1:1 0.1 1.1 (In Thousands) TOTAL ↔  $\sim$ ∽  $\sim$ 0.5 3.4 9.0 2.6 5.8 FISCAL YEAR 2008 1.5 7.9 3.5 2.5 8.0 1.2 0.1 **PREVENTION** MITIGATION **⇔** ∽ ↔ ∽ **↔ ↔** ∽ € **↔ ↔** MITIGATION RESPONSE S 9.0 3.8 547.0 1.4 3.9 1.9 TOTAL S ↔ ∽  $\sim$ 9.0 3.8 547.0 1.4 6.0 3.9 1.9 FISCAL YEAR 2007 **PREVENTION** MITIGATION MITIGATION RESPONSE Cordova Electric/Eyak Lake Plant PROJECT NAME Danger Bay Logging Camp Derry Maintenance Shop Delta Western Wrangell Chignik Norquest Plant Columbus Distributing Delta Western Yakutat College Road Cleaner City Of Valdez USTs Dowell Schlumberger Coffman Cove Power Craig Bulk Fuel Plant Crowley Hooper Bay Delta Western Dutch Conoco North Slope Drift River Terminal Deering Diesel Spill Circle School Fuel Coldfoot Services Craig Power Plant Chevron Refinery Clitheroe Center **DH Power Plant** Crooked Creek Conam Project Chevron 4115 Cook Sterling

Table B, (continued)

Prevention Mitigation and Response Mitigation Revenues Fiscal Year 2007 & 2008 Summary 42.2 6.5 4,007.3 (In Thousands) 6.1 TOTAL 2.9 5.6 5.5 9.0 6.5 FISCAL YEAR 2008 17.5 2.8 4,000.0 **PREVENTION** MITIGATION 45.2 24.7 MITIGATION RESPONSE 16.3 2.1 TOTAL 2.4 2.0 FISCAL YEAR 2007 **PREVENTION** MITIGATION 109.3 16.3 MITIGATION RESPONSE DS-5 Access Road Vac Truck Rollover PROJECT NAME EAFB General Compliance FIA USPS Air Cargo Hold Fairmont Bay Mariculture GC-2 Pig Launch MEOH Flow Station 2 Tran Oil Former Salvation Army Fort Wainwright Comp DS 16 Fl D Crude/Met E & L Automotive 911 GC-2 Oil Transit Line GC-2 Tank 8511 Spill Eagle River Shopping Fort Seward Fire Hall F/V Exodus Explorer Flow Station 2 Flare Fox Mill Processing Eskimo Creek Seep F/V Nordic Viking Eni Rock Flour #2 Orill Site 13, EOA Gambell Nalemp F/V Tradition DS 6 Well 15 F/V Dolphin Egegik Spill Era Yakutat

Table B, (continued)

Fiscal Year 2007 & 2008 Summary

2.3 6.0 21.3 2.1 0.2 (In Thousands) TOTAL 6.0 21.3 3.8 348.6 FISCAL YEAR 2008 2.8 0.2 **PREVENTION** MITIGATION ∽ **↔ ↔ ↔ ↔** MITIGATION RESPONSE 0.5 1.8 TOTAL 8.9 46.5 FISCAL YEAR 2007 MITIGATION **PREVENTION** MITIGATION RESPONSE PROJECT NAME uneau Airport Fueling Facility Ketchikan General Hospital Kelly-Moore Paint Storage Grant Aviation Emmonak Greens Creek Secondary cicle Seafoods Egegik Haines Light & Power **Horizon Rollover-Bye** liamna Drum-Nalemp ndian Health Gambel Kaktovik Power Plant Kenai Gas Field Area HEA Seldovia Power Herricks Repair Shop Grant Aviation Jet A King Cove Peter Pan Kenai River Terrace Hageland St. Mary's Hobart Bay Logging cicle Seafoods AST Kanakanek Hospital Katmai Lodge Spill Holcomb Property Haliburton, 36th General Electric Haines Sawmill Haliburton

Table B, (continued)

84.9 0.5 309.6 50.0 Fiscal Year 2007 & 2008 Summary 10.1 9.7 52.1 (In Thousands) TOTAL 9.0 2.9 2.8 309.6 0.5 0.4 50.0 FISCAL YEAR 2008 10.1 9.7 3.3 8.0 8.0 52.1 **PREVENTION** MITIGATION 84.9 3.2 MITIGATION RESPONSE (26.1) 200.0 1.5 467.5 0.0 TOTAL 200.0 (26.1)1.5 2.8 2.1 1.4 FISCAL YEAR 2007 **PREVENTION** MITIGATION 467.5 MITIGATION RESPONSE Marathon East Foreland-Flare Pit PROJECT NAME Kuparuk 2U Pad Crude Oil ore Road Park & Storage Jower Kuskokwim School M & M Ent. Wyoming Dr. Just Trust Cost Recovery Kipnuk Bulk Tank Farm Marathon Granite Point azy Mountain Trailer Mapco Express #5018 Mcgrath Public Works Middle Ground Shoals Marathon Beaver Fire Kuparuk 2M Pipeline M & M Ent - Airport Kuparuk 2F Pipeline M/V Selendang Ayu 2 Portage/Seward ab Flying Service Klawock Sawmill M/V Cougar Ace Miller Properties Mapco Refinery M/V New West Mike's Chevron M.Y. Ice Bar Mapco POA

Table B, (continued)

Fiscal Year 2007 & 2008 Summary

0.5 21.0 4.3 0.2 44.1 (In Thousands) TOTAL 2.3 13.6 0.5 9.0 2.5 1.5 16.7 9.0 FISCAL YEAR 2008 8.0 2.2 4.3 2.3 0.2 3.5 44.1 9.9 **PREVENTION** MITIGATION ∽ **⇔ ⇔** ∽ ∽ <del>∨</del> ∽ <del>\$</del> \$ MITIGATION RESPONSE S 9.0 22.2 2.3 7.8 TOTAL S €. ∽ ∽ 2.4 9.0 22.0 2.3 3.0 7.8 4.2 8.2 FISCAL YEAR 2007 6.1 **PREVENTION** MITIGATION S 0.2 MITIGATION RESPONSE S MP177 Parks Hwy Truck Rollover PROJECT NAME N. Muldoon Former Gravel Pit Mountain Village Water Line Mountain Village Well #75 MOA Bus Transit Facility NRDA Issues/Selendang Pink Elephant Car Wash Phillps LNG Plant2002 Portage Creek Council NSB North Slope Site N. Boundry KPL Gas PHS Tanana Hospital National Bank of AK Vulato Block 2 Lot 4 Old Harbor Fuel Co. Phoenix Truck Stop MOA Porcupine Pit MP60 Seward Hwy Prescott Equipment Naha Bay Cannery Polar Tankers, Inc. Palmer Gravel Pit Poker Flats Heat Petroleum Sales Platinum Mine Mork Property ML&P2

Table B, (continued)

Prevention Mitigation

Kevenues	Summary
nganon and Kesponse Minganon Kevenues	Fiscal Year 2007 & 2008 Summary

									$\overline{}$	(In Thousands)
		FISCAL YEAR 2007	<b>EAR 2007</b>				FISC	FISCAL YEAR 2008		
PROJECT NAME	RESPONSE	PREVENTION MITIGATION	VITION	TOTAL		RESPONSE	H N	PREVENTION MITTICATION		TOTAL
Pruhs Indust Lot 1#4		\$	3.1	8	3.1	-	8	1	S	
PS BC POR Mtg	<del>⊗</del>	\$	2.0	8	2.0	· ·	<del>\$</del>		↔	1
Pt Graham Village Co	• <del></del>	S	0.4	↔	0.4	· •	\$	1	<b>∽</b>	
Red Dog Mine Dust	€	<del>∞</del>	53.9	<b>∽</b>	53.9	· •	\$	46.2	↔	46.2
Robe River Wellhouse	€	<del>\$</del>	ı	<del>\$</del>	,	· \$	\$	1.9	<b>∽</b>	1.9
Roosevelt Harbor Spill	€	<b>⇔</b>	1.6	<del>\$</del>	1.6	•	<b>∽</b>	ı	S	1
Sand Lake Cleaners	• <del>&gt;</del>	↔	ı	<del>\$</del>	,	•	<b>∽</b>	2.7	S	2.7
Saupe Enterprises	€	<del>\$</del>	3.9	<del>\$</del>	3.9	. ←	\$	1.8	S	1.8
Sawmill Cove Industry	· ·	8	1.1	<del>\$</del>	1.1	•	<b>∽</b>	ı	S	1
SeaRiver Maritime, Inc	· ·	8	1.1	<del>\$</del>	1.1	•	<b>∽</b>	16.6	S	16.6
Seekins Ford Injection	• <del>&gt;</del>	↔	0.4	<del>\$</del>	0.4	•	<b>∽</b>	0.1	S	0.1
Service Oil & Gas	€	<b>∞</b>	1.9	<del>\$</del>	1.9	•	\$	0.3	↔	0.3
Signature Pipelines	€	<del>\$</del>	4.8	<del>\$</del>	8.4	- \$	\$	0.8	S	0.8
Sitka Former Public	<del>S</del>	8	1	\$	ı	•	\$	1.5	S	1.5
Sitka Municipal Incinerator	€	<del>\$</del>	0.9	<del>\$</del>	6.0	· •	\$	0.5	S	0.5
Sitka Tank Farm	<b>S</b>	\$	1.9	~	1.9	· •	S	ı	S	•
Sitka Trust Land	• <del>S</del>	<del>\$</del>	1.0	~	1.0	ı <del>≶</del>	\$	ı	S	•
Skagway (Nahku) Ore	· •	<del>\$</del>	4.5	~	4.5	ı <del>S</del>	S	1.5	S	1.5
Skagway (NAHKU) Ore Terminal	· S	8	,	\$	ı	ı <del>S</del>	\$	5.7	S	5.7
Soda Bay Log Camp	<i>S</i>	<del>\$</del>	3.4	\$	3.4	· •	S	0.5	↔	0.5
Southpark Mobile Home	<b>S</b>	8	1.3	~	1.3	· •	↔	0.2	S	0.2
St Paul Airport	· <del>S</del>	S	2.1	~	2.1	•	S	1	<b>↔</b>	ı
Swanson Oil Field	- - -	S	1.4	~	1.4	•	S	1.5	S	1.5
Talkeetna 3 Rivers	<del>S</del>	↔	5.0	<del>\$</del>	5.0	•	∽	ı	S	1
Talkeetna Lot 4a/5a	<u>.</u>	S	1	~	,	•	↔	4.9	S	4.9
Tanacross AF DERP NALEMP Drum	ı <del>∽</del>	S	ı	<del>\$</del>	,	· •	∽	3.5	<del>∨</del>	3.5
Tenakee Springs Tank	· S	<del>\$</del>	1	\$	-	· •	S	4.2	S	4.2

Table B, (continued)

Prevention Mitigation and Response Mitigation Revenues
Fiscal Year 2007 & 2008 Summary
(In Thousands)

		FISCAL VEAR 2007	R 2007				<del> </del>	FISCAL VEA	VEAR 2008	II III	(In Inousands)
			1007						2007		
PROJECT NAME	RESPONSE MITIGATION	PREVENTION MITIGATION	NOI NOI	TC	FOTAL	RESPONSE MITIGATION	SE ON	PREVENTION MITIGATION	NO NO	TO	FOTAL
Tenn Miller Industrial		\$	6.0	S	6.0	\$		8		<del>\$</del>	ı
02 Tesoro Old Blk Fairbanks	•	<del>\$</del>	1.9	<b>∽</b>	1.9	<del>∽</del>	ı	<del>\$</del>		<del>∽</del>	ı
Tesoro POA	•	S	ı	<del>∽</del>	ı	<del>\$</del>	ı	<b>~</b>	12.6	<del>\$</del>	12.6
Tesoro PI Spill Anchorage	•	<del>\$</del>	3.5	<b>∽</b>	3.5	<del>\$</del>	,	<del>\$</del>	,	<del>\$</del>	ı
Tex 1006 W Th ID 65	•	<del>\$</del>	0.5	<b>∽</b>	0.5	<del>\$</del>	,	<del>\$</del>	,	<del>\$</del>	ı
Texaco 901 C St Event 98	· •	<del>\$</del>	0.5	<del>∽</del>	0.5	<del>\$</del>	ı	<del>\$</del>		<del>\$</del>	1
Texaco	· •	S	0.0	<del>∽</del>	0.0	<b>↔</b>	ı	<b>~</b>		<del>\$</del>	1
Texaco #16 Event 100	•	S	0.1	<b>∽</b>	0.1	<b>~</b>	ı	<del>\$</del>	,	<del>\$</del>	
Texaco #60 Event 112	· •	S	0.4	<del>\$</del>	0.4	<b>~</b>	ı	<b>~</b>		<del>\$</del>	1
Texaco #91 Event 166	· •	S	0.1	<del>\$</del>	0.1	<b>~</b>	ı	<b>~</b>		<del>\$</del>	1
Texaco Property	· •	S	0.1	S	0.1	<b>~</b>	ı	~		<del>\$</del>	1
Texaco Service Station	· ~	S	0.4	S	0.4	<del>\$</del>	ı	~		<del>\$</del>	ı
Thunder Mtn T/P #36	•	\$	1.4	S	1.4	\$	ı	~	3.0	<del>\$</del>	3.0
Togiak Fisheries	· ~	\$	,	S	ı	<del>\$</del>	ı	~	34.4	<del>\$</del>	34.4
Trans AK RGV-32	\$ 12.6	<del>\$</del>	ı	S	12.6	<del>\$</del>	ı			<del>\$</del>	ı
Tustumena Elementary	•	<del>\$</del>	ı	S	ı	<del>\$</del>	ı	~	0.7	<del>\$</del>	0.7
Unocal Blk Fac. 0745	· ~	S	,	S	ı	<b>~</b>	,	~	7.0	<del>\$</del>	7.0
Unocal Chemical	<b>.</b>	<del>\$</del>	4.9	<b>∽</b>	4.9	<b>~</b>	ı	<del>\$</del>	3.9	<del>∽</del>	3.9
Unocal Petersburg	· <del>S</del>	\$	0.5	S	0.5	<b>↔</b>	ı	\$	2.2	<del>\$</del>	2.2
USCG Kodiak Support	· •	8	9.3	<del>\$</del>	9.3	<del>\$</del>		~	20.0	<del>\$</del>	20.0
USCG Se Lighthouse	· ·	\$	11.5	↔	11.5	<b>~</b>		<del>\$</del>		<del>\$</del>	1
USR's Soil Treatment	· •	↔	2.5	<del>∨</del>	2.5	<del>\$</del>		~		<del>\$</del>	1
Utica Mine	ı <del>≶</del>	↔	ı	<del>\$</del>	į	<del>∽</del>		<del>∽</del>	22.4	<del>\$</del>	22.4
Valdez Tesoro	· •	<del>∽</del>	ı	<del>\$</del>	į	<del>\$</del>	ı	<del>∽</del>	18.4	<del>∽</del>	18.4
Valley Motors Wasilla	· •	<del>\$</del>	ı	<del>\$</del>		<del>\$</del>		~	3.8	<del>\$</del>	3.8
Van Gas-Sub Propane	· •	S	ı	<del>∽</del>	ı	<del>\$</del>		↔	5.2	S	5.2
Veco Drilling Pad	€	\$		S		<b>~</b>	ı	\$	1.9	S	1.9

Table B, (continued)

Prevention Mitigation and Response Mitigation Revenues Fiscal Year 2007 & 2008 Summary (In Thousands)

		FISCAL YEAR 2007	<b>EAR 2007</b>				FISCAL YEAR 2008	<u>«</u>	
PPO IECT NAME	RESPONSE	PREVENTION	NOIL	TOTAL		RESPONSE	PREVENTION		TOTAL
INOJECI MAME	MITIGATION	MITIGATION	ATION	IOIAL		MITIGATION	MITIGATION		IOIAL
Wainwright Tank Farm	\$	\$	1	\$	-	1	\$ 1.1	8	1.1
Waldhiem	· •	<del>\$</del>	12.5	\$ 12	د	1	•	8	
Westmark Hotel	\$	8	-	\$	•	-	\$ 0.9	\$	0.9
Westours Bus Barn	- \$	~	2.1	\$ 2	.1	1	\$ 0.2	<del>\$</del>	0.2
White Pass Yukon Yard	€	\$	1.9	\$	<u>e</u>	1	- - -	↔	ı
Whittier Incinerator	•	S	0.8	0	8.0	1	\$ 0.5	<del>∽</del>	0.5
Wilner's Texaco Bulk	· •	S	2.8	\$	2.8	1	\$ 1.7	<u>~</u>	1.7
WP Skagway Tank Farm	•	\$	,	€	<del>9</del>	1	\$ 0.4	<u>~</u>	0.4
Wrangell Airport	•	S	0.5	0	.s.	1	· •	<del>\$</del>	ı
Wrangell Institute	· •	S		€	<del>9</del>	1	\$ 1,907.0	<del>∽</del>	1,907.0
Z.J. Loussac Public	· •	S		€	<del>9</del>	1	\$ 1.9	<del>∽</del>	1.9
3 & 4 Cent Surcharge Investment Income	-	8	27.4	\$ 27.4	4.	-	\$ 128.9	8	128.9
TOTAL FY 2007 MITIGATION REVENUE	\$ 790.1	1 8	1,526.5	\$ 2,316.6	\$ 9.	195.1	\$ 8,053.8	\$	8,248.9
**Note: M// Course Ace transaction in FV07 was corrected in FV 2008	Sorrected in EV 2008								

\*\*Note: M/V Cougar Ace transaction in FY07 was corrected in FY 2008.

Table C Revenue Sources

This table summarizes the various funding sources appropriated to the Oil & Hazardous Substance Release Prevention and Response Fund (Response Fund). "Program Receipts" are revenues collected from an outside party for specific program expenditures. "Mitigation Revenue" includes interest earned on surcharge deposits, cost reimbursement, fines, penalties or settlement payments from parties financially responsible for incidents or sites for which the state expended money from the Response Fund. "Oil Surcharge Revenue" represents collection in the prior year of the conservation surcharge imposed on oil produced in the state.

(In Thousands)

Fiscal Year	Program Receipts	Mitigation Accounts	3 Cents Oil Surcharge	4 Cents Oil Surcharge Note 1	1 Cent Oil Surcharge Note 2	Other General Fund	Total
FY02	-	\$6,194.7	\$9,295.2	-	-	-	\$ 15,489.9
FY03	-	\$6,490.0	\$9,597.0	-	-	-	\$ 16,087.0
FY04	-	\$3,157.0	\$9,232.9	-	-	-	\$ 12,389.9
FY05	-	\$1,392.8	\$9,052.5	-	-	-	\$ 10,445.3
FY06	-	\$1,688.8	\$8,330.5	-	-	-	\$ 10,019.3
<b>FY07</b>	_	\$3,731.1	\$7,758.7	_	-	\$1,800.0	\$ 13,289.8
FY08	_	\$2,316.7	\$2,880.9	\$6,629.7	\$593.2	\$2,000.0	\$ 14,420.4
FY09	-	\$8,248.9	· -	\$9,476.2	\$2,333.70	-	\$ 20,058.8

**Note 1:** AS 43.55.300 is ammended to change the surcharge levied on every producer of oil from \$.03 to \$.04 per barrel of oil produced from each lease or property in the state, less any oil the ownership or right to which is exempt from taxation. The amendment changing surcharge to \$.04 was effective on April 1, 2006.

Note 2: The amendment changing the surcharge to \$.01 was effective on April 1, 2006.

This table lists contracts the department signed that are assoicated with response activities funded by the Oil and Hazardous Substance Release Prevention and Response Fund (Response Fund) and which exceeded \$10,000.00 in FY07 & FY08 payments.

CONTRACTOR	PROJECT NAME	DESCRIPTION	TOTAL CONTRACT	FY 07 PAYMENTS
Braunstein Guyer Environmental	Fire Lake Flying Club	Assessment and Cleanup	\$51,961.46	\$31,862.58
	Kwigillingok FRM BIA	Site Characterization	\$36,543.07	\$35,452.23
Coffman Engineers Inc.	Flow St 2 Transmission Oil	Corrosion Mitigation Tech. Assistance	\$59,883.42	\$59,883.42
Ecology & Environment Inc.	Flow St 2 Transmission Oil	CMT Facilitation	\$19,955.75	\$19,955.75
	Red Dog Mine Dust	Risk Assessment - Eval Response	\$69,488.45	\$39,659.48
Hoefler Consulting	ADNR Chugiak St Park	Site Assessment	\$14,925.00	\$12,034.22
	ADOT&PF Haines Maintenance	Excavation and Site Characterization	\$33,740.00	\$26,654.14
	ADOT&PF Tanana Airport	Site Assessment	\$21,253.00	\$20,461.99
Oasis Environmental	Gaffney St Area Wide	GW VI Assessment	\$140,518.94	\$133,135.62
	North Delta Tank Farm	Site Characterization	\$67,310.87	\$67,264.17
	Noyes Slough	Site Characterization	\$37,208.00	\$20,257.05
Shannon & Wilson	ADOT & PF McGrath Airport		\$29,441.54	\$18,262.15
	ADOT & PF Homer Facility	GW Monitoring/Site Characterization	\$25,767.53	\$21,704.93
	ADOT & PF Nome Maitenance	Site Investigation	\$28,539.70	\$22,250.91
	ADOT & PF Northway Lake	Site Investigation	\$51,045.67	\$39,507.36
	ADOT & PF Peger Road Maintenanc	GW Assessment & Well Sampling	\$131,652.30	\$115,310.62
	ADOT & PF Trims Maintenance Sta.	Site Investigation	\$31,462.26	\$26,368.11
	ADOT & PF Willow Maintenance	Environmental Site Assessment	\$54,113.65	\$43,000.48
	Aniak Middle School	Site Characterization	\$247,953.81	\$197,992.80
	Eskimo Creek Seep	Prod Rec System Operation	\$21,583.19	\$14,753.38
	Old Palmer Lab	Phase II Closure	\$146,010.36	\$131,730.10
	Six Mile Richardson Highway	Monitoring/Sampling/System Maint	\$46,066.69	\$14,531.34
	Six Mile Richardson Highway	GW Monitoring Sampling/Treatment	\$37,621.75	\$29,569.45
	Zipmart Stores	Vapor Extraction System	\$76,946.54	\$15,889.25
	Zipmart Stores	GW Monitoring & Well Maintenance	\$46,054.77	\$29,285.67
SLR International	Dillingham ADOT & PF Maint. Fac.	Characterization & Remediation	\$81,595.56	\$59,920.10
	Badger Road Area Wide	Site Characterization	\$50,530.00	\$40,227.39
	Wrangell Institute	Site Characterization	\$50,346.00	\$21,468.19

CONTRACTOR	PROJECT NAME	DESCRIPTION	TOTAL	FY 08
			CONTRACT	<b>PAYMENTS</b>
Braunstein Guyer Environmental		Site Assessment & Characterization		\$ 14,111.13
	Fire Lake Flying Club	Groundwater Monitoring	\$ 138,525.22	
	Kotlik Former AST Farm	Site Assessment & Characterization	\$ 16,730.30	
	Kwigillingok FRM BIA	Site Characterization	\$ 15,456.00	
Hart Crowser	Cannery Creek Hatchery	Site Investigation	\$36,104.14	
Hoefler Consulting	ADOT&PF Tanana Airport	Remediation and Disposal	\$50,045.00	
	ADOT&PF Griffin Building	Site Characterization	\$21,025.36	\$ 21,025.36
	ADOT&PF Haines Maintenance	Groundwater Assessment	\$19,309.00	
Oasis Environmental	ADOT&PF Bernice LK M	Site Characterization/UST Removal	\$ 27,719.42	\$ 27,719.42
	North Delta Tank Farm	Excavation & Sampling	\$ 69,976.38	\$ 69,976.38
	Gaffney St Area Wide	Source Characterization	\$ 288,217.55	\$ 259,162.65
	Huslia Huntington SC	Air Intrusion Assessment	\$ 25,984.89	\$ 24,162.32
	Mountain Village Old Village	Site Assessment	\$ 24,978.09	\$ 24,978.09
	Noyes Slough	Site Characterization	\$ 28,376.93	\$ 20,257.05
	Old Golovin Dump Site	Environmental Audits	\$ 24,910.61	\$ 24,910.61
	Port Heiden ASR Farm	Site Characterization Phase I	\$ 42,027.90	\$ 42,027.90
	Red Dog Mine Dust	Draft & Final Risk Assessment Reports	\$ 26,391.97	\$ 20,943.60
	Weeks Field Area Wide	Site Characterization	\$ 24,542.24	\$ 19,313.30
	Weeks Field Area Wide	Site Characterization	\$ 85,557.50	
Shannon & Wilson	ADNR Asphalt DS	Site Characterization/Removal	\$ 24,175.33	
	ADOT & PF McGrath Airport	VES Decommission	\$ 18,262.15	
	ADOT & PF DPS Ketchikan	Site Assessment	\$ 15,218.36	
	ADOT & PF Kotzebue AP	Site Characterization	\$ 16,739.18	
	ADOT & PF Northway Lake	UST Removal	\$ 95,052.64	
	ADOT & PF Peger Road Maintenanc		\$ 135,837.78	\$ 135,837.78
	ADOT & PF Unalaska Airport	Site Characterization	\$ 14,391.70	
	Aniak Airport DOT Site	PCB Cleanup & TCE Characterization	\$2,393,803.90	\$ 560,158.52
	Mark Air King Salmon	GW & Free Product Monitoring	\$ 87,957.45	\$ 61,233.37
	6 Mile Groundwater	GW Assessment & System Maint.	\$ 48,190.79	
	RF Project Support	Technical Assistance	\$ 31,133.15	\$ 31,133.15
	Wrangell Institute	Site Cleanup		\$ 503,083.26
	Zipmart Site Work	GW Monitoring & Well Maintenance	\$ 42,761.57	
	Zipmart Store	GW Monitoring/SVES Ops & Maint.	\$ 93,668.27	\$ 82,111.99
SLR International	ADOT & PF Regional- Com Juneau	GW & Vapor Assessment	\$ 29,004.40	
SER International	ADOT & PF Regional Facility Juneau		\$ 44,053.00	
	ADOT & PF Sitka	Site Assessment/UST Closure Planning	\$ 34,769.00	\$ 28,442.02
	Kobuk Former AST Farm	Phase I Environmental Site Assessment		\$ 31,111.72
	Stevens Village School	Site Characterization	\$ 20,266.08	\$ 20,266.08
	Wrangell Institute	Site Characterization	\$ 50,342.29	
Weston Solutions	ADOT & PF Kodiak Airport	Site Characterization	\$ 42,109.22	\$ 42,109.22
UXO Pro Inc.	ADAK NAS BRAC	Tech Assistance/Doc. Review/QA/QC	\$ 64,868.00	\$ 64,868.00
		Tech Assistance/Doc. Review/QA/QC		

# **Summary of Fiscal Year 2008 & 2009 Appropriations**

# Table E

Summary of operating, capital, and other appropriations made from the Oil & Hazardous Substance Release Prevention and Response Fund (Prevention Account) and funding appropriated to the Prevention Account from the conservation surcharge, prevention mitigation account and other general fund.

(In Thousands)

	Description	•	thousands)
	Description	A	umor izeu
Fiscal Vaar 08	Appropriations from the Prevention Account		
riscai Teai vo	Appropriations from the Frevention Account		
Operating I	Budget Appropriations		
Operating 1	budget Appropriations		
	Spill Prevention & Response Director's Office	\$	249.3
	Industry Preparedness	\$	3,097.1
	Prevention & Emergency Response	\$	3,778.9
	Response Fund Administration	\$	1,394.3
	Department of Administration/Telecommunications 215.1	Ψ	1,571.5
	Department of Law 450.0		
	Department of Natural Resources 65.0		
	Department of Fish and Game 48.0		
	Department of Public Safety 49.0		
	Response Fund Admin Support 567.2		
	Contaminated Sites	\$	3,205.8
	Information and Administrative Services	\$	1,609.9
	State Supported Services	\$	195.3
	Laboratory Services	\$	16.7
	Subtotal Fiscal Year 2008 Operating Budget	\$	13,547.3
	· · · · ·		Í
Capital Bud	lget Appropriations		
	Subtotal Fiscal Year 2008 Capital Budget	\$	-
	Total Appropriated from the Fund	\$	13,547.3
Fiscal Year 200	98 Appropriations to the Prevention Account		
	FY 07 Three (.03) Cents Conservation Surcharge ended 3/31/2006	\$	2,880.9
	FY 07 Four (.04) Cents Conservation Surcharge AS 43.55.300 effective 4/1/2006	\$	6,629.7
	FY 07 Prevention Mitigation Account	\$	1,526.5
	General Fund	\$	2,000.0
Total Fiscal	Year 2008 Appropriations to the Fund (Prevention Account)	\$	13,037.1

(In Thousands)

Decorintian				
Description		At	ıthorized	
Fiscal Year 09 Appropriations from the Prevention Account				
Operating Budget Appropriations				
		Ф	264.6	
Spill Prevention & Response Director's Office		\$	264.6	
Industry Preparedness		\$	2,914.5	
Prevention & Emergency Response		\$	3,994.1	
Response Fund Administration		\$	1,423.7	
Department of Administration/Telecommunications	215.1			
Department of Law	450.0			
Department of Natural Resources	65.0			
Department of Fish and Game	48.0			
Department of Public Safety	49.0			
Response Fund Admin Support	596.6			
Contaminated Sites		\$	2,792.9	
Information and Administrative Services		\$	1,717.3	
State Supported Services		\$	195.3	
Laboratory Services		\$	0.6	
Subtotal Fiscal Year 2009 Operating Budget		\$	13,303.0	
Capital Budget Appropriations				
Subtotal Fiscal Year 2009 Capital Budget		\$	_	
Total Appropriated from the Fund		\$	13,303.0	
Fiscal Year 2009 Appropriations to the Prevention Account				
FY 08 Four (.04) Cents Conservation Surcharge		\$	9,476.2	
FY 08 Prevention Mitigation Account		\$	8,053.8	
Total Fiscal Year 2009 Appropriations to the Fund (Prevention Account)		\$	17,530.0	

# Table F

**Summary of** all projects for which expenditures were made from the Oil and Hazardous Substance Release Prevention and Response Fund (Response Fund) in FY 2007 and 2008. The number used in this list is for database information inquiries

NUMBER	PROJECT NAME	NUMBER	PROJECT NAME
16900	12512 Old Glenn Hwy	42218	ADOT&PF Livengood
42060	1416 Zenter, Kodiak	49789	ADOT&PF Maintenance Yard
41636	1554 Persinger Evert	16846	ADOT&PF Ninilchik
42246	17446 Wolf Creek Dr	42040	ADOT&PF Nome Maint. Sta.
41496	229 3rd Street	42035	ADOT&PF Northway Lakeview
16501	239 Ina Street, Heatint Oil Tank	42230	ADOT&PF Regional Complex Juneau
49065	3035 Huffman Rd	42118	ADOT&PF Sheldon Pt Airport
16215	6 -Mile Groundwater Monitoring	49507	ADOT&PF Silvertip
48933	6 Mile Truck Stop	41584	ADOT&PF Sitka Airport
16989	6th & Cordova Office	49964	ADOT&PF Sitka Airport
49059	72nd Lake Otis	16822	ADOT&PF Slana Maint. Sta.
49005	821 E 1st Ave MOA	49667	ADOT&PF Soldotna Maint. Sta.
49366	84th & Spruce	42314	ADOT&PF Tanana Mountain Shop
	9 Village AC Store	42101	ADOT&PF Tok
41642	904 Les Rogers	42095	ADOT&PF Trims Maint. Sta.
42104	Abondoned Drum Sterling	42292	ADOT&PF Willow Maint. Sta
41379	AC Store Emmonak	49952	Adrian Gray
16936	AC Stores: Bethel	41192	Afognak Coastal Site
16937	AC Stores: Ft Yukon	42022	Afognak Koncor Logging Camp
42336	Acres Kwik Trip	42222	AHFC - Harper
41115	ADF&G King Salmon	42259	AHFC Property Eyak Manor
42020	ADNR Arctic Wildernerness Lodge	41497	AHFC Spruce Park #5
42317	ADNR Chugach State Park	42258	AIA Fire Training Pit
41612	ADNR Fairbanks Div Of Forestry	42062	AIA Landspreading Area
41453	ADNR Hollowell Road	41557	AIA Long Term Parking
48872	ADOT CS Sites Northern Region	41348	AIA North Airpark Block 20 Lot 4
42096	ADOT&PF 7 Mile Maint. Sta.	41361	Air North (Ben Lomond)
41034	ADOT&PF Aniak Airport	42294	AK Comm Prop - Kotlik
42055	ADOT&PF Bethel Maint. Sta.	49979	AK Dept. of Public Safety
42264	ADOT&PF Bettles Block 1, Lot 4	41166	AK Oil Sales Kenai
41037	ADOT&PF Cold Bay Air	41458	AK Pacific University
48333	ADOT&PF Delta Junction	41449	AK Real Estate Park
42098	ADOT&PF Delta Maint. Sta.	42004	Akiachak Fuel Spill
42051	ADOT&PF Dillingham	49681	Alaska Cleaners
42069	ADOT&PF Eagle Maint. Sta.	42239	Alaska Cleaners Fairbanks
41485	ADOT&PF Equipment Yard	42137	Alaska Explosives
48904	ADOT&PF Fairbanks Int'l Airport	48688	Alaska Garden and Pet Supplies
42052	ADOT&PF Girdwood	42139	Alaska Gold New Gold
42284	ADOT&PF Haines Maint. Sta.	42200	Alaska Truck & Gear
48685	ADOT&PF Homer Airport	16955	Aleknigik Traditional Bldg.
42053	ADOT&PF Homer Facility	16377	Alyeska Pipeline Service
42068	ADOT&PF Jim River Maint. Sta.	48183	Alyeska Pipeline WID
41464	ADOT&PF King Salmon	41563	Anatuvuk Pass Pumphouse
16975	ADOT&PF Kodiak Airport	48039	Anchorage School District

NUMBER	PROJECT NAME	NUMBER	PROJECT NAME
49982	Anderson Apartments	42304	Big State Logistics
42161	Andrew Berg Home	42128	Biotech Services
41475	Angoon Elementary School	42071	Birch Creek Ranch
48129	Aniak Airport DOT Sites	49139	BLM Red Top Mercury
49208	Aniak City Shop Bldg.	42120	Bloom Enterprises
41131	Aniak Middle School	41463	Boniface Riviera Terrace
48383	APC Mill Sitka	41455	Bower Property Barrow
48761	Appleton Cove Logging	48635	BP-Phillips Charter
49755	Arco Beluga Field Pump	41172	BP-Phillips Charter II.A.7
41381	Arctic Village School	48945	BP-Phillips Charter II.A.7
48827	Arctic Village Tank	48147	BP-Phillips Charter II.A.1.
49709	Arness Septage Disposal	41634	BPXA Well Cellar/Casing
41988	ARRC Fairbanks Yard	42311	
42242	ARRC Statewide	48972	Briggs Property Camco Deadhorse
42242	ARRC Train Mile 81	41365	Camp Lonely Landfill
16976		16385	
41500	ASIG Fka Signature #1 AT&T Alascom (AT&T)	49645	Cape Yakataga Septic
	AT&T Alascom (AT&T) AT&T Alascom (Pacificorps)		Caribou Corporation Central AK Gold Co.
41501	AT&T Alascom (Pacificorps) AT&T Alascom Fairbanks Warehouse	42155	
42023		48159	Central AK Utilities
42201	AT&T Alascom Pedro Dome	41445	Chalkyisik School
41451	AT&T Alascom Tok	42299	Charter APPT Agency
41109	AT&T Ketchikan Relay	42306	Cheenik Creek Landfill
41005	AT&T Repeater Sites	41045	Chevak Co Corp Tank
16189	Atqasuk Tank Farm	42204	Chevron ASRC Pipeline
41637	Aurora Energy	48019	Chevron Dutch Harbor
41991	Aurora Power-Shirleyville Beach	42305	Chevron Kotzebue Bulk Plant
49936	Auto Racing Facility	16972	Chevron POA
42251	AVEC Kasigluk Generator	49442	Chevron Refinery
42168	Badger Mobile Home Park	49833	Chignik Bay School
41362	Badger Rd Area-Wide	42066	Chignik Norquest Plant
16344	Bailey Power Plant	16715	Cinnabar Creek
16164	Baker Huges	41614	Circle School
42318	Baker Oil Tools	42268	City Of Ruby Teen Center
42256	Bank Building	41125	Ciyt Of Kotzebue
41569	Barrow Drum Ravine	16511	Clitheroe Center, Anchorage
16110	Barrow Mark Air	49329	Coastal Drilling
42146	Barter Island Bar-M	42003	Coffey Subdivision Lot 1
49723	Bear Creek Apartment	48805	Coffman Cove Power
49311	Beaver Creek Product	49039	Coldfoot Services
48347	Bentley Mall Complex	49107	Columbus Distributing
49812	Bentley Mall East Satellite	48161	Conam Project
42013	Bentley Trust Lot 203	41467	Conoco North Slope
48932	Bentley Trust Tax	16899	Cook Inlet Pipeline
16973	Bethel Era	49515	Cooks Sterling
42001	Bethel Utilities	49838	Cordova Electric/Eyak Lake Plant
49169	Bettles/Evansville	49893	Craig Power Plant
16190	Big Hurrah	42160	Crooked Creek Tank Farm
42065	Big State Logistics	42250	Crowley Hooper Bay

16390         Cube Cove Logging Camp         49699         F/V Exc           48833         Curyung Native Village         42334         F/V Tra           41292         Danger Bay Logging Camp         42046         F/V Wi           42132         Deadhorse Lease Tract         42141         FAA An           42009         Deadhorse Lease Tract 34&39         42089         FAA Bo           49970         Delta Western Dutch         49772         FAA Bo           48018         Delta/Dutch Harbor         49758         FAA Bo           16990         Delta Western Naknek         41367         FAA Co           48912         Delta Western Yakutat         42206         FAA Co           48812         Derry Maintenance Shop         41368         FAA Do	Mobile Pt Storkerson #1 odus Explorer adition ld Horses niak Facility ethel Airport ettles Airport iorka Island ape Yakataga ordova Airport
16390         Cube Cove Logging Camp         49699         F/V Exc           48833         Curyung Native Village         42334         F/V Tra           41292         Danger Bay Logging Camp         42046         F/V Wi           42132         Deadhorse Lease Tract         42141         FAA An           42009         Deadhorse Lease Tract 34&39         42089         FAA Bo           49970         Delta Western Dutch         49772         FAA Bo           48018         Delta/Dutch Harbor         49758         FAA Bo           16990         Delta Western Naknek         41367         FAA Co           48812         Derry Maintenance Shop         41368         FAA Do	odus Explorer adition  Id Horses niak Facility ethel Airport ettles Airport iorka Island ape Yakataga
48833         Curyung Native Village         42334         F/V Tra           41292         Danger Bay Logging Camp         42046         F/V Wi           42132         Deadhorse Lease Tract         42141         FAA Ar           42009         Deadhorse Lease Tract 34&39         42089         FAA Be           49970         Delta Western Dutch         49772         FAA Be           48018         Delta/Dutch Harbor         49758         FAA Bi           16990         Delta Western Naknek         41367         FAA Ca           48912         Delta Western Yakutat         42206         FAA Ca           48812         Derry Maintenance Shop         41368         FAA De	ndition  ld Horses  niak Facility  ethel Airport  ettles Airport  iorka Island  ape Yakataga
41292       Danger Bay Logging Camp       42046       F/V Wi         42132       Deadhorse Lease Tract       42141       FAA An         42009       Deadhorse Lease Tract 34&39       42089       FAA Be         49970       Delta Western Dutch       49772       FAA Be         48018       Delta/Dutch Harbor       49758       FAA Bi         16990       Delta Western Naknek       41367       FAA Ca         48912       Delta Western Yakutat       42206       FAA Ca         48812       Derry Maintenance Shop       41368       FAA De	ld Horses niak Facility ethel Airport ettles Airport iorka Island ape Yakataga
42132       Deadhorse Lease Tract       42141       FAA And And FAA Book FAA Cook FAA Coo	niak Facility ethel Airport ettles Airport iorka Island ape Yakataga
42009       Deadhorse Lease Tract 34&39       42089       FAA Be         49970       Delta Western Dutch       49772       FAA Be         48018       Delta/Dutch Harbor       49758       FAA Bi         16990       Delta Western Naknek       41367       FAA Ca         48912       Delta Western Yakutat       42206       FAA Ca         48812       Derry Maintenance Shop       41368       FAA De	ethel Airport ettles Airport iorka Island ape Yakataga
49970         Delta Western Dutch         49772         FAA Be           48018         Delta/Dutch Harbor         49758         FAA Bi           16990         Delta Western Naknek         41367         FAA Ca           48912         Delta Western Yakutat         42206         FAA Ca           48812         Derry Maintenance Shop         41368         FAA De	ettles Airport iorka Island ape Yakataga
48018         Delta/Dutch Harbor         49758         FAA Bi           16990         Delta Western Naknek         41367         FAA Ca           48912         Delta Western Yakutat         42206         FAA Ca           48812         Derry Maintenance Shop         41368         FAA Do	iorka Island ape Yakataga
16990Delta Western Naknek41367FAA Ca48912Delta Western Yakutat42206FAA Ca48812Derry Maintenance Shop41368FAA Da	ape Yakataga
48912Delta Western Yakutat42206FAA Co48812Derry Maintenance Shop41368FAA Do	
48812 Derry Maintenance Shop 41368 FAA Do	ordova Airport
49857 Dillingham Downtown I 42140 FAA Di	eadhorse UST
	utch Harbor Facility
	nirbanks Internat'l Airport
<u> </u>	arewell Station
	ort Yukon
	ulkana Airport
	aines Facility
	omer Airport
	hnstone Pt Facility
	neau Airport
	iddleton Island
	ou Admin
	enana Airport
	ome Airport
	orthway Facility
	ıntilla Lake
	sters Island
	xwentna Station
	rawberry Point
	anana Airport
	nalakleet Facility
	akutat Airport
	ks Air Liquide UST
	ks Townsite Block 2
	w Manor Apartments
	K Air Cargo
	port Hydrant
	3 Lt 12 Saupe Ent.
	ke Flying Club
	ation 2 Transit Oil Line
	apco Lot 5 Bl.10
1	Coliseum Theater
- E	Pioneer Trail
	Willow Cache
	ymond Substation
	ainwright Compliance
	kon School
41454 Etolin Heights (Wrangell) 42154 Fort Yu	kon Water Supply

NUMBER	PROJECT NAME	NUMBER	PROJECT NAME
49467	Forward Pad	42219	Independent Lumber
42100	Fountainhead Development	42131	Indian Health Service Gambel
48810	Fox Mill Processing	42208	Iniakuk River
42235	Friendship Baptist	42223	Jef Josef Residence
16965	Frmr Salvation Army	41177	Jewel Lake Cleaners
49642	Frosty Fuel	48164	Jim River DOT Dalton
41466	Ft. Greely Compliance	16512	John Locke Residence,
41505	FV Royal Flush	41999	Johnson's House Old Galena
16222	Gaffney St Area Wide	16467	Juneau Airport Fueling Facility
42130	Gambell Presbyterian Church	49972	Juneau State Office Bldg.
49787	Gambell Village Tank	42157	Justice Residence
42237	GC2/FS2 Dol Review	41567	Kaktovik Kick Pad
41630	GC-2 Oil Transit Line	41564	Kaktovik Power Plant
41639	GC-2 Pig Launch MEOH	49376	Kaltag School
41643	GC2 Tank 8511 Spill	48701	Kanakanek Hospital
42293	Girdwood Townsite St	48701	Kanakanek Hospital
48771	Glacier Gardens	41559	Katmai Lodge Spill
48824	Gold Hill Solid Waste	16907	K-Bay Charters
41060	Goose Bay Nike Admin	49078	Kenai Gas Field Area
41158	Grant Aviation Jet A	49940	Kenai Maintenance Yard
42221	Grant Mine Site	41520	Ketchikan Aircraft Crash
16124	Greens Construction	49976	Ketchikan Gen. Hospital
49085	GTE McGrath	41050	Kincaid Estates
42302	Gustavus Tank Farm	49079	King Cove Peter Pan
41465	Hageland St. Mary's	42145	King Salmon Airport
48803	Hagwood HOT Spill	42085	Kipnuk Bulk Tank Farm
42091	Haidaway Lodge	48811	Klawock City Shop
48815	Haines Borough School Dist.	48789	Klawock Heenya Cannery
16113	Haines Sawmill	41587	Klawock Island Biocell CS
48005	Haines Tank Farm	49573	Kodiak Fire Dept
49840	Haliburton	42075	Kodiak Y Intersection
16209	Haliburton	42270	Koliganek Village Council Clinic
42269	Harbor Pt Former S. Coast Shop	16499	Kotzebue, 1004 Otter St
41170	HEA Seldovia Power	16498	Kotzebue, 698 Otter St
49800	Henson Subdivision	49377	Koyukuk School
41518	Hoadley Creek Unknown	41133	Kulis ANG Fire Rescue
48806	Hobart Bay Logging	41632	Kuparuk 2f Pipeline
42064	Holcomb Property	49054	Kuskokwim Inn & Rest
49950	Homer Bridge Creek	42117	Kuspuk School District
42236	House Of Tires	42214	Kwigillingok Former BIA
42037	Hughes Tank Farm	48719	L and L Mobile Home
42283	Huslia Huntington School	41442	Lab Flying Service
49901	Hydaburg Cannery Powerhouse	48033	Lazy Mountain Trailer
42312	Icicle Seafoods	48822	Little Red Services
42067	Icicle Seafoods Egegik	41568	Lore Road Park & Store
41575	Iliamna Drum-Nalemp	42207	Lorien's Trail Talkeetna
42367	Iliamna-Newhalen Nondalton Electric	42116	Lower Kuskokwim School
42166	Independence Mine	48133	M & M Ent - Airport

NUMBER	PROJECT NAME	NUMBER	
16700	IM & M Ent Wassing Da	41227	INT:1- a 1-1-i
16709 48846	M & M Ent. Wyoming Dr.	41337 42164	Nikolski Ninilchil
42123	M Trading Unocal M/V Cougar Ace	41351	Nixon F
41421	M/V Selendang Ayu	49716	Nome E
16306	Madcap Lane	41483	Nome St
49016	Magnum Marine Of Ak	49347	Nome T
49828	Manley Hot Springs	49987	Nondalte
16969	Mapco POA	41995	Norcon
48043	Mapco Refinery	41611	Nordale
41377	Marathon East Forelands	48188	North D
16155	Marathon Granite Point	16997	North Po
41426	Mark Air Bankruptcy	42159	Northern
41159	Mark Air Dillingham	42280	Northlan
48035	Markair King Salmon	48717	Northsta
41162	Marshall School W/S	42315	Noyes S
42112	Matanuska Maid	49196	NPS Sta
49151	McCall Property	41421	NRDA I
49556	McGahan Well Sampling	42121	Nullagvi
49769	Meadow Creek Lot 7	49209	Nye For
49971	Mendenhall WTP	42209	Oklahon
42102	Mentasta Village Clinic	42245	Old Palr
48705	Middle Ground Shoals	42110	Oliktok
48716	Mikes Towing & Auto	49263	Palmer (
48706	Mile 1.5 Nash Road	42217	Palmer (
42099	Mile 212.7 Richardson Hwy	41119	Palmer (
41128	Miller Properties	48962	Paul Ste
16179	Minto (AVEC) Facility	48964	Pedro B
48895	ML&P 2	48007	Peger Ro
41176	MOA Bering St. Maintenance	48083	Penair H
48643	MOA City Hall-Hill	49726	Peters C
42319	MOA Convention Center	48698	Petroleu
42328	MOA Merrill Field Tower	41992	Phillps I
41476	MOA Porcupine Pit	48953	Phoenix
16922	Moe Property	16249	PHS Tar
49154	Moose Creek Rd	42327	Pioneer
16392	Mork Property	41640	Pioner S
42111	Mountain Top Mine	41171	Platinum
49774	Mountain Village	42151	Point Ba
48278	Mountain Village Well #75	42220	Poker Fl
41606	Mt Edgecumbe School	41989	Polar Eq
49593	Mt View/N. Bliss St	16988	Pool Arc
49628	N. Bndary KPL Gas	41038	Port Bai
42303	N. Muldoon Former Gravel Pit	48704	Portage
41583	Naha Bay Cannery	49500	Prescott
41605	Natzuhini Maint Shop	42308	Prince V
42247	Nerlands/AK Feed Co	42265	Provider
49118	Newhalen Bulk Fuel Storage	41622	Pruhs In
49496	Nikiski Airstrip	42282	PS BC P

NUMBER	PROJECT NAME	
41337	Nikolski Powerhouse	
42164	Ninilchik Wilhelmi	
41351	Nixon Fork Mine Used	
49716	Nome Elementary School	
41483	Nome Steadman Field	
49347	Nome Tank Farm	
49987	Nondalton City	
41995	Norcon Inc., King St.	
41611	Nordale Elementary S	
48188	North Delta Tank FarM	
16997	North Pole Elementary	
42159	Northern Dynasty	
42280	Northland Hub Grocery	
48717	Northstar Adjudication	
42315	Noyes Slough	
49196	NPS Stampede Mines	
41421	NRDA Issues/MV Selendang Ayu	
42121	Nullagvik Hotel Kotz	
49209	Nye Ford Wasilla	
42209	Oklahoma Range Hillbilly Lake	
42245	Old Palmer Lab	
42110	Oliktok Pt Dew Main TF	
49263	Palmer Corectional Butler bldg.	
42217	Palmer Correctional	
41119	Palmer Gravel Pit	
48962	Paul Stewart	
48964	Pedro Bay Dena'ina	
48007	Peger Road Maintenance	
48083	Penair Hanger	
49726	Peters Creek/Sandens	
48698	Petroleum Sales	
41992	Phillps LNG Plant	
48953	Phoenix Truck Stop	
16249	PHS Tanana Hospital	
42327	Pioneer Equip Facility	
41640	Pioner Service Station	
41171 42151	Platinum Mine Point Barrow POW-M	
42131	Poker Flats Heat	
41989	Polar Equipment/Ocean Beauty	
16988	Pool Arctic Alaska 5	
41038	Port Bailey Cannery	
48704	Portage Creek Council	
49500	Prescott Equipment	
42308	Prince William Sound C- Plan	
42265	Providence Hospital	
41622	Pruhs Industial Lot 1 #4	
42282	PS BC POR Meeting	
0_		

NUMBER	PROJECT NAME	NUMBE
41000	Pt Graham Elem./High School	41030
41990 41560	Pt. Lay Cull School	42169
41561	Pt. Lay Cuil School Pt. Lay Tank Farm	48871
42127	Rainbow Service Station	42228
49795	Red Devil Corp	41342
48723	Red Devil Mine	41188
48648	Red Dog Mine Dust	41350
42211	Res - 2837 Horseshoe Way	48981
42162	Res - 3102 W29th	42281
42271	Res - 3998 Hollenbeck	42295
41624	Res - 4886 Drake St.	41645
42216	Res - 6295 Steese Hwy	48926
42267	Res - 687 Blanket Blvd.	41610
42107	Res - 7139 Old Richard	48027
41623	Res - Gold Mine Trail	42119
42260	Res - Nhn Carbon Way	16971
41524	Res- 14424 Canyon Road	49644
41619	Residence-Manley Street	49297
16297	Rigtenders Dock	42266
49743	River Terrace Laundromat	41597
16174	Robe River Wellhouse	48954
42297	Rust's Flying Service Jet-A	49820
42234	Salcha Richardson	49283
49224	Sand Lake Cleaners	41167
48820	Saupe Enterprises	41577
16181	Savoonga Native Store	42248
41450	Seekins Ford	42097
41994	Shady Nook Subdivision	41645
49875	Shageluk Bulk Tank	49951
49765	Sheep Island	49668
41471	Shepard Valley Church	48146
41580	Shungnak Store AVEC pipeline	49084
49106	Signature Pipelines	49064
16475	Sitka Municipal Incinerator	49455
16303	Sitka Tank Farm	48924
41099	Sitka Trust Land 4a	42215
49943	Skagway (Nahku) Ore Terminal	42138
41433	Soda Bay Log Camp	49063
42227	Sophie's Floor Drain	49088
41276	Sourdough Fuel/Tanana Petro	48772
49779	South Peninsula Hospital	41444
41462	Southpark Mobile Home	49555
41579	Spring Creek Correctional Center	49953
49872	Spring Creek Correctional Fac.	42054
42126	St Michael / Airstrip	41572
42134	St Paul Airport	41570
48763	State Farm Insurance	49291
49604	Sterling Mp 95	41602

NUMBER	PROJECT NAME
41030	Stevens Village School
42169	Stewart HHOT Spill
48871	Suntrana Mine Site
42228	Supply Road Septic Riverbend Property
41342	Susitna Gunnery Range
41188	Swanson Oil Field
41350	Takotna Sterling Landing
48981	Talkeetna 3 Rivers Tesoro
42281	Talkeetna Lot 4a/5a
42295	Tanacross AF DERP Nalemp
41645	TAPS RGV-32
48926	TCSA -Tuntutuliak
41610	Tenakee Springs Tank
48027	Tesoro Old Bulk Fuel
42119	Tesoro Pipeline - Anch. Terminal
16971	Tesoro POA
49644	Tesoro Refinery
49297	Thane Road
42266	Thompson Pass Maintenance
41597	Thunder Mountain T/P #36
48954	Togiak Fisheries
49820	Tok ACS
49283	Toksook Bay
41167	Totem Trailer Town
41577	Tract A Chester Egner Subdiv.
42248	Tract A King St Industrial Park
42097	Trail Ridge Drill St
41645	Trans AK RGV-32
49951	Treadwell Mine
49668	Tustumena Elementary
48146	Twin Hills
49084	Tyonek Staging Area
49064	Tyonek Timber Camp 2
49455	UAA Maps
48924	Uaf Bristol Bay Camp
42215	UAF Palmer Ag Experimental Sta.
42138	Unalakleet Native Co.
49063	Unocal Chemical
49088	Unocal Granite Point
48772	Unocal Petersburg
41444	USCG Administration
49555	USCG Kodiak Support
49953	USCG SE Lighthouse
42054	USCG Sycamore MoorinG
41572	USFS Anita Bay
41570	USFS Culross Mine
49291	USFS Kenai Lake Camp
41602	USFS Khayyam-Stumble
.1002	

Table F, (continued)

NUMBER	PROJECT NAME	NUMBER	PROJECT NAME
41427	USR's Soil Treatment	49268	Westours Bus Barn
41552	Utica Mine	48911	White Pass Yukon Yard
48684	Valley Motors Wasilla	42291	Whittier Small Boat Harbor
48695	Van Gas-Sub Propane	42083	Whittney Loggin Shop
41551	Veco Drilling Pad	48125	Williams Airport FIA
49778	Wabamun Lake Spill	48693	Wilner's Texaco Bulk
16105	Wainwright High School Tank Farm	16267	Wood River Lodge
41456	Wainwright Tank Farm	16197	WP Skagway Tank Farm
41562	Wainwright Washeteria	49143	Wrangell Byford Junkyard
16410	Waldhiem	16468	Wrangell Institute
42024	Waldo Arms Fuel	41504	Yakutat Airport DOT Site 63
41487	Waldo Center Kodiak	42021	Yukon Flats Rural Ct
49493	Water St Ferry Parking	49076	Yute Air Ramp
42316	Weeks Field Area Wide	42072	Z.J. Loussac Public
42298	Weeks Field Block 137	16621	Zipmart Stores
16185	Westmark Hotel		

NUMBER	PROJECT NAME	NUMBER	PROJECT NAME
42598	1095 Brock Road	41034	ADOT&PF Aniak Airport
42484	11000 Mendenhall LR.	42428	ADOT&PF Bernice Lake MS
42442	14010/14020 Old Glen	41037	ADOT&PF Cold Bay Air
49928	1425 Ismilov Home Owner	42489	ADOT&PF Cold Bay Drums
42435	1635 Fritz Cove Rd	41485	ADOT&PF Equipment Yard
42509	1974 East Broadway	48904	ADOT&PF FIA
41496	229 3rd Street	42503	ADOT&PF Glenn Hwy MS
16501	239 Ina Street, Heat	42423	ADOT&PF Griffin Bldg
16295	382 S Franklin	42284	ADOT&PF Haines Mtn.
16215	6 Mile Groundwater	41464	ADOT&PF Kimg Salmon
48933	6 Mile Truck Stop	42615	ADOT&PF Kobuk
49072	6727 Old Seward Hwy	16975	ADOT&PF Kodiak Airport
41613	685 Indiana Ave-HOT	42437	ADOT&PF Kotzebue Airport
16989	6th & Cordova	42439	ADOT&PF Mcgrath Airport
49059	72nd Lake Otis	42231	ADOT&PF Minto A V J
49366	84th & Spruce PCB	42230	ADOT&PF Reg. Complx Juneau
41642	904 Les Rogers HHOT	49964	ADOT&PF Sitka Airport
16338	A&W Wholesale Co Inc	42406	ADOT&PF Sitka Airport MS
16936	AC Stores: Bethel	49667	ADOT&PF Soldotna
42336	Acres Kwik Trip	42597	ADOT&PF SREB Anvik
42594	ACS Well St. Warehouse	42452	ADOT&PF SREB-Buckland
42020	ADNR Arctic Wilderness Lodge	42314	ADOT&PF Tanana Maint. Shop
42586	ADNR Asphalt Drum	42292	ADOT&PF Willow Maint
41612	ADNR Fairbanks (DOF)	42035	ADOT&PF/Pf Northway Lake
42203	ADNR Goose Bay	41586	ADOT&PF-DPS Ketchika
42453	ADOT&PF (Napa Auto)	49952	Adrian Gray

NUMBER	PROJECT NAME	NUMBER	PROJECT NAME
41192	Afognak Coastal Site	42251	AVEC Kasigluk Generator
42556	Agen's Auto/Airport Rd.	16177	B & B Truck & Auto
42259	AHFC Prop. Eyak ManOr	16344	Bailey Power Plant
41497	AHFC Spruce Park #5	42318	Baker Oil Tools - Mach. Shop
42062	AIA Landspreading Area	41065	Bang Residence
41557	AIA Long Term Parking	41600	Baranof Elementary
41361	Air North (Ben Lomon)	41569	Barrow Drum Ravine
42486	AK Air Nome Airport	42165	Barrow Gas Station
41379	AK Com Store Emmonak	16110	Barrow Mark Air
42294	AK Comm Prop-Kotlik	42163	Barrow UIC Block 19
42571	AK Const. & Engineering	49723	Bear Creek Apt. HOT
42478	AK Gold Snake River	42077	Beaver Creek Lact
42420	AK Liquor Store HOT	49311	Beaver Creek Production Fac.
41166	AK Oil Sales Kenai	42575	Belk Ops-Marble Is.
41458	AK Pacific University	49812	Bentley Mall East
49102	AK Railroad Mi 263.4	42013	Bentley Trust Lot203
41449	AK Real Estate Park	48932	Bentley Trust Tax
42460	AK Trams Bunker	16190	Big Hurrah
41641	AK West Tank Rollover	42304	Big State Logistics
41344	Akiachak Gasoline	42071	Birch Creek Ranch
42139	Alaska Gold New Gold	42493	BLM Kolmakof Mine
42591	Alaska Road Builders	42569	BLM Tanana Lt3
42200	Alaska Truck & Gear	42494	BLM Ungalik Airstrip
42276	Alaska West Transport	42120	Bloom Enterprises
49148	Alaskan Western Star	41463	Boniface Riviera Terrace
48183	Alyeska Pipeline	41172	BP-Charter II.A.7
42621	Anchorage Fish Hatchery	48635	BP-Phills Charter
42152	Anchorage Public Work	42600	BPXA N. Slope Secondary Containment
48039	Anchorage School District	42379	BPXA North Slope Site
42161	Andrew Berg Home	42574	Buckland KA
48129	Aniak Airport	41376	Calder Bay Mining
49208	Aniak City Shop Bldg.	48972	Camco Deadhorse
42441	Anvik Old School Site	41365	Camp Lonely Landfill
49755	Arco Beluga Fuel Pump	42257	Cannery Creek Hatchery
41381	Arctic Village School	49645	Caribou Corp USD Oil
49709	Arness Septage Disposal	42617	Caribou Inn Tank Spill-Deadhorse
42375	ARRC Hazmat-Denali Park	42480	Carrs Foodland Hot
42242	ARRC Statewide	41473	Centerpoint S/D
42378	ASD W. High School UST	48734	Charlists Street Shop
41501	AT&T Alascom (Pacificorps)	42627	Charlie's Sport Shop
42023	AT&T Alascom Fbk Warehouse	42299	Charter Appt Agency
42201	AT&T Alascom Pedro Dome	42604	Chena Hot Springs Resort
41109	AT&T Ketchikan Relay	49626	Chenega Bay Cannery
41005	AT&T Repeater Sites	41045	Chevak Co. Corp Tank
16189	Atqasuk Tank Farm	42204	Chevron ASRC Pipeline
16219	AVCP Housing Aniels	42305	Chevron Kotzebue Bulk Plant Chevron PoOA
42418	AVEC Alakanak Tank Form	16972	
41523	AVEC Alakanuk Tank Farm	49442	Chevron Refinery

NUMBER	PROJECT NAME	NUMBER	PROJECT NAME
42499	Chevron Whitehills	42592	Drashner Homestead
42431	Chickaloon VILLAGE HHOT	49630	Drift River Terminal
42066	Chignik Norquest Plant	42448	DS 16 Fl D Crude/Met
42404	Circle Of Love Hot	41122	Duncan Canal White
41614	Circle School Fuel Release	49298	E & L Automotive
41125	City Of Kotzebue	42263	E. Nome Harbor Upgrade
49329	Coastal Drilling	42016	East Front St Nome
42003	Coffey Subdiv. Lot 1	16266	Eastwind Construction
42637	Coffman Cove Road	48868	Egegik L & P
49039	Coldfoot Services	41555	Eielson Farm Road AA Site
49164	College Road Cleaner	42584	Eielson PR MP23.58
49107	Columbus Distributing	42213	Eklutna Nalemp
42455	Comm. Prop3230 Airport Way	42010	Ekuk (School Generator Bldg.)
41467	Conoco North Slope	49919	Emmonak Fuel Oil Spill
42639	Construction Machinery	41644	Eni Rock Flour #2
41997	Contech/Culfabco	16500	Erin Drive Heating
16899	Cook Inlet Pipeline	48759	Eskimo Creek Seep
41494	Copper Valley Electric	41454	Etolin Heights
49838	Cordova Electric	41576	Exxonmobile Pt Stork
42487	Cotton Wood Health Ctr.	42400	F/V Cape St Elias
48889	Crasy Horse Pad	42482	F/V Dolphin
42250	Crowley Hooper Bay	42366	F/V Miss Kristina
42408	Crowley Marine Serv	42401	F/V Nordic Viking
42410	Crowley Subdivision	42402	F/V Pegasus Sinking
41098	Cs Administration	42502	F/V Westward Grounding
16390	Cube Cove Logging	42373	FAA Administrative Work
42599	Cummins Nw Inc Svc Ctr.	42141	FAA Aniak Facility
42412	D&G Express	42559	FAA Backlog Site Work
41292	Danger Bay Logging Camp	42089	FAA Bethel Airport
42368	Davis Block & Concrete	49772	FAA Bettles Airport
42009	Deadhorse LT 34 & 39	49758	FAA Biorka Island Fac.
49099	Deeble Hho Spill	41367	FAA Cape Yakataga
41277	Delta Western Haines	42206	FAA Cordova Airport
16392	Delta Western Wrangell	41368	FAA Deadhorse UST
48912	Delta Western Yakutat	41589	FAA Fort Yukon
48018	Delta/Dutch Harbor	49767	FAA Gulkana Airport
42028	Denali Nat'l B 12-13	41588	FAA Homer Airport
41432	Denali Park Hdqtrs. Bl 107	42084	FAA Juneau Airport
42650	Denali Wilderness Lodge	42086	FAA Middleton Island
16196	Denny Properties	42371	FAA Minchumina
48947	DH Power Plant	42249	FAA Moses Point
48790	Dimond Courthouse	49757	FAA Nershaway Facility
16968	Dirt Burning	42136	FAA Northway Facility
41594	Donald G. Harris	42374	FAA Program Support
42329	Donlin Creek Eqpmt Yard	42088	FAA Strawberry Point
49759	Dowell Schlumberger	42555	FAA Summit Facility
16951	Doyle's Fuel Storage	42090	FAA Tanana Airport
42210	Doyon Properties	49744	FAA Unalakleet Facil

NUMBER	PROJECT NAME	NUMBER	PROJECT NAME
42073	FAA Woody Island Fac.	42302	Gustavus Tank Farm
49745	FAA Yakutat Airport	42504	GVEA Gas Turbine Bldg.
42087	FAAFairbanks Intn'l Airport	42595	GVEA Healy Power Plant
48977	Fairmont Bay Mariculture	48803	Hagwood HOT Spill
42651	FDIC 40 Mi. Roadhouse Tetlin	42091	Haidaway Lodge Hot
41489	FIA - USPS Air Cargo		Haines Borough School
48825	FIA Airport Hydrant		Haines Light & Power
42229	FIA Bl3 Lt12 Saupe Ent.		Haines Sawmill
42416	FIA -Cap Hot	48005	Haines Tank Farm
48873	FIA Fire Training Pt	42463	Hanson Trade Co. HOT
42015	FIA-AK Air Cargo Gse	42269	Harbor Pt (S. Coast Shop)
41143	Fire Lake Flying Club	48770	Harborview School
42601	Flint Hills Resources	41170	HEA Seldovia Power
41635	Flow St 2 Tran Oil Line	48967	Hiland Mountain Corr
42587	Flowline Alaska	42064	Holcomb Property
42624	Fnsb Transit Garage	48193	Holy Cross Oil
49805	Former Mapco Lot 5 Bl10	42429	Holy Trinity Episcopal Church
16965	Former Salvation Army	42603	H-Pad #6 Flowline Leak
49272	Former Sleepers Trail	42611	HR Trucking Kenai River
42061	Former Tudor Laudromat	42283	Huslia Huntington School
42149	Fort Wainwright	42312	Icicle Seafoods AST
49467	Forward Pad		Icicle Seafoods Egegik
42605	Fountainhead UST		Icy Bay Logging Camp
48810	Fox Mill Processing		IHS Barrow PHS Hospital
48938	Frontier Base Camp		Iliamna Drum-Nalemp
49642	Frosty Fuel/Cod Bay	42367	Iliamna-Newhalen NE
41466	Ft Greely Compliance	42166	Independence Mine
42580	Ft Wainwright Hemmet	42131	Indian Health Gambel
16222	Gaffney St Area Wide	42106	Indian Hlth Service Clinic
42147	Galena Airport	49117	Ivanof Bay
16187	Galena High School	42223	Jef Josef Residence
41617	Galena Marine Header	41177	Jewel Lake Cleaners
42150	Gambell Nalemp	16512	John Locke Residence
41630	GC-2 Oil Transit Line		Johnson's House Old
41643	GC2 Tank 8511 Spill	16467	Juneau Airport Fueling Fac.
42237	GC2/FS2 DOL Review	42436	Juneau Comm Bldg.
16048	General Electric	49913	Juneau Goldstein Bldg.
16176	Giant Tire	16537	Juneau Travelodge
42296	Girdwood Services	42157	Justice Residence HHO
48771	Glacier Gardens AST	16312	Kake Power Plant
49530	Glacier Hwy # 10665	41567	Kaktovik Kic Pad
42421	Goldbelt Ave HOT	41564	Kaktovik Power Plant
41060	Goose Bay Nike Admin	48701	Kanakanek Hospital
41158	Grant Aviation Jet A	41559	Katmai Lodge Spill
42221	Grant Mine Site	41495	Kelly-Moore Paint St
42425	Great Bear Ford	49078	Kenai Gas Field Area
16124	Greens Construction	49940	Kenai Maintenance Yard
49085	GTE Mcgrath	49155	Kenai Pen. Nanwalek

Fisc	cal	Year	20	08

NUMBER	PROJECT NAME
49079	King Cove/Peter Pan
41490	Klawock Sawmill
49294	Klukwan Forest Products
42443	Kobuk (AST Farm)
42614	Kodiak High School
49481	Kodiak Small Boat Harbor
42075	Kodiak Y Intersection
42270	Koliganek Village Co
42446	Kotlik (AST Farm)
16499	Kotzebue 1004 Otter St.
42301	Kotzebue Air Markair
42300	Kotzebue Air Swg Lag
48970	Koyuk Fuel Farm
42560	K-Sea Pol #1
41133	Kulis ANG Fire Rescue Sta.
42471	Kuparuk 2U Pad
49054	Kuskokwim Inn Restaurant
42117	Kuspuk School District
42214	Kwigillingok Frm BIA
48691	L 3 Blk 47 Townsite
48719	L And L Mobile Home
42332	L.Kane Hoonah TF
49748	L2 Portage/Seward
49747	L3 Portage/Seward
41442	Lab Flying Service
42507	Lakosh Informal Review
48033	Lazy Mountain Trailer
42589	Little Squaw MC
41568	Lore Road Park & Storage
42116	Lower Kuskokwim School
42422	Lower Yukon Sd
42093	Lust State Owned Sites
48846	M Trading Unocal
48133	M&M Enterprises
41421	M/V Salendang Ayu
16306	Madcap Lane
49828	Manley Hot Springs Gravel Pit
48188	Manokotak School
48043	Mapco N Pole Refiner
16969	Mapco POA
41377	Marathon East Forelands
16155	Marathon Granite Point
41426	Mark Air Bankruptcy
41159	Mark Air Dillingham
49083	Mark Air, Aniak
48031	Markair - Nome
42381	Markair - St. Mary's
48035	Markair King Salmon

NUMBER	PROJECT NAME
42112	Matanuska Maid
42583	Maud Rd HOT
49813	Mc Commercial Cleaner
49151	Mccall Property
42405	Mccully-Taylor Hwy
49556	Mcgahan/Nikiski Water
49908	Mcgrath Public Works
49769	Meadow Creek Lot 7
42417	Mendenhall Mall Hots
48705	Middle Ground Shoals
41438	Mike's Place UST
48706	Mile 1.5 Nash Road
41128	Miller Properties
16180	Miller Salvage
41422	Misty Lane Hot Spill
48895	ML&P2
42612	MOA Bear Valley
41051	MOA HLB Hollywood Vista
48921	MOA Jail Site
42642	MOA Kincaid Park
42613	MOA Maintenance Facility
41476	MOA Porcupine Pit
42047	MOAPublic Works Transit fac.
42202	Moth Bay Mine
42111	Mountain Top Mine
49774	Mountain Village Water
41004	MP 20.3 Eielson Pipe
42476	MP 60 Seward Hwy
42415	MP177 Parks Hwy
41606	Mt Edgecumbe School
49593	Mt View/N Bliss St
42610	Mt. Village School
42445	Mtn. Village Old Village Store
49628	N Boundary Kpl Gas
42303	N. Muldoon (Gravel Pit)
42505	N. Star Term Bldg 23
42456	N. Way Nalemp Canol Invest.
42596	Nabors Kodiak OHW
41431	National Bank AK Ops Ctr
41649	Newco Inc Deadhorse
49496	Nikiski Airstrip
41351	Nixon Fork Mine
41016	No Jackson Rd, 2092
49062	NOAA Compliance Non Grant
42607	NOAA- NMFS Lab.
49089	NOAA Pribilof Coast
49716	Nome Elem School HOT
49987	Nondalton City

Fiscal	Year	2008	

NUMBER	PROJECT NAME
41995	Norcon Inc. King St.
41611	Nordale Elementary School
49152	Norgetown/Sampler
42280	Northland Hub Grocery
42506	Novagold Barrel Dump
42315	Noyes Slough
42384	NPS Admin Support
42385	NPS Chinitna Bay AST
41370	NPS Denali C-Camp Auto Shop
42027	NPS Denali-Bld 21 Hdqtr.
42388	NPS Denali-Bld 28/34
42387	NPS Denali-Bldg 27
42389	NPS Denali-Crooked Creek
42481	NPS Denali-Dena Dorm
42030	NPS Denali-Eielson V
42391	NPS Denali-Hotel Powehouse
42392	NPS Denali-Kantishna
49196	NPS Denali-Stampede
41626	NPS Gates-Bettles Housing
42395	NPS G-B Bldg 109
42029	NPS GB- Glacier Bay Lodge
42397	NPS Katmai Beach
49258	NPS Katmai Hdqtrs.
42398	NPS Kenai Fjords-Aialik Bay
42399	NPS Program Support
49182	NPS St Elias-Nabesna
42466	NPS W Arctic-Lava Lake
42438	NSB North Slope Site
42461	Nulato Block 2 Lot 4
42121	Nullagvik Hotel Kotzebue
42330	Nunapitchuk Limited
49209	Nye Ford Wasilla
42122	Old Bulk Fuel Tank Farm
42306	Old Golovin Dump Site
42254	Old Harbor Former AVEC
42253	Old Harbor Fuel Co.
42508	Oli Matanuska Townsite
42110	Oliktok Pt Dew Main
49040	Oms 135-2
42217	Palmer Correctional
49263	Palmer Correctional Butler
48964	Pedro Bay Dena'ina
16135	Pedro Bay School 96
48007	Peger Road Maintenance
42500	Pelican Power Plant
49762 49931	Peters Creek Project
	Petro Marine Ketchikan
48698	Petroleum Sales

NUMBER	PROJECT NAME
41992	Phillps LNG Plant
48953	Phoenix Truck Stop
16249	Phs Tanana Hospital
42327	Pioneer Equipment Fac.
42470	Piper Mobile Home Park
41171	Platinum Mine
41038	Port Bailey Cannery
41990	Port Graham El/High
42447	Port Heiden AST Farm
41591	Portage Bay LTF & Camp
48968	Prescott EquipRamp
42582	Preservative Paint Co.
42308	Prince William C Plan
16150	Princess Tours Davis
41446	Prospect Airprt Lot1
41622	Pruhs Indust Lot 1#4
49071	Pt Graham Village
41560	Pt. Lay Cull School
41561	Pt. Lay Tank Farm
42495	Rainbow MHTP
42127	Rainbow Service Station
42275	Ray Vestal Estate Prop.
48648	Red Dog Mine Dust
42451	Regional Park#3 MOA
41624	Res - 4886 Drake St.
42475	Res 10481 Ann Coleman
42211	Res 2837 Horseshoe Way
41582	Res. Bleakly Birch Lane
42271	Res-3998 Hollenbeck
42473	Res-4950 Glacier Hwy
42553	Res-5100 S Dottie Lou
42411	Res-578 Canoro Rd
41623	Res-Gold Mine Trail
42162	Residence 3102 W29th
48816	Residence-2790 Fritz Cove Rd
41599	Residence-303 Moller
41619	Residence-Manley St
42588	Res-Wasey Estate HHOT
41474	Riverside Mine
16174	Robe River Wellhouse
42424	Rowan DH Yard Tract 52
42234	Salcha Richardson
49224	Sand Lake Cleaners
42419	Sand Pt Abandoned Drum
48820	Saupe Enterprises
16181	Savoonga Native Store
41450	Seekins Ford Injection Well
42485	Selawik Tank Farm

Fiscal	Year	2008	

NUMBER	PROJECT NAME
41633	Service Oil & Gas
49878	Seward Ship Chandler
42468	Seward Ships Drydock
42427	Shadow Mtn Subdiv. Lt3 bl3
41994	Shady Nook Subdivision
49875	Shageluk Bulk Tank
41471	Shephard Valley Church
42377	Ship Creek AreaWide
42576	Shishmaref City Tank Line
41580	Shungnak Store AVEC
16976	Signature #1 POA
49106	Signature Pipelines
42092	Sitka Former Public
16475	Sitka Municipal Incenerator
16303	Sitka Tank Farm
42510	Skag Ore Terminal Mercury
49943	Skagway (Nahku) Ore
42498	Snow White Cleaners
41433	Soda Bay Log Camp Shop
42227	Sophie's Floor Drain
49779	South Peninsula Hospital
41579	Spring Creek Correctional
49872	Spring Creek Correctional Fac
42654	St Marys School Dist.
48763	State Farm Insurance
42606	Sterling Gravel Pit
41030	Stevens Village School
42568	Stony River Airport Rel. Area
48871	Suntrana Mine Site
42228	Supply Septic RB Property
41342	Susitna Gunnery Range
41188	Swanson River Oil Field
42409	SWRegion School Dist.
41350	Takotna Sterling
48981	Talkeetna 3 Rivers Tesoro
42281	Talkeetna Lot 4a/5a
42295	Tanacross AF DERP Nalemp
42562	Tanana Power Company
42608	Tanana School
16178	Tanana Village Drink
42048	Tanker Seabulk Pride
41610	Tenakee Springs Tank
48739	Tenn Miller Industrial
49644	Tesoro Benzene
49782	Tesoro FIA Hydrant
48027	Tesoro Old Bulk Fuel Fairbanks
16971	Tesoro POA
41477	Thane Mine Dump

NUMBER	PROJECT NAME
49297	Thane Rd Bunker Fuel
42557	The Letter Shop
41597	Thunder Mtn T/P #36
42561	Toghotthele Corp
48954	Togiak Fisheries
49820	Tok ACS
41167	Totem Trailer Town
41577	Tract A Chester Egner Subdiv.
49951	Treadwell Mine Complex
42570	Tudor Centre Subdiv. Tract D4
42477	Tuntutuliak (BIA)
42491	Tuntutuliak Electric Plant
42492	Tuntutuliak Washeteria
49455	UAA Maps
48924	UAF Bristol Bay Camp
49677	UAF Experimental Farm
42215	UAF Palmer Ag Exp St
42383	UAF Pt Mackenzie RF
42138	Unalakleet Native Co
42309	Unalaska Airport Eqpmt Shop
49604	Unocal Blk Fac 0745
49063	Unocal Chemical
49088	Unocal Granite Point
48772	Unocal Petersburg
41444	USCG Administration
49953	USCG SE Lighthouse
42054	USCG Sycamore Mooring
42324	USFS Juneau Ranger Dist. USFS Kenai Lake Trail
49292 41602	USFS Kenar Lake Trail USFS Khayyam-Stumble
48785	USFS Mahoney Zinc Mn
48786	USFS Salt Chuck Mine
48726	Usfs Thorne Bay Land
49986	USFS Whittier Fire
42413	USFWS Seaton Roadhouse
16930	USGS 132/140 E. Manor
41552	Utica Mine
42335	Vacant Land Pleasant
48684	Valley Motors Wasilla
48695	Van Gas-Sub Propane
41551	Veco Drilling Pad
49090	Veco/Fracmaster
16380	Vicki Lane Buried Dr
41618	Village Of Buckland
41456	Wainwright Tank Farm
41562	Wainwright Washeteria
42467	Ward Cove Pulp Mill
49493	Water St Ferry Parking

## Fiscal Year 2007 & 2008 Projects

NUMBER	PROJECT NAME	NUMBER	PROJECT NAME
42316	Weeks Field Area Wide	42414	Wrangel Airport B. Drum
42298	Weeks Field Blk 137	42581	Wrangell & E 3rd Ave
16185	Westmark Hotel	49143	Wrangell Byford Junk
42640	White Mountain Washeteria	16468	Wrangell Institute
48014	Whittier Incinerator	41596	Yakutat Airport Pit
16534	Whittier Storm Drain	41504	Yakutat Airport 63
42083	Whittney Loggin Shop	42457	Yakutat Nalemp At Ocean Cape
48125	Williams Airport FIA	48807	Yellow-Sourdough Tax
49977	Willow Creek Mill St	42021	Yukon Flats Rural Ct
48693	Wilner's Texaco Bulk	49076	Yute Air Ramp
16267	Wood River Lodge	42072	Z.J. Loussac Public
16197	WP Skagway TF		

Table G Fiscal Year 2007 & 2008 Personal Services Costs for Projects

This table lists all personal services expenditures for projects made from the Oil and Hazardous Substance Release Prevention and Response Fund (Prevention Account and Response Account) in Fiscal Year 2007 & 2008. Fiscal Year 2007

PROJECT NAME  12512 Old Glenn Hwy	PCN	Position  Environ Prog Spec III	Amount Charged to Response Fund	PROJECT NAME  ADOT&PF&PF Sheldon Pt A	PCN	Position  Environ Prog Spec III	Amount Charged to Response Fund
1416 Zenter, Kodiak		Environ Prog Spec III	148.57	Adrian Gray		Environ Prog Spec III	361.80
1554 Persinger Evert		Environ Prog Spec III	2,353.99	Afer Et Al V Dec Lit		Environ Prog Spec III	4,134.78
1334 Fersinger Evert		Environ Prog Spec III	339.57	Afognak Coastal Site		Environ Prog Spec III	626.54
229 3rd Street		Environ Eng Associate	234.32	Afognak Koncor Logging		Environ Mgr II	138.67
239 Ina Street, Heat		Environ Prog Spec III	45.09	Aloghak Koncol Logging		Environ Prog Spec IV	736.06
239 ma Street, freat		Environ Prog Spec III	72.84	AHFC Spruce Park #5		Environ Prog Spec IV	198.82
3035 Huffman Rd		Environ Prog Mgr I	51.44	Ain'c Spiuce I aik #5		Environ Prog Spec III	69.65
6 Mile Groundwater		Environ Prog Spec IV	189.25	AHFC Harper		Environ Prog Spec II	142.91
o wine Groundwater		Environ Eng Associate	4,832.92	AIA Landspreading		Environ Prog Spec III	979.52
		Environ Prog Tech	78.78	AIA Landspicading		Environ Prog Spec IV	206.60
		Admin Clerk III	55.48	AIA Long Term Parking		Environ Prog Spec III	7,471.38
		Environ Prog Mgr II	92.39	AIA North Airpark Bl		Environ Prog Spec III	385.34
6 Mile Truck Stop		Environ Eng Associate	512.05	Air North (Ben Lomond)		Environ Prog Spec III	1,440.40
6th & Cordova Office		Environ Prog Spec III	417.76	7 th North (Ben Lomona)		Environ Mgr II	326.87
72nd Lake Otis		Environ Prog Mgr I	43.54	AK Com Store Emmonak		Environ Prog Spec III	57.41
821 E 1st Ave MOA		Environ Prog Spec III	111.08	AK Oil Sales Kenai		Environ Engineer I	96.23
021 E 13t Tive MOT		Environ Prog Mgr I	1,167.79	ARCON Buies Renai		Environ Prog Spec III	1,224.80
		Environ Prog Mgr I	156.46			Environ Prog Spec III	35.35
		Environ Mgr II	46.20	AK Pacific University		Environ Prog Spec III	596.83
		Environ Prog Spec IV	700.81	AK Railroad Fbx Yard		Environ Prog Mgr I	47.68
		Environ Prog Spec III	413.34	7 IX Rumoud 1 ox 1 ard		Environ Prog Spec III	1,262.55
84th & Spruce		Project Coordinator	85.56	AK Real Estate Park		Environ Prog Spec III	261.96
o tin & sprace		Environ Prog Spec III	8,480.42	The Roar Estate Fair		Environ Prog Mgr I	2,227.72
		Environ Prog Spec IV	105.17			Environ Prog Spec III	1,091.89
9 Village Ac Store		Environ Prog Spec I	448.81			Environ Prog Spec IV	41.59
AC Stores: Bethel		Environ Prog Spec I	29.65	Akiachak Fuel Spill		Environ Prog Spec III	97.60
AC Stores: Ft Yukon		Environ Prog Spec I	503.69	Alaska Cleaners		Environ Prog Spec III	110.30
ADNR Arctic Wilderness		Environ Prog Spec III	257.40	Alaska Explosives		Environ Prog Spec III	447.57
ADNR Fairbanks, DOF		Environ Prog Spec III	28.75	Alaska Garden		Environ Prog Mgr I	155.37
ADNR Hollowell Road		Environ Mgr II	508.09	Alaska Gold New Gold		Environ Prog Spec III	3,136.10
ADOT&PF&PF 7 Mile Maint.		Environ Prog Spec III	839.27	Alaska Truck & Gear		Environ Prog Spec III	407.48
ADOT&PF&PF Delta Maint.		Environ Prog Spec I	211.51	Aleknigik Traditional		Environ Prog Spec III	74.60
ADOT&PF&PF Trims Maint.		Environ Prog Spec III	111.12	Alyeska Pipeline Service		Environ Prog Spec III	110.28
ADOT&PF CS Sites Northern		Environ Prog Spec III	1,183.21	Alyeska Pipeline WID	187191	Environ Prog Spec III	4,459.59
		Environ Mgr II	3,507.25	Anatuvuk Pass Pumphouse		Environ Prog Spec I	84.07
ADOT&PF Fairbanks Int'l Airp	187191	Environ Prog Spec III	580.16	Anchorage School District		Environ Prog Spec III	1,349.35
		Environ Prog Spec III	2,024.30	Anderson Apartments		Environ Prog Spec III	45.32
		Environ Prog Spec III	707.98	-		Environ Prog Spec I	415.39
	187709	Environ Prog Spec III	304.93	Andrew Berg Home	187425	Environ Prog Spec IV	719.26
ADOT&PF Kodiak Airport	187379	Environ Engineer I	90.31		187460	Environ Prog Mgr I	34.38
	187533	Environ Prog Spec III	916.67		187682	Environ Prog Spec III	1,163.67
ADOT&PF&PF Aniak Airport	187559	Environ Prog Spec III	1,710.57	Angoon Elementary School	187515	Environ Prog Spec III	283.95
ADOT&PF&PF Cold Bay Air	187559	Environ Prog Spec III	691.42	Aniak Airport Dot Site	187086	Environ Prog Spec III	398.37
ADOT&PF&PF Equipt Yard	187515	Environ Prog Spec III	693.19		187377	Project Coordinator	776.96
ADOT&PF&PF Homer Airport	187559	Environ Prog Spec III	13.97			Environ Prog Mgr I	5,397.59
ADOT&PF&PF King Salmon	187559	Environ Prog Spec III	966.74		187668	Environ Prog Spec IV	30.91
ADOT&PF&PF Sitka Airport	187425	Environ Prog Spec IV	161.60	Aniak City Shop Building	187559	Environ Prog Spec III	1,195.43
	187515	Environ Prog Spec III	3,568.12	APC Mill Sitka	187426	Environ Prog Mgr I	63.69
	187561	Environ Prog Mgr I	51.80	Appleton Cove Logging	187559	Environ Prog Spec III	293.39
	187640	Environ Prog Spec IV	249.80	Arco Blga Field Pump	187379	Environ Engineer I	53.41
ADOT&PF&PF Tok Hot 234-	187265	Environ Prog Spec I	113.62		187533	Environ Prog Spec III	633.96
ADOT&PF&PF Northway Lake	187486	Environ Prog Spec III	1,935.27	Arctic Village School	187191	Environ Prog Spec III	860.58
ADOT&PF&PF Sheldon Pt A	187379	Environ Engineer I	588.16		187559	Environ Prog Spec III	34.33

## Fiscal Year 2007 & 2008 Personal Services Costs for Projects

						Fis	cal Year 2007
PROJECT NAME	PCN	Position	Amount Charged to Response Fund	PROJECT NAME	PCN	Position	Amount Charged to Response Fund
Arctic Village Tank	187459	Environ Prog Spec III	34.96	Bloom Enterprises	187191	Environ Prog Spec III	849.49
Arness Septage Dispo		Environ Prog Spec III	35.32	Boniface River Terrace		Environ Prog Spec III	2,408.74
AT&T Alascom		Environ Prog Spec III	181.41			Environ Prog Mgr I	43.54
		Environ Prog Spec III	2,644.63			Environ Prog Spec III	82.60
AT&T Alascom Fbk War	_	Environ Prog Spec III	282.65	Bower Property Barrow		Environ Prog Spec III	1,612.94
AT&T Alascom Pedro		Environ Prog Spec III	590.30	BP-Phillips Charter		Environ Prog Mgr I	13,509.04
AT&T Alascom Tok		Environ Engineer I	45.18	Br ramps charter		Environ Prog Spec IV	94,797.68
AT&T Ketchikan Relay		Environ Prog Spec III	153.03			Tech Eng II / Architect II	547.46
AT&T Repeater Sites		Environ Prog Spec III	2,784.64	BP-Phillips II.A.1.		Environ Prog Mgr I	18,968.20
Atgasuk Tank Farm		Environ Prog Spec III	495.97	D1 -1 mmp3 11.74.11.		Environ Prog Spec IV	62.98
riqusuk rank rann		Environ Prog Spec II	151.70			Environ Prog Tech	256.02
		Environ Prog Spec III	64.52			Environ Prog Spec IV	7,418.44
Aurora Energy Oil Spill	_	Environ Prog Spec III	898.07	BP-Phillips II.A.1		Environ Prog Spec III	5,287.20
Autora Energy On Spin		Environ Prog Mgr I	439.99	BPXA Well Cellar/Cas		Environ Prog Spec II	1,116.20
			715.00	BFXA Well Cellal/Cas			
		Environ Prog Spec III				Environ Prog Spec III	6,280.97
		Environ Prog Spec III Environ Prog Spec III	318.81 322.94	Come Destitores		Environ Prog Spec III	3,510.35 302.95
		<u>υ ι</u>		Camco Deadhorse		Environ Prog Spec III	
		Environ Prog Spec III	67.65	Cameron Heating		Environ Prog Spec III	374.99
Aurora Power		Environ Prog Spec III	819.33	Camp Lonely Landfill		Environ Prog Spec III	2,691.62
Aurora Power Shirley		Environ Engineer I	258.18			Environ Prog Spec III	474.23
	_	Environ Prog Spec III	607.18			Environ Prog Mgr I	111.63
Auto Racing Facility		Environ Engineer I	106.86			Environ Prog Spec III	2,321.28
AVEC Alakanuk Tank	_	Environ Prog Spec III	52.34			Environ Prog Spec IV	129.31
Badger Mobile Home Park		Environ Prog Spec I	21.04	Cape Yakataga Septic		Environ Prog Spec IV	78.56
		Environ Prog Spec III	136.74		187550	Environ Prog Mgr I	135.50
Badger Rd Area-Wide	187191	Environ Prog Spec III	1,164.88		187557	Environ Prog Spec III	3,449.12
	187571	Environ Mgr II	600.52		187640	Environ Prog Spec IV	83.44
Bailey Power Plant	187515	Environ Prog Spec III	331.00	Caribou Corp USD Oil	187421	Environ Prog Mgr I	47.70
Baker Huges	187421	Environ Prog Mgr I	47.68		187719	Environ Prog Spec III	195.26
	187719	Environ Prog Spec III	304.52	Central AK Gold Company	187265	Environ Prog Spec I	88.95
Barrow Drum Ravine	187418	Environ Prog Spec III	1,972.87	Central Ak Utilities	187459	Environ Prog Spec III	35.98
Barrow Mark Air	187491	Environ Prog Spec III	134.95	Chalkyisik School	187486	Environ Prog Spec III	109.27
	187559	Environ Prog Spec III	240.18	Chevak Co Corp Tank	187533	Environ Prog Spec III	1,249.58
		Environ Prog Spec III	72.66	Chevron Asrc Pipeline		Environ Prog Spec III	1,971.23
Barter Island Bar-M	_	Environ Prog Spec III	298.14	Chevron Dutch Harbor	187444	Environ Prog Spec III	400.27
Bear Creek Apt	_	Environ Prog Spec III	156.93			Environ Prog Mgr I	869.58
Beaver Creek Production		Environ Prog Spec III	149.87	Chevron POA		Environ Prog Mgr I	524.56
Bentley Mall East		Environ Eng Associate	4,700.40			Environ Prog Spec IV	132.89
		Environ Mgr II	188.13			Environ Prog Spec III	178.92
		Environ Prog Spec IV	41.33	Chevron Refinery		Environ Engineer I	1,086.62
Bentley Trust Lot 203		Environ Eng Associate	7,520.38			Environ Prog Mgr I	340.18
Bentiey Trust Eot 203		Environ Mgr II	699.66			Environ Eng Associate	226.41
Bentley Trust Tax		Environ Prog Spec IV	220.79			Environ Prog Spec III	5,847.85
Denticy Trust Tax		Project Coordinator	1,110.49			Environ Mgr II	1,286.96
		Environ Eng Associate	2,820.55			Environ Prog Spec IV	33.35
Pothal Era				Chignik Bay School		• •	
Bethel Era		Environ Prog Mgr I	163.36			Environ Prog Spec III	35.98
		Environ Prog Spec III	483.98	Chignik Norquest		Environ Prog Spec III	351.83
D-41-1 H4:1(4)		Environ Prog Spec III	543.25	Cinnahan Cuari		Environ Prog Spec III	110.30
Bethel Utilities	_	Environ Prog Spec III	35.98	Cinnabar Creek		Environ Engineer I	2,114.76
Bettles/Evansville	_	Environ Prog Spec III	237.62	C: 1 C 1 1E 1		Environ Prog Spec III	1,396.39
Big State Logistics		Environ Prog Spec III	64.01	Circle School Fuel		Environ Prog Spec I	327.96
D: 10		Environ Prog Spec III	122.30	<u> </u>		Environ Prog Spec III	953.63
Biotech Services	_	Environ Prog Spec III	631.09	Circle School Fuel		Environ Prog Spec III	314.80
Birch Creek Ranch		Environ Prog Spec III	1,408.53			Environ Prog Spec III	55.44
		Environ Prog Mgr I	87.06	City Of Kotzebue		Environ Prog Spec III	239.17
	187640	Environ Prog Spec IV	107.41	Clitheroe Center	187559	Environ Prog Spec III	35.43

## Fiscal Year 2007 & 2008 Personal Services Costs for Projects

						r t	scal Year 2007
			Amount				Amount
PROJECT NAME	PCN	Position	Charged to	PROJECT NAME	PCN	Position	Charged to
			Response			1 00111011	Response
Clida and Cantan	1075(2	Engine Pro Cura III	Fund	CS Administration	107407	Engine Pro Cura III	Fund
Clitheroe Center		Environ Prog Spec III	1,785.66	CS Administration		Environ Prog Spec III	2,996.19
Coastal Drilling 882		Environ Engineer I	143.76			Environ Prog Spec III	22,356.70
G 65 G 1 1: 1 . 1		Environ Prog Spec III	356.31			Environ Prog Spec III	93,645.88
Coffey Subdiv Lot 1		Environ Prog Spec III	3,109.96			Analyst/Programmer II	7,743.85
		Environ Prog Mgr I	69.40			Environ Prog Tech	35,559.77
Coffman Cove Power		Environ Prog Spec III	974.29			Environ Prog Spec III	43,970.06
Coldfoot Services		Environ Prog Spec III	476.08			Environ Prog Spec III	25,906.75
Columbus Distribution		Environ Prog Spec III	1,978.81			Analyst/Programmer IV	29,176.70
Conam Project		Environ Prog Mgr I	95.44			Environ Prog Mgr I	548.02
		Environ Prog Spec III	518.03			Environ Mgr II	3,651.57
Conoco North Slope		Environ Prog Mgr I	618.00			Environ Prog Spec III	234.96
	187719	Environ Prog Spec III	475.77		187559	Environ Prog Spec III	14,837.04
Cook Inlet Pipeline	187533	Environ Prog Spec III	141.41		187561	Environ Prog Mgr I	56,117.51
Cordova Electric/Eya	187559	Environ Prog Spec III	940.57		187563	Environ Prog Spec III	23,194.25
	187668	Environ Prog Spec IV	148.37		187564	Admin Clerk III	49,581.15
	187719	Environ Prog Spec III	657.45		187571	Environ Mgr II	102,101.61
Crooked Creek Mkec	187493	Environ Prog Spec III	1,984.91		187597	Environ Prog Spec I	27,671.23
Crystal Creek Lodge	187459	Environ Prog Spec III	944.48		187630	Accountant III	84,212.27
CS Administration		Admin Assistant	940.12			Environ Prog Spec III	10,730.72
	187048	Environ Prog Spec III	255.76			Environ Prog Spec IV	101,430.70
		Admin Clerk III	16,311.97			Environ Prog Spec IV	52,233.05
		Environ Prog Spec IV	1,577.09			Accounting Tech I	62,613.81
		Admin Clerk II	20,211.16			Environ Prog Spec IV	28,469.51
		Environ Prog Spec III	45,244.75			Environ Prog Spec III	12,412.27
		Environ Prog Spec III	30,958.46			Environ Prog Spec III	221.78
		Environ Mgr II	101,081.34			Environ Prog Spec III	20,911.05
		Environ Prog Spec I	17,971.06			Admin Clerk II	14,623.33
		Admin Clerk II	50,437.28		416016		1,066.11
						Admin Clerk II	· · · · · · · · · · · · · · · · · · ·
		Environ Prog Spec III	889.46			Admin Clerk II	1,702.32
		Environ Eng Associate	1,460.84				640.34
		Environ Prog Spec III	444.42	Cube Cove Logging Camp		Environ Prog Spec III	2,729.11
		Admin Clerk III	28,651.67	Curyung Native Village	_	Environ Prog Spec III	185.10
		Project Coordinator	46,210.90	Danger Bay Logging Camp		Environ Engineer I	47.94
		Environ Engineer I	68,642.66		_	Environ Prog Spec III	1,968.06
		Environ Prog Spec IV	25,068.81	Deadhorse Lease Tract		Environ Prog Spec III	613.03
		Environ Mgr III	108,705.60	Deadhorse Lease 34 & 39		Environ Prog Mgr I	47.36
		Environ Prog Spec III	36,121.10			Environ Prog Spec IV	40.29
	187408	Analyst/Progrmr IV	98,460.27		187719	Environ Prog Spec III	490.16
		Prog Coordinator		Delta Western Dutch		Environ Prog Mgr I	599.92
	187421	Environ Prog Mgr I	59,991.62	Delta Western Naknek		Environ Prog Spec III	178.50
	187424	Environ Prog Spec III	45,323.96	Delta Western Yakutat	187515	Environ Prog Spec III	1,059.14
	187425	Environ Prog Spec IV	36,550.73	Derry Maintenance Shop	187515	Environ Prog Spec III	1,919.83
		Environ Prog Mgr I	66,262.82	DH Power Plant	187550	Environ Prog Mgr I	2,497.09
	187432	Admin Clerk III	28,578.68		187640	Environ Prog Spec IV	148.71
		Environ Eng Associate	52,260.06	Dillingham Downtown		Environ Prog Spec III	178.54
		Admin Clerk II	18,023.51	Dimond Courthouse	_	Environ Prog Spec III	2,619.29
		Environ Prog Spec III	723.05	Diversified Storage		Environ Prog Spec III	109.62
		Environ Prog Spec IV	13,187.36	DOI/BLM Admin Support	_	Environ Prog Mgr I	532.47
		Environ Prog Spec III	58,281.10			Environ Prog Tech	20.36
		Environ Prog Mgr I	5,780.98			Environ Mgr II	395.63
		Environ Prog Spec III	30,483.91			Environ Prog Spec IV	1,256.74
		Environ Eng Associate	28,536.90	DOI/NPS Admin Support		Environ Prog Spec IV	501.39
CS Administration		Environ Prog Spec III	11,769.84	DOWN 5 Aumin Support		Environ Prog Spec III	871.78
Co Auministration		- ·					
		Environ Prog Spec III	21,228.55			Environ Prog Mgr I	1,926.28 241.93
		Publications Spec II	25,078.67			Environ Prog Tech	
	18/496	Admin Clerk III	19,678.52		18/336	Environ Mgr II	346.99

## Fiscal Year 2007 & 2008 Personal Services Costs for Projects

						Fis	cal Year 2007
PROJECT NAME	PCN	Position	Amount Charged to Response Fund	PROJECT NAME	PCN	Position	Amount Charged to Response Fund
DOI/NPS Admin Support	187640	Environ Prog Spec IV	165.24	Fairbanks Ts Block 2	187493	Environ Prog Spec III	4,558.31
		Environ Prog Spec IV	127.54			Environ Prog Spec III	1,821.42
DOT Maintenance Yard	_	Environ Prog Spec III	2,099.60			Environ Prog Spec III	3,253.01
		Environ Prog Spec IV	240.57			Environ Prog Spec II	505.30
		Environ Prog Spec III	617.64			Environ Prog Spec II	669.04
Dowell Schlumberger		Environ Prog Mgr I	47.68			Environ Prog Spec III	410.72
		Environ Prog Spec III	459.77			Environ Prog Mgr I	2,079.30
Downtown Gas		Environ Prog Spec I	512.67		187533	Environ Prog Spec III	2,027.88
		Environ Prog Spec III	86.06			Environ Prog Mgr I	1,917.69
Doyle's Fuel Storage	187459	Environ Prog Spec III	158.18			Environ Prog Spec III	3,261.89
Doyon Properties	187486	Environ Prog Spec III	286.49		187568	Environ Engineer Ii	46,266.26
Drift River Terminal	187379	Environ Engineer I	447.13		187570	Environ Prog Spec III	1,154.78
	187459	Environ Prog Spec III	1,167.59		187571	Environ Mgr II	490.01
DS 6 Well 15	187347	Environ Prog Spec III	2,888.95		187578	Environ Prog Spec III	70.11
	187573	Environ Prog Spec III	456.79		187655	Environ Mgr IIi	519.86
E & L Automotive 911	187515	Environ Prog Spec III	39.22		187668	Environ Prog Spec IV	1,270.39
EAFB General Complia	187444	Environ Prog Spec III	1,685.43		187682	Environ Prog Spec III	442.92
	187460	Environ Prog Mgr I	837.85		187691	Environ Eng Associate II	696.70
	187497	Environ Prog Spec III	89.41		187717	Environ Prog Mgr I	1,263.31
	187529	Environ Prog Tech	85.89		187719	Environ Prog Spec III	1,712.82
Eagle River Shopping	187563	Environ Prog Spec III	1,277.13		187795	Tech Eng II / Architect II	32,669.27
	187571	Environ Mgr II	277.16	Fairview Manor Apts	187571	Environ Mgr II	668.52
Eareckson Afs	187086	Environ Prog Spec III	200.45	FIA Airport Hydrant	187486	Environ Prog Spec III	1,726.39
East Front St Nome	187265	Environ Prog Spec I	570.79	FIA Bl3 Lt12 Saupe	187191	Environ Prog Spec III	254.75
Eastwind Construction	187401	Environ Prog Spec III	7,129.03		187486	Environ Prog Spec III	579.46
	187561	Environ Prog Mgr I	216.61	FIA-AK Air Cargo Gse	187486	Environ Prog Spec III	722.59
Egegik Cannery	187682	Environ Prog Spec III	299.04		187709	Environ Prog Spec III	55.44
Egegik L & P	187563	Environ Prog Spec III	403.60	Flow Sta 2 Oil Transit Line	187080	Environ Prog Spec III	7,822.53
Egegik Spill	187640	Environ Prog Spec IV	166.10			Environ Prog Spec III	3,015.95
Eklutna Nalemp	187557	Environ Prog Spec III	412.59		187138	Admin Clerk II	357.98
Ekuk Former School	187379	Environ Engineer I	90.34		187161	Environ Mgr IIi	1,451.95
	187533	Environ Prog Spec III	616.64		187319	Admin Clerk III	788.02
Elim School	187719	Environ Prog Spec III	173.02		187400	Environ Prog Spec II	3,358.44
Engine & Gear 912112	187401	Environ Prog Spec III	888.98		187427	Environ Prog Spec IV	242.35
Era Yakutat	187515	Environ Prog Spec III	1,777.86		187568	Environ Engineer Ii	3,148.77
Erin Drive Heating Oil	187191	Environ Prog Spec III	257.33		187573	Environ Prog Spec III	1,538.22
Eskimo Creek Seep	187561	Environ Prog Mgr I	776.64		187575	Environ Prog Spec III	1,088.31
Etolin Heights (Wrangell)	187515	Environ Prog Spec III	567.45		187579	Environ Prog Mgr I	9,217.96
Exxonmobile Pt Stork	187421	Environ Prog Mgr I	39.44		187580	Environ Prog Spec III	4,446.44
Fairbanks Ts Block 2	187001	Division Director	742.69		187591	Environ Prog Spec IV	601.49
	187057	Environ Prog Spec III	7,359.66		187655	Environ Mgr III	927.15
	187178	Admin Clerk III	166.03		187659	Information Officer III	1,467.71
	187191	Environ Prog Spec III	2,575.88		187717	Environ Mgr III	5,183.68
	187265	Environ Prog Spec I	2,030.55		187725	Environ Prog Spec IV	1,803.83
	187298	Environ Prog Spec III	161.79	Former Coliseum Theater	187426	Environ Prog Mgr I	304.12
	187321	Environ Prog Spec III	1,339.08	Former Mapco Lot 5 Bl10	187191	Environ Prog Spec III	181.20
	187379	Environ Engineer I	200.15		187486	Environ Prog Spec III	28.78
	187383	Environ Prog Mgr I	666.15	Former Pioneer Trail		Environ Prog Spec III	246.51
	187401	Environ Prog Spec III	4,898.85	Former Willow Cache		Environ Prog Mgr I	69.39
	187421	Environ Prog Mgr I	832.67	Ft. Raymond Substation	187533	Environ Prog Spec III	1,297.96
	187424	Environ Prog Spec III	5,202.30	Ft. Wainwright Compliance	187298	Environ Prog Spec III	4,053.15
		Environ Prog Spec III	905.20			Environ Prog Mgr I	181.22
	187460	Environ Prog Mgr I	430.26	Ft. Yukon School	187191	Environ Prog Spec III	437.53
	187482	Environ Prog Spec II	1,340.79	Ft. Yukon Water Supply		Environ Prog Spec I	110.05
	187486	Environ Prog Spec III	2,168.54	Forward Pad 89369018	187668	Environ Prog Spec IV	78.81
	187491	Environ Prog Spec III	2,362.45	Fountainhead Development	187265	Environ Prog Spec I	841.14

# Fiscal Year 2007 & 2008 Personal Services Costs for Projects Fiscal Year 2007

						F	iscal Year 2007
PROJECT NAME	PCN	Position	Amount Charged to Response Fund	PROJECT NAME	PCN	Position	Amount Charged to Response Fund
Fox Mill Processing	187191	Environ Prog Spec III	1,506.92	Homer Bridge Creek	187379	Environ Engineer I	427.44
		Environ Prog Spec IV	94.47			Environ Prog Mgr I	95.38
		Environ Prog Spec IV	413.19			Environ Prog Spec III	484.04
Frmr Salvation Army		Environ Prog Spec III	100.32	Hughes Tank Farm	_	Environ Prog Spec III	66.15
		Environ Prog Mgr I	21.78			Environ Prog Spec III	64.31
Frosty Fuel		Environ Prog Mgr I	47.78	Icicle Seafoods		Environ Prog Spec III	5,964.08
		Environ Prog Spec III	157.20	Iliamna Drum-Nalemp		Environ Prog Spec III	512.49
	187719	Environ Prog Spec III	276.84	Independence Mine	187491	Environ Prog Spec III	976.25
Ft Greely Compliance		Environ Prog Mgr I	250.51	Independent Lumber	_	Environ Prog Spec III	592.48
		Admin Clerk III	800.11	Indian Health Gambel		Environ Prog Spec I	86.42
FV Royal Flush	187515	Environ Prog Spec III	59.22			Environ Prog Spec III	1,013.62
Gaffney St Area Wide	187117	Environ Prog Spec IV	1,040.88		187460	Environ Prog Mgr I	180.15
	187377	Project Coordinator	3,387.27	Jef Josef Residence	187379	Environ Engineer I	95.81
	187425	Environ Prog Spec IV	40.41		187459	Environ Prog Spec III	575.77
	187438	Environ Eng Associate	22,534.68		187533	Environ Prog Spec III	218.53
	187541	Environ Prog Spec III	1,047.23		187590	Environ Prog Spec II	748.15
		Environ Prog Mgr I	21.78	Jewel Lake Cleaners		Environ Prog Spec III	638.95
	187571	Environ Mgr II	542.80			Environ Prog Mgr I	1,996.21
	187640	Environ Prog Spec IV	74.66	Jim River Dot Dalton	187486	Environ Prog Spec III	1,478.86
Gambell Presbyterian		Environ Prog Spec I	148.37		187559	Environ Prog Spec III	190.45
Gambell Village Tank	187265	Environ Prog Spec I	1,002.61	John Locke Residence	187559	Environ Prog Spec III	971.23
	187668	Environ Prog Spec IV	45.27		187668	Environ Prog Spec IV	235.83
GC-2 Oil Transit Line	187319	Admin Clerk III	1,171.76	Johnson's House Old	187191	Environ Prog Spec III	73.51
	187573	Environ Prog Spec III	557.26	Juneau Sob Hot		Environ Prog Spec III	1,244.77
GC-2 Oil Transit Line	187575	Environ Prog Spec III	155.46	Juno Airport Fueling		Environ Prog Spec III	1,260.03
	187579	Environ Prog Mgr I	1,755.75	Justice Residence Hh	187533	Environ Prog Spec III	419.75
	187580	Environ Prog Spec III	3,575.29	Kaktovik Kick Pad	187265	Environ Prog Spec I	536.30
	187602	Environ Prog Spec III	170.07	Kaktovik Power Plant	187265	Environ Prog Spec I	766.29
	187625	Admin Clerk II	273.17		187491	Environ Prog Spec III	23.96
GC-2 Pig Launch Meoh	187080	Environ Prog Spec III	2,779.01	Kaltag School	187265	Environ Prog Spec I	811.92
Glacier Gardens	187515	Environ Prog Spec III	460.06		187486	Environ Prog Spec III	172.68
Gold Hill Liquor And	187169	Environ Prog Spec III	38.97		187491	Environ Prog Spec III	151.65
Gold Hill Liquor And	187515	Environ Prog Spec III	428.71		187559	Environ Prog Spec III	117.98
Gold Hill Solid Wast	187191	Environ Prog Spec III	90.80	Kanakanek Hospital	187460	Environ Prog Mgr I	1,255.39
Goose Bay Nike Admin	187559	Environ Prog Spec III	500.72		187668	Environ Prog Spec IV	6,265.08
	187561	Environ Prog Mgr I	43.53	Katmai Lodge Spill	187379	Environ Engineer I	427.44
Grant Aviation Jet A	187493	Environ Prog Spec III	322.13	K-Bay Charters	187191	Environ Prog Spec III	778.54
Grant Mine Site	187486	Environ Prog Spec III	250.04	Kenai Gas Field Area	187459	Environ Prog Spec III	1,074.26
Gte Mcgrath	187563	Environ Prog Spec III	659.82	Kenai Maintenance Yd	187459	Environ Prog Spec III	547.27
Hageland St. Mary's	187493	Environ Prog Spec III	57.36	Ketchikan Aircraft Carrier	187578	Environ Prog Spec III	43.99
Hagwood Spill	187515	Environ Prog Spec III	76.51	Kincaid Estates	187424	Environ Prog Spec III	322.94
Haidaway Lodge	187169	Environ Prog Spec III	77.96	King Cove Peter Pan	187563	Environ Prog Spec III	445.66
Haines Borough School	187682	Environ Prog Spec III	33.80	King Salmon Adf&G	187559	Environ Prog Spec III	91.90
Haines Sawmill	187515	Environ Prog Spec III	2,245.97	King Salmon Airport	187086	Environ Prog Spec III	306.78
	187640	Environ Prog Spec IV	41.30	Kipnuk Bulk Tank Farm	187057	Environ Prog Spec III	4,521.17
Haines Tank Farm	187515	Environ Prog Spec III	292.38		187075	Environ Prog Spec III	3,483.64
Haliburton 36th	187401	Environ Prog Spec III	410.42		187377	Project Coordinator	204.43
Haliburton	187459	Environ Prog Spec III	210.93		187482	Environ Prog Spec II	1,025.97
HEA Seldovia Power	187459	Environ Prog Spec III	141.23		187493	Environ Prog Spec III	106.18
Henson Subdivision	187191	Environ Prog Spec III	391.35		187607	Environ Prog Spec IV	590.48
Hoadley Creek Unknown	187578	Environ Prog Spec III	43.97	Klawock City Shop	187515	Environ Prog Spec III	621.05
Hobart Bay Logging	187515	Environ Prog Spec III	1,033.52	Klawock Heenya Canne	187169	Environ Prog Spec III	38.97
Holcomb Property		Environ Prog Spec IV	701.88		187515	Environ Prog Spec III	428.76
	187424	Environ Prog Spec III	3,155.89	Klawock Island		Environ Prog Spec III	38.99
	187561	Environ Prog Mgr I	2,023.15		187426	Environ Prog Mgr I	100.68
1	187640	Environ Prog Spec IV	124.68	Kodiak Y Intersection	187379	Environ Engineer I	1,721.66

## Fiscal Year 2007 & 2008 Personal Services Costs for Projects

						Fl	scal Year 2007
PROJECT NAME	PCN	Position	Amount Charged to Response Fund	PROJECT NAME	PCN	Position	Amount Charged to Response Fund
Kotzebue, 1004 Otter	187265	Environ Prog Spec I	444.45	Mapco POA	187668	Environ Prog Spec IV	227.02
		Environ Prog Spec III	160.80	Mapco Refinery	187117	Environ Prog Spec IV	31.54
Kotzebue, 698 Otter		Environ Prog Spec I	410.93			Environ Eng Associate	2,048.88
		Environ Prog Spec III	96.51	Marathon East		Environ Prog Spec III	210.89
Koyukuk School		Environ Prog Spec I	189.21	Marathon Granite POA		Environ Engineer I	1,233.38
KPC Clean Up Activity		Environ Prog Spec III	273.09			Environ Prog Spec III	2,695.10
		Environ Prog Mgr I	92.79	Mark Air Bankruptcy		Environ Prog Mgr I	472.79
Ketchikan General Hospital		Environ Prog Spec III	194.94			Environ Prog Spec III	1,835.52
		Environ Prog Spec III	640.19	Mark Air Dillingham		Environ Prog Spec III	2,355.28
Kulis ANG Fire Rescue		Environ Prog Spec III	208.85	Mark Air Kodiak		Environ Engineer I	53.45
Kuparuk 2F Pipeline		Environ Prog Spec III	955.79	111111111111111111111111111111111111111		Environ Prog Spec III	711.49
Kuskokwim Inn & Rest.		Environ Prog Spec III	167.14			Environ Prog Spec IV	216.34
Kuspuk School Distribution		Environ Prog Spec III	5,470.74	Markair King Salmon		Environ Prog Mgr I	78.22
L and L Mobile Home	_	Environ Prog Spec III	2,092.29	Warkan King Samon		Environ Prog Spec III	2,460.93
L and L Woone Home		Environ Prog Mgr I	138.82			Environ Prog Spec IV	1,025.96
Lab Flying Service		Environ Prog Spec III	441.36	Marshall School W/S		Environ Prog Spec III	39.34
		Environ Prog Spec III	223.28	Matanuska Maid		Environ Engineer I	333.88
Lazy Mountain Trailer		U 1		Watanuska Walu			
Little Red Services		Environ Mgr II	217.91	Manall Dunananta		Environ Prog Spec III	1,252.50
Little Red Services		Environ Prog Mgr I	47.68	Mccall Property		Environ Eng Associate	43.57
T D 10 0 0		Environ Prog Spec III	133.08	Mcgahan Well Sample		Environ Engineer I	633.78
Lore Road Park & Stop		Environ Prog Spec III	870.30			Environ Prog Spec III	472.93
Lorien's Trail		Environ Prog Spec III	290.38	Meadow Creek Lot 7		Environ Prog Spec III	644.54
		Environ Prog Spec III	244.92	Mendenhall Wtp Fuel		Environ Prog Mgr I	50.67
Lower Kuskokwim School		Environ Prog Spec III	340.88	Mentasta Village		Environ Prog Spec I	216.70
		Environ Prog Spec III	100.72			Environ Prog Spec III	271.90
Lust State Owned Site		Environ Engineer I	3,782.92	Middle Ground Shoals	187459	Environ Prog Spec III	69.95
	187438	Environ Eng Associate	342.71	Mikes Towing & Auto	187563	Environ Prog Spec III	235.54
	187459	Environ Prog Spec III	7,462.77	Mile 1.5 Nash Road		Environ Engineer I	267.18
	187486	Environ Prog Spec III	5,013.80	Mile 212.7 Richardson	187265	Environ Prog Spec I	173.19
	187491	Environ Prog Spec III	544.43	Miller Properties	187401	Environ Prog Spec III	7,202.32
	187515	Environ Prog Spec III	2,279.58		187561	Environ Prog Mgr I	198.92
	187563	Environ Prog Spec III	941.89	Minto	187075	Environ Prog Spec III	97.33
M & M Ent - Airport	187561	Environ Prog Mgr I	275.41		187191	Environ Prog Spec III	633.56
M & M Ent. Wyoming Dr.	187425	Environ Prog Spec IV	30.59		187486	Environ Prog Spec III	863.25
	187541	Environ Prog Spec III	256.11			Environ Prog Spec III	246.99
	187561	Environ Prog Mgr I	11,617.41	ML&P 2		Environ Prog Spec III	1,635.27
		Environ Mgr II	92.38	MOA Bering St. Maint.		Environ Prog Spec III	83.81
		Environ Prog Spec IV	67.90	MOA City Hall-Hill		Environ Prog Spec III	41.54
M Trading Unocal		Environ Prog Spec III	2,185.09			Environ Eng Associate	207.52
M/V Cougar Ace		Environ Prog Spec III	4,953.96	MOA Porcupine Pit		Environ Prog Spec III	61.25
M/V Cougar Ace		Environ Mgr IIi	702.58	man recupine ra		Environ Prog Spec III	849.06
Wir v Cougai rice		Environ Prog Tech	448.62	Moe Property		Environ Prog Mgr I	50.70
		Environ Prog Mgr I	1,179.39	Moose Creek Rd		Environ Engineer I	155.39
		Environ Prog Spec II	328.14	Woose Creek Ru		Environ Prog Spec III	87.40
		Environ Prog Spec IV	5,525.56	Mork Property		Environ Prog Mgr I	336.72
		- 1					1
		Environ Prog Spec IV	4,159.12	Mountain Top Mine		Environ Engineer I	636.80
MATCILIA		Environ Prog Spec III	2,106.57	M		Environ Prog Spec III	2,024.77
M/V Selendang Ayu		Environ Prog Spec III	79.97	Mountain Village Wat er		Environ Prog Spec III	6,751.27
N. 1. T.		Environ Prog Spec III	264.46	Mt Edgecumbe School		Environ Prog Spec III	209.48
Madcap Lane		Environ Prog Spec III	246.32	Mt View/N Bliss St		Environ Prog Spec III	5,438.47
Magnum Marine Of Ak		Environ Prog Spec III	17.49	Mtn Village Well #75		Environ Prog Spec III	263.09
		Environ Prog Mgr I	435.43	N. Boundary KPLGas Opc		Environ Prog Spec III	1,020.34
Manley Hot Springs		Environ Prog Spec III	3,707.16	Naha Bay Cannery		Environ Prog Spec III	748.18
		Environ Prog Spec IV	91.81	Natzuhini Maint Shop		Environ Prog Spec III	153.03
		Environ Prog Spec III	37.43	Newhalen Bulk Fuel		Environ Prog Spec III	900.56
	187571	Environ Mgr II	1,620.30	Nikiski Airstrip 892	187459	Environ Prog Spec III	149.85

## Fiscal Year 2007 & 2008 Personal Services Costs for Projects

		1				Fl	scal Year 2007
PROJECT NAME	PCN	Position	Amount Charged to Response Fund	PROJECT NAME	PCN	Position	Amount Charged to Response Fund
Nikolski Powerhouse	187557	Environ Prog Spec III	563.98	Pioner Service Station	187347	Environ Prog Spec III	4,622.96
Ninilchik Wilhelmi		Environ Prog Spec II	561.14			Environ Prog Spec IV	208.46
Nixon Fork Mine Used		Environ Prog Spec III	814.05			Environ Prog Spec III	13,400.29
Nome Elem School		Environ Prog Spec III	166.68			Environ Prog Spec III	160.65
Nome Steadman Field		Environ Prog Spec III	172.38			Environ Prog Spec III	15,073.66
Nome Tank Farm Crowl		Environ Prog Spec III	2,946.68			Environ Prog Mgr I	839.07
		Environ Prog Spec III	327.62		187580	Environ Prog Spec III	4,283.58
		Environ Prog Tech	482.80			Environ Prog Spec IV	138.45
		Environ Prog Mgr I	336.79			Environ Prog Spec III	508.32
Nondalton City	_	Environ Prog Spec III	245.39			Environ Prog Spec III	66.24
Norcon Inc King St.		Environ Prog Mgr I	2,355.29	Platinum Mine		Environ Prog Spec III	530.86
Nordale Elementary School		Environ Prog Spec III	2,194.37	Point Barrow Pow-M	_	Environ Prog Spec III	611.02
		Environ Prog Spec III	33.00	Poker Flats Heat		Environ Prog Spec I	387.16
North Pole Elementary		Environ Prog Spec III	72.91			Environ Prog Spec III	736.54
Northern Dynasty		Environ Prog Spec III	275.07	Polar Equip. Ocean		Environ Prog Spec III	209.85
Northstar Adjudication		Environ Prog Spec III	148.06	Pool Arctic Alaska	_	Environ Eng Associate	573.79
NPS Stampede Mines		Environ Prog Spec IV	111.01	1 601 / Hette / Haska		Environ Prog Mgr I	103.82
NRDA Issus/Selendang		Environ Prog Spec III	131.99	Port Bailey Cannery		Environ Engineer I	56.15
INCDA issus/Sciendarig		Environ Prog Spec III	2,004.15	of Baney Camery		Environ Prog Spec III	263.22
Nulla avile Hatal V atmibus		U 1	739.43	Port Graham El/High	_		326.16
Nullagvik Hotel Kotzubue		Environ Prog Spec I		,		Environ Prog Spec III	
		Environ Prog Spec III	36.44	Portage Creek Council		Environ Prog Spec III	97.14
N. D. 1377 '11		Environ Prog Spec III	43.48	Prescott Equipment		Environ Prog Spec IV	117.73
Nye Ford Wasilla		Environ Prog Spec III	42.34	2 1 7 1 17 14/4		Environ Prog Mgr I	1,845.07
		Environ Eng Associate	539.45	Pruhs Indust Lot 1#4		Environ Prog Spec IV	31.52
		Environ Prog Mgr I	77.65			Environ Prog Spec I	59.62
Oklahoma Range		Environ Prog Spec III	29.78		_	Environ Prog Spec III	541.63
Oliktok Pt Dew Maint.		Environ Prog Spec III	652.56	Pt Lay Cull School		Environ Prog Spec I	211.43
		Environ Prog Spec III	37.53	Pt Lay Tank Farm	_	Environ Prog Spec I	220.06
Palmer Cor Butler		Environ Prog Mgr I	78.22	Rainbow Service Station		Environ Prog Spec III	106.03
		Environ Prog Spec III	2,641.70	Red Devil Corp	_	Environ Prog Spec III	36.28
Palmer Correctional		Environ Prog Tech	60.91	Red Devil Mine		Environ Prog Spec III	281.21
Palmer Gravel Pit		Environ Prog Spec III	1,727.16	Red Dog Mine Dust		Project Coordinator	85.44
Paul Stewart		Environ Engineer I	979.42			Environ Prog Spec IV	1,434.02
	187491	Environ Prog Spec III	599.26			Environ Prog Mgr I	4,454.46
Pedro Bay Dena'ina	187559	Environ Prog Spec III	197.82	Res - 4886 Drake Street	187191	Environ Prog Spec III	36.76
Peger Road Maintenance	187117	Environ Prog Spec IV	63.09			Environ Prog Spec III	291.58
	187379	Environ Engineer I	53.45	Res 2837 Horseshoe	187265	Environ Prog Spec I	71.87
	187438	Environ Eng Associate	7,622.16		187491	Environ Prog Spec III	65.23
	187491	Environ Prog Spec III	780.51	Res 6295 Steese Hwy	187191	Environ Prog Spec III	45.41
	187529	Environ Prog Tech	234.08	Res 7139 Old Richard	187265	Environ Prog Spec I	211.46
	187571	Environ Mgr II	435.35	Res-Gold Mine Trail	187486	Environ Prog Spec III	227.44
Penair Hanger	187459	Environ Prog Spec III	144.23	Residence 3102 W 29th	187475	Environ Eng Associate	631.76
Peters Creek/Sandens		Environ Prog Mgr I	103.55	Residence-Manley Street		Environ Prog Spec III	109.27
Petroleum Sales		Environ Prog Spec III	601.52	Rf Wrangell Byford		Environ Prog Mgr I	42.43
Phillps Lng Plnt2002		Environ Prog Spec III	149.78	Rigtenders Dock	_	Environ Prog Spec III	520.12
Phoenix Truck Stop		Environ Prog Spec III	2,119.66	River Terrace Laundromat	_	Admin Clerk II	138.15
		Environ Prog Mgr I	87.09			Admin Clerk II	138.48
PHS Tanana Hospital		Environ Prog Spec I	834.71	Robe River Wellhouse		Environ Prog Spec III	353.44
Tunniu Hoopiui		Environ Prog Mgr I	1,754.55	Sand Lake Cleaners		Environ Eng Associate	1,521.25
		Environ Prog Spec IV	2,396.90	Zano Cionnello		Environ Prog Mgr I	337.10
Pioner Service Station		Environ Prog Spec III	850.32			Environ Mgr II	146.78
1 ioner bervice biation		Environ Prog Spec III	229.14	Saupe Enterprises	_	Environ Prog Spec III	992.74
		Environ Mgr IIi	900.48	Saupe Enterprises		Environ Prog Spec III	465.22
			+	Cayaanga Nativa Ctana		<b>V</b> 1	
		Environ Prog Spec III	465.29	Savoonga Native Store		Environ Prog Spec I	118.50
		Environ Prog Mgr I	1,270.55	Seekins Ford Injection	_	Environ Eng Associate	147.17
	18/319	Admin Clerk III	137.41	Shady Nook Subdivision	18/561	Environ Prog Mgr I	834.91

## Fiscal Year 2007 & 2008 Personal Services Costs for Projects

							scal Year 2007
			Amount				Amount
PROJECT NAME	PCN	Position	Charged to	PROJECT NAME	PCN	Position	Charged to
			Response Fund				Response Fund
Shageluk Avec Drums	187515	Environ Prog Spec III	187.46	Thane Road	187561	Environ Prog Mgr I	102.88
Shageluk Bulk Tank		Environ Prog Spec II	83.59	Thane Road		Environ Mgr II	709.38
Sheep Island		Environ Prog Spec III	69.97	Thunder Mtn Trailer Pk.36		Environ Prog Spec III	1,879.49
Sheprd Valley Church		U 1				U 1	
		Environ Prog Spec III	122.32	Togiak Fisheries		Environ Engineer I	45.22
Shungnak Store Avec		Environ Prog Spec III	34.30			Environ Prog Spec III	10,780.86
Signature #1 Poa		Environ Prog Spec III	9,454.00			Environ Prog Spec IV	1,434.08
S		Environ Prog Spec IV	132.25	T. 1. D. 02251110	_	Environ Prog Spec IV	73.64
Signature Pipelines		Environ Eng Associate	1,120.52	Toksook Bay 92251149	_	Environ Engineer I	526.05
Sitka Airport ADOT&PF&PF		Environ Prog Spec III	213.28			Environ Prog Spec III	1,073.70
Sitka Municipal Incinerator		Environ Prog Mgr I	297.07	Totem Trailer Town	1	Environ Prog Spec III	466.23
Sitka Tank Farm		Environ Prog Mgr I	84.88	Tract A Chester		Environ Prog Spec III	174.53
Sitka Trust Land 4a		Environ Prog Spec III	709.91	Trail Ridge Drill	_	Environ Prog Spec III	84.89
Skagway (Nahku) Ore		Environ Prog Mgr I	50.34	Treadwell Mine Compl		Environ Prog Spec III	628.64
		Environ Prog Spec III	5,696.05	Tustumena Elementary		Environ Engineer I	223.16
		Environ Prog Spec IV	166.63		187459	Environ Prog Spec III	696.98
Soda Bay Log Camp	187515	Environ Prog Spec III	274.59	Twin Hills	187459	Environ Prog Spec III	139.88
Soldotna ADOT&PF&PF	187533	Environ Prog Spec III	175.95	Tyonek Staging Area	187459	Environ Prog Spec III	71.97
Sophie's Floor Drain	187265	Environ Prog Spec I	40.04	Tyonek Timber Camp 2	187459	Environ Prog Spec III	35.98
	187491	Environ Prog Spec III	236.75	UAA Maps 882313016	187559	Environ Prog Spec III	36.78
Sourdough Fuel/Tanana		Environ Mgr II	95.76			Environ Prog Spec IV	148.35
South Peninsula Hospital		Environ Engineer I	234.05			Environ Prog Spec III	72.66
Southpark Mobile Home	187401	Environ Prog Spec III	146.60	AF Bristol Bay Camp	_	Environ Prog Spec III	174.88
Spring Creek Correctional		Environ Engineer I	2,323.09	UAF Palmer Ag Exp St		Environ Prog Spec III	729.75
-F8		Environ Prog Spec III	131.12	Unalakleet Native Co.		Environ Prog Spec III	872.71
St Michael Airstrip		Environ Prog Spec III	90.98	Unocal Chemical		Environ Engineer I	676.53
St Paul Airport		Environ Prog Spec II	2,658.01	Chocar Chemicar		Environ Prog Spec III	6,421.40
Sterling Mp 95		Environ Engineer I	640.66	Unocal Granite Point		Environ Prog Spec III	176.76
Sterning tvip 33		Environ Prog Spec III	2,351.16	Unocal Petersburg	_	Environ Prog Mgr I	2,016.35
		Environ Prog Spec III	1,068.98	USCG Administration		Environ Prog Mgr I	68.73
Stevens Village School		Environ Prog Spec II	501.65	OSCO Administration		Environ Prog Tech	60.56
Stevens vinage school		U i					
		Environ Prog Spec III	37.40	H V-1:-1- C		Environ Prog Spec III	758.04
		Environ Prog Spec III	63.59	Useg Kodiak Support		Environ Prog Spec III	9,841.74
G Giv		Environ Prog Spec III	738.97	USCG SE Lighthouse		Environ Prog Tech	60.94
Suntrana Mine Site		Environ Prog Spec III	1,304.66			Environ Prog Spec III	7,432.56
Supply Septic Rb Pro		Environ Prog Spec III	482.96	USCG Sycamore Mooring		Environ Prog Spec III	69.95
Swanson Oil Field		Environ Prog Spec III	1,812.05	USR's Soil Treatment		Environ Engineer I	526.06
Takotna Sterling Landfill		Environ Prog Spec III	221.58	Utica Mine		Environ Prog Spec III	80.90
		Environ Prog Mgr I	194.48			Environ Prog Spec III	2,610.97
Talkeetna 3 Rivers		Environ Prog Spec III		Utica Mine		Environ Prog Mgr I	456.21
	187561	Environ Prog Mgr I	571.31		187668	Environ Prog Spec IV	90.50
Tcsa-Tuntutuliak	187379	Environ Engineer I	48.34	V/V Wild Horses	187075	Environ Prog Spec III	504.10
Tenakee Springs Tank	187515	Environ Prog Spec III	1,443.00		187355	Environ Prog Tech	136.71
Tesoro Old Bulk Fuel	187191	Environ Prog Spec III	380.03	Valley Motors Wasilla	187424	Environ Prog Spec III	17.33
	187486	Environ Prog Spec III	147.52		187561	Environ Prog Mgr I	1,344.55
		Environ Prog Spec III	55.44	Van Gas-Sub Propane	187191	Environ Prog Spec III	382.18
Tesoro Pl Spill Anchorage		Environ Prog Spec II	2,101.70	Veco Drilling Pad	187421	Environ Prog Mgr I	47.84
		Environ Prog Spec IV	1,174.23			Environ Prog Spec IV	120.87
		Environ Prog Spec III	583.93	Wabamun Lake Spill A	_	Environ Mgr IIi	2,038.49
Tesoro Poa		Environ Prog Mgr I	2,692.25	Wainwright HS Tank Farm		Environ Prog Spec I	147.16
		Environ Mgr II	54.46	Wainwright Tank Farm		Environ Prog Spec I	452.23
		Environ Prog Spec IV	41.60	Wainwright Washeteria		Environ Prog Spec I	367.19
		Environ Prog Spec IV	610.29	Waldo Arms Fuel		Environ Prog Spec I	59.32
		Environ Prog Spec III	4,092.63	Waldo Center Kodiak		Environ Engineer I	316.19
Tesoro Refinery 8723		• 1	·	waiuo Center Koulak			
		Environ Prog Spec III	499.46	Water St Formy Dankin a		Environ Prog Spec III	375.79
Thane Road		Environ Prog Mgr I	2,041.14	Water St Ferry Parking		Environ Prog Spec III	234.80
	18/515	Environ Prog Spec III	117.68	Westmark Hotel	18/191	Environ Prog Spec III	209.12

## Fiscal Year 2007 & 2008 Personal Services Costs for Projects

Fiscal Year 2007

PROJECT NAME	PCN	Position	Amount Charged to Response Fund	PROJECT NAME	PCN	Position	Amount Charged to Response Fund
Westours Bus Barn	187191	Environ Prog Spec III	1,491.19	Wrangell Institute	187640	Environ Prog Spec IV	198.86
	187571	Environ Mgr II	92.37		187682	Environ Prog Spec III	2,186.92
White Pass Yukon Yard	187426	Environ Prog Mgr I	610.63	Yakutat Airport 63	187515	Environ Prog Spec III	496.48
Whittney Loggin Shop	187075	Environ Prog Spec III	913.77	Yukon Flats Rural	187191	Environ Prog Spec III	36.78
Williams Airport FIA	187191	Environ Prog Spec III	327.44	Yute Air Ramp	187459	Environ Prog Spec III	174.85
	187486	Environ Prog Spec III	652.06	Z.J. Loussac Public	187424	Environ Prog Spec III	917.57
	187709	Environ Prog Spec III	55.44	Zipmart Stores	187377	Project Coordinator	213.51
Wilner's Texaco Bulk	187191	Environ Prog Spec III	901.72		187421	Environ Prog Mgr I	1,530.54
Wood River Lodge	187533	Environ Prog Spec III	44.08		187425	Environ Prog Spec IV	117.75
Worthington Ford	187265	Environ Prog Spec I	189.52		187559	Environ Prog Spec III	4,038.90
WP Skagway Tank Farm	187426	Environ Prog Mgr I	143.78		187571	Environ Mgr II	1,093.88
Wrangell Institute	187377	Project Coordinator	725.46		187640	Environ Prog Spec IV	83.12
	187460	Environ Prog Mgr I	358.88		187719	Environ Prog Spec III	878.64
	187556	Environ Mgr II	1,391.45				

						Fi	iscal Year 2008	
PROJECT NAME	PCN	Position	Amount Charged to Response Fund	PROJECT NAME	PCN	Position	Amount Charged to Response Fund	
02 Tesoro Old Blk Fairbanks	187191	Environ Prog Spec I	189.37	ADNR Fbx Div Of Forestry	187191	Environ Prog Spec I	73.95	
	187265	Environ Prog Spec I	206.94	ADOT&PF Fbx Int'l Airpt	187117	Environ Prog Spec IV	2.71	
1095 Brock Road	187347	Environ Prog Spec III	118.39		187191	Environ Prog Spec I	265.02	
11000 M. Loop Road Hhot	187161	Division Director	6.11			Environ Prog Spec I	419.06	
	187208	Environ Prog Mgr I	126.74		187438	Env Eng Associate I	45.08	
	187321	Environ Prog Spec III	189.36	ADOT&PF&PF Equip Yard	187515	Environ Prog Spec III	81.02	
	187514	Environ Prog Spec I	402.56	Adrian Gray	187401	Environ Prog Spec III	6,578.58	
1425 Ismilov Home Owner	187379	Environ Engineer I	230.84	Afognak Coastal Site	187357	Environ Prog Spec III	2,214.21	
1635 Fritz Cove Rd	187321	Environ Prog Spec III	299.73	Agen's Auto/Arcs	187401	Environ Prog Spec III	672.71	
1974 East Broadway		Environ Prog Spec III	2266.94	AHFC Prop Eyak Manor	187379	Environ Engineer I	774.26	
229 3rd Street	187476	Environ Prog Spec III	135.16	AHFC Spruce Park #5	187491	Environ Prog Spec I	143.65	
239 Ina Street, Heat	187191	Environ Prog Spec I	60.76	AIA Long Term Parking	187563	Environ Prog Spec III	1,048.46	
382 S Franklin St	187515	Environ Prog Spec III	126.17	Air North (Ben Lomon)	187117	Environ Prog Spec IV	62.68	
6 Mile Groundwater M	187117	Environ Prog Spec IV	456.46		187438	Env Eng Associate I	1,058.65	
	187438	Env Eng Associate I	137.37	AK Com Store Emmonak	187493	Environ Prog Spec III	168.72	
6 Mile Truck Stop	187117	Environ Prog Spec IV	20.74	AK Comm Prop-Kotlik	187719	Environ Prog Spec III	77.70	
	187438	Env Eng Associate I	348.85	AK Const & Engineering	187401	Environ Prog Spec III	1,044.03	
6727 Old Seward Hwy	187401	Environ Prog Spec III	895.76	AK Gold Snake River Prop.	187476	Environ Prog Spec III	38.18	
685 Indiana Ave-Hot	187191	Environ Prog Spec I	60.76	AK Liquor Store Hot	187515	Environ Prog Spec III	1,190.51	
6th & Cordova Office	187401	Environ Prog Spec III	9536.74	AK Metals Recycling	187401	Environ Prog Spec III	513.41	
72nd Lake Otis	187559	Environ Prog Spec I	123.73	AK Oil Sales Kenai	187459	Environ Prog Spec III	274.66	
821 E 1st Ave MOA	187421	Environ Prog Mgr I	108.03	AK Pacific University	187424	Environ Prog Spec III	3,032.63	
	187668	Environ Prog Spec IV	372.16		187561	Environ Prog Mgr I	47.42	
84th & Spruce	187401	Environ Prog Spec III	3531.01	AK Railroad Mi 263.4	187421	Environ Prog Mgr I	591.54	
904 Les Rogers Hhot	187117	Environ Prog Spec IV	3.61		187559	Environ Prog Spec I	130.14	
	187438	Env Eng Associate I	88.34		187668	Environ Prog Spec IV	311.00	
A&W Wholesale Co Inc	187476	Environ Prog Spec III	553.76		18N08013	Graduate Intern I	325.50	
Ac Stores: Bethel	187719	Environ Prog Spec III	141.51	AK Real Estate Park	187561	Environ Prog Mgr I	47.42	
Acres Kwik Trip		Environ Engineer I	243.84		187563	Environ Prog Spec III	4,679.38	
	187383	Environ Prog Mgr I	998.34	AK Trams Bunker Oil Cont.	187161	Division Director	22.56	
	187533	Environ Prog Spec III	1784.44		187208	Environ Prog Mgr I	454.52	
		Environ Prog Spec III	1493.17			Environ Prog Spec III	273.41	
ACS Well St. Warehouse	187476	Environ Prog Spec III	159.26		187578	Environ Prog Spec III	2,485.15	
ADNR Arctic Wilderne		Environ Prog Spec III	16.76	AK W Tank Rollover	_	Environ Mgr II	288.74	
ADNR Asphalt Ds	187191	Environ Prog Spec I	55.68	AK Air Ds Nome Arpt	187080	Environ Prog Spec III	3,453.72	

## Fiscal Year 2007 & 2008 Personal Services Costs for Projects

						1 13	cal Year 2008
PROJECT NAME	PCN	Position	Amount Charged to Response Fund	PROJECT NAME	PCN	Position	Amount Charged to Response Fund
Akiachak Gasoline	187719	Environ Prog Spec III	91.32	Baker Oil Tools - MS	18N08013	Graduate Intern I	18.13
Alaska Gold New Gold		Environ Prog Spec I	1.29	Bang Residence	187533	Environ Prog Spec III	70.42
	187476	Environ Prog Spec III	68.15	Baranof Elementary		Environ Prog Spec III	870.54
		Environ Prog Spec III	36.60	Barrow Drum Ravine		Environ Prog Spec III	536.72
Alaska Road Builders		Environ Prog Spec III	66.37	Barrow Gas Station	_	Environ Prog Spec I	0.68
Alaska Truck & Gear		Environ Prog Spec III	159.26			Environ Prog Spec IV	142.83
Alaska West Transportation		Environ Prog Spec III	80.17			Graduate Intern I	18.13
Alaskan Western Star		Environ Prog Spec III	196.76	Barrow UIC Block 19	187668	Environ Prog Spec IV	305.02
Alyeska Pipeline WID		Environ Prog Spec I	236.10	Bear Creek Apt Hot	_	Environ Prog Spec III	243.55
		Environ Prog Spec I	147.91	Beaver Creek Lact		Environ Prog Spec III	90.82
		Environ Prog Spec I	8,380.67	Beaver Creek Product		Environ Engineer I	71.17
		Environ Prog Spec III	90.69			Environ Prog Spec III	366.81
		Environ Prog Spec I	366.74	Belk Op-Marble Island		Environ Prog Spec III	255.34
		Environ Mgr II	559.66	Bentley Mall East Sattelite		Environ Prog Spec IV	332.18
		Environ Prog Spec III	13,921.63			Env Eng Associate I	165.19
Anchorage Public Work		Environ Prog Spec III	2,645.10	Bentley Trust Lot203		Env Eng Associate I	157.08
Anchorage School Dist.		Environ Prog Spec III	541.95	Bentley Trust Tax		Environ Prog Spec IV	745.54
Andrew Berg Home		Environ Prog Spec IV	157.98	Benney Trust Tux		Env Eng Associate I	420.74
Andrew Berg Home		Environ Prog Spec III	249.50	Big Hurrah		Environ Prog Spec III	113.77
Aniak Airport DOT SL		Environ Prog Mgr I	1,982.93	Big State Logistics		Environ Prog Spec III	35.98
Timak Timport BOT SE		Environ Mgr II	246.11	Dig State Engisties		Environ Mgr II	170.39
		Environ Prog Spec IV	41.37	Birch Creek Ranch		Environ Prog Spec III	1,739.19
Arco Beluga Field Pump		Environ Prog Spec III	1,095.43	Birch Creek Ranen		Environ Prog Mgr I	47.41
Arctic Village School		Environ Prog Spec II	37.89			Environ Prog Spec IV	136.65
Arctic Village School		Environ Prog Spec III	103.15	BLM Fire Service Kotzebue		Environ Prog Mgr I	0.00
		Environ Prog Spec IV	88.81	BEWITTE SELVICE ROIZEDUC		Environ Prog Spec II	0.00
Arness Septage Disposal		Environ Prog Spec III	66.37	BLM Kolmakof Mine	_	Environ Prog Spec III	(0.00)
ARRC Hazmat-Denali Pk		Environ Prog Spec II	479.20	BLW Kollilakoi Wille		Environ Prog Spec IV	0.00
ARRC Statewide		Environ Prog Mgr I	1,142.78			Environ Prog Mgr I	0.00
ARRC Statewide		Environ Prog Spec I	2,150.12	BLM Tanana Lt3 Frmr		Environ Prog Spec III	0.00
		Environ Prog Spec IV	942.61	BLM Ungalik Airstrip		Environ Prog Spec III	(0.00)
ASD West High School		Environ Prog Spec III	433.18	BLW Oligank Allsuip		Environ Prog Mgr I	(0.00)
ASIG Fka Signature #1 POA		Environ Prog Spec III	6,228.14	Bloom Enterprises	_	Environ Prog Spec III	80.61
AT&T Alascom (Rp, Pa)		Environ Prog Spec II	420.75	Boniface Riviera Terrace		Environ Prog Spec III	4,841.65
A1&1 Alascolli (Kp, Fa)		Environ Engineer I	1,398.75	BP-Phillips Charter		Environ Engineer Ii	59.73
		Environ Prog Spec III	1,772.22	BF-Fillings Charter		•	4,859.98
			90.71			Environ Prog Spec IV Environ Engineer Ii	2,097.67
		Environ Prog Spec III	48.03			- C	514.03
AT&T Alascom Fbk Whse		Environ Prog Spec IV	276.73			Environ Prog Spec III Environ Prog Mgr I	6,978.67
		Environ Prog Spec III					,
AT&T Alascom Pedro D		Environ Mgr II	96.23			Environ Prog Spec III	1,823.74
AT&T Ketchikan Relay		Environ Prog Spec III	1,747.85			Environ Prog Spec IV	98,480.97
AT&T Repeater Sites		Environ Prog Spec I	9.88	DDWA NI (I CI C')		Tech Eng Ii / Architect Ii	611.52
		Environ Engineer I	100.97	BPXA North Slope Site		Environ Prog Spec IV	41.81
		Environ Prog Spec III	272.07			Environ Prog Mgr I	6,517.61
		Environ Mgr II	958.11			Environ Prog Spec IV	238.42
A. 1.T. 1.D.		Environ Prog Spec III	49.99			Environ Prog Spec I	1,742.03
Atqasuk Tank Farm		Environ Prog Spec IV	82.40			Environ Prog Spec I	952.15
Aurora Motors/Fbks C		Environ Prog Spec IV	4.06			Environ Prog Spec IV	10,755.42
AMODII : A : 1		Env Eng Associate I	269.71			Environ Prog Spec III	19.01
AVCP Housing Aniak		Environ Prog Spec III	3,061.40	DDWA N. Cl. C		Graduate Intern I	570.07
AVEC Alakanuk Tank F		Environ Prog Spec III	201.62	BPXA N. Slope Sc		Environ Prog Spec IV	219.31
AVEC Kasigluk Generator		Environ Prog Spec III	579.81			Environ Prog Mgr I	37.02
B & B Truck & Auto		Environ Prog Spec III	38.18			Environ Prog Spec III	226.83
Bailey Power Plant		Environ Prog Spec III	469.86	Buckland Ka Ets		Environ Prog Spec III	483.72
Baker Oil Tools - Ms		Environ Prog Spec I	0.68			Environ Prog Spec III	10,712.29
	187668	Environ Prog Spec IV	350.63	Calder Bay Mining	187515	Environ Prog Spec III	860.64

## Fiscal Year 2007 & 2008 Personal Services Costs for Projects

						Fl	scal Year 2008
PROJECT NAME	PCN	Position	Amount Charged to Response Fund	PROJECT NAME	PCN	Position	Amount Charged to Response Fund
Camco Deadhorse	187559	Environ Prog Spec I	1.44	Conoco North Slope	187668	Environ Prog Spec IV	2,959.15
		Environ Prog Spec IV	354.32	•		Graduate Intern I	226.14
		Graduate Intern I	40.70	Construction Machinery	187438	Env Eng Associate I	36.25
Camp Lonely Landfill		Environ Prog Spec III	808.07	Contech/Culfabco		Environ Prog Spec III	268.45
cump zonery zumumi		Environ Prog Spec III	489.93	Cook Inlet Pipeline		Environ Engineer I	402.83
Caribou Corp Used Oil		Environ Prog Mgr I	51.69	Cook inter i speniio		Environ Prog Spec III	60.67
carroon corp osca on		Environ Prog Spec I	1.61	Copper Valley Electric		Environ Prog Spec IV	123.63
		Environ Prog Spec IV	379.15	Cordova Electric/EYA		Environ Prog Spec IV	41.37
		Graduate Intern I	45.27	Cotton Wood Hc		Environ Engineer I	381.01
Caribou Inn Ts-Dutch Harbor		Environ Prog Spec III	186.92	Craig's Anchor Point		Environ Engineer I	100.97
Carloou IIII 15-Dutch Harbor		Environ Prog Spec III	8,187.25	Crazy Horse Pad		Environ Prog Spec I	23.34
Carrs Foodland Hot		Environ Prog Spec III	59.35	Clazy Horse Fau		Environ Prog Spec IV	680.99
CBJ Eaglecrest		U i	189.43			Graduate Intern I	238.67
		Environ Prog Spec III		Charrier Distribution			
Centerpoint S/D		Environ Prog Spec III	486.39	Crowley Distribution		Environ Prog Spec III	2,139.42
Charcoal Island Usts		Environ Prog Spec III	375.87	Crowley Hooper Bay	_	Environ Prog Spec III	444.50
Charlie's Sport Shop	1	Environ Prog Spec III	24.07	Crowley Marine Servive		Environ Prog Spec I	161.65
Charter Appt Agency		Environ Mgr IIi	3,882.92			Environ Prog Spec IV	113.75
Chena Hot Springs Re		Environ Prog Spec III	120.59			Graduate Intern I	27.14
Chena Marina Subdiv		Environ Prog Spec I	73.95	Cube Cove Logging Ca		Environ Prog Spec III	4,606.52
Chenega Bay Cannery		Environ Prog Spec I	69.08		_	Environ Prog Mgr I	403.51
		Environ Prog Spec III	609.46	Cummins NW Inc. Serv. Ctr		Environ Prog Spec III	564.64
Chevak Co Corp Tank	187533	Environ Prog Spec III	24.33	D&G Express	187379	Environ Engineer I	1,201.56
Chevron ASRC Pipeline	187533	Environ Prog Spec III	1,075.78	Danger Bay Logging	187533	Environ Prog Spec III	959.03
Chevron Dutch Harbor	187550	Environ Prog Mgr I	2,173.08	Davis Block & Concrete	187590	Environ Prog Spec II	363.63
Chevron Kotzebue Bul	187476	Environ Prog Spec III	269.07	Deadhorse Lese 34&39	187559	Environ Prog Spec I	59.34
Chevron Poa	187421	Environ Prog Mgr I	801.56	Deeble HHO Spill	187424	Environ Prog Spec III	65.69
	187425	Environ Prog Spec IV	866.00	Delta Western Dutch	187550	Environ Prog Mgr I	493.98
	187559	Environ Prog Spec I	2.11	Delta Western Haines	187515	Environ Prog Spec III	518.49
		Environ Prog Spec IV	1,030.27	Delta Western Wrangell		Environ Prog Mgr I	394.72
	18N08013	Graduate Intern I	59.72	Delta Western Yakutat	187515	Environ Prog Spec III	2,162.56
Chevron Refinery	187421	Environ Prog Mgr I	85.49	Denali Wilderness Lodge		Environ Prog Spec III	90.65
		Environ Prog Spec III	3,341.42	Denny Properties		Environ Prog Spec III	38.18
		Environ Mgr II	266.65	DH Power Plant		Environ Prog Mgr I	2,740.88
Chevron Whitehills		Environ Prog Spec III	2,056.10	BIT TOWER THANK		Environ Prog Spec IV	117.14
Chignik Norquest Plant		Environ Prog Spec III	249.88	Dirt Burning	1	Environ Prog Spec III	117.43
Circle Of Love Hot		Environ Prog Spec IV	1,363.65	DOI/BLM Admin Support		Environ Prog Spec III	- 117.43
Chele of Love Hot		Env Eng Associate I	994.30	DOI/BEW Admin Support		Environ Prog Mgr I	0.00
Circle School Fuel Release	1	Environ Prog Spec I	151.83			Environ Prog Tech	0.00
Circle School Fuel Release		Environ Prog Spec I	46.79			Environ Mgr II	0.00
City Of Waterland		ŭ i					
City Of Kotzebue		Environ Prog Spec IV	35.11			Environ Prog Spec II	0.00
G + 1 B : 11: 002		Environ Prog Spec III	410.90			Environ Prog Spec IV	- (0.00)
Coastal Drilling 882		Environ Engineer I	769.38			Environ Prog Spec III	(0.00)
		Environ Prog Spec III	384.23	DOI/NPS Admin Support		Environ Prog Tech	101.13
Coffey Subdiv Lot 1		Environ Prog Spec III	22.11	Donald G. Harris		Environ Prog Spec III	162.02
Coffman Cove Road		Environ Prog Spec III	75.48	Donlin Crk Equip Yard		Environ Prog Spec III	29.45
		Environ Prog Spec III	4,115.56	Dowell Schlumberger		Environ Prog Mgr I	51.69
		Environ Mgr II	1,234.74			Environ Prog Spec III	454.32
	187640	Environ Prog Spec IV	53.83		187559	Environ Prog Spec I	2.62
Coldfoot Services		Environ Prog Spec I	84.30		187668	Environ Prog Spec IV	430.41
	187668	Environ Prog Spec IV	523.54		18N08013	Graduate Intern I	72.42
College Road Cleaner		Env Eng Associate I	482.80	Doyle's Fuel Storage	187533	Environ Prog Spec III	123.35
		Environ Mgr II	371.69	Doyon Properties	187191	Environ Prog Spec I	73.95
Columbus Distributing		Environ Prog Spec III	588.66	-		Environ Mgr II	170.43
Comm Prop-3230 Airport		Environ Prog Spec III	63.42	Drashner Homestead	_	Environ Prog Spec I	73.95
Conoco North Slope		Environ Prog Mgr I	1,289.23	Drift River Terminal	_	Environ Prog Spec III	658.02
			127.62	DS 16 Fl D Crude/Met		Admin clerk III	92.04
	10,007		127.02	10112 Clade/1110t	13/31/		72.04

## Fiscal Year 2007 & 2008 Personal Services Costs for Projects

						1	scal Year 2008
PROJECT NAME	PCN	Position	Amount Charged to Response Fund	PROJECT NAME	PCN	Position	Amount Charged to Response Fund
DS 16 Fl D Crude/Met	187347	Environ Prog Spec III	372.55	FNSB Transit Garage	187438	Env Eng Associate I	30.16
		Environ Prog Spec II	5,746.99		187476	Environ Prog Spec III	277.28
		Environ Prog Spec III	7,383.22	Former Sleepers		Environ Prog Spec III	136.42
E & L Automotive 911		Environ Prog Spec III	760.75	Former Tudor Laudromat		Env Eng Associate I	245.26
E Nome Harbor Upgrade		Environ Prog Spec III	203.31	Fort Wainwright Compliance		Environ Prog Spec III	538.87
		Environ Prog Mgr I	44.57	3 · · · ·		Environ Prog Spec III	217.94
EAFB General Compliance		Environ Prog Spec I	97.36	Forward Pad 89369018		Environ Prog Spec IV	339.84
		Environ Prog Spec III	3,130.26	Fountainhead UST Leak		Environ Prog Spec II	978.24
Earl Mitchell Farm		Environ Prog Spec I	52.97	Fox Mill Processing		Environ Prog Spec I	151.83
		Environ Prog Spec I	228.79	1 on 11111 1 100000111g		Environ Mgr II	930.13
East Front St Nome		Environ Prog Spec III	121.56			Environ Prog Spec IV	147.82
Eastwind Construction		Environ Prog Spec III	2,115.80	Frmr Salvation Army		Environ Prog Spec III	4,815.89
Egegik L & P		Environ Prog Spec III	376.17	Frontier Base Camp		Environ Prog Spec II	2.87
Eklutna Nalemp		Environ Prog Spec III	292.91	Frontier Base Camp		Graduate Intern I	81.41
Emmonak Fuel Oil Spill				Frosty Fuel		Environ Prog Spec III	49.84
Eni Rock Flour #2		Environ Prog Spec III Environ Prog Spec III	208.41 961.21	Flosty Fuel		Environ Prog Spec III	330.39
		Environ Prog Spec II		Et C1 C1:		<u>U 1</u>	
Erin Drive Heating Oil		υ 1	60.76	Ft Greely Compliance		Environ Prog Spec I	82.38
Eskimo Creek Seep		Environ Prog Mgr I	47.42			Environ Prog Mgr I	72.57
Exxonmobile Pt Stork		Environ Prog Spec I	(0.00)			Environ Prog Spec III	3,282.13
		Environ Prog Spec IV	97.93	Ft Wainwright Hemmet		Environ Prog Spec III	109.19
F/V Cape St Elias		Environ Prog Spec III	740.13	Gaffney St Area Wide		Environ Prog Spec IV	2,862.47
F/V Dolphin		Division Director	78.03			Project Coord	372.27
		Environ Prog Mgr I	1,565.82			Env Eng Associate I	2,917.35
		Environ Prog Spec III	1,621.57			Environ Prog Spec III	247.89
		Environ Prog Spec III	975.95		187571	Environ Mgr II	433.42
	187730	Environ Prog Spec III	0.00	Galena Airport Compliance	187460	Environ Prog Mgr I	1,035.59
F/V Miss Kristina Rollover	187578	Environ Prog Spec III	839.35	Galena High School	187476	Environ Prog Spec III	98.00
F/V Nordic Viking Grounding	187355	Environ Prog Tech	2,471.06	Galena Marine Header	187476	Environ Prog Spec III	93.28
	187509	Environ Health Off Iii	2,793.95	Gambell Nalemp	187357	Environ Prog Spec III	1,379.31
	187583	Environ Prog Spec III	4,116.93	Gc-2 Oil Transit Line	187161	Division Director	651.09
	187607	Environ Prog Spec IV	1,268.71		187575	Environ Prog Spec III	3,154.73
	187681	Environ Prog Spec III	7,730.88		187640	Environ Prog Spec IV	289.00
F/V Pegasus Sinking	187161	Division Director	90.72	Gc2 Tank 8511 Spill	187580	Environ Prog Spec III	2,312.84
	187208	Environ Prog Mgr I	1,818.03	General Electric	187533	Environ Prog Spec III	66.36
	187321	Environ Prog Spec III	2,379.33	Giant Tire	187476	Environ Prog Spec III	209.94
F/V Westward Grounding		Division Director	97.77	Girdwood Services	187563	Environ Prog Spec III	139.01
		Environ Prog Mgr I	1,960.71	Glacier Gardens AST		Environ Prog Spec III	157.92
		Environ Health Off Iii	242.03	Glacier Hwy #10655		Environ Prog Spec III	202.70
		Environ Prog Spec III	2,488.82	Goldbelt Ave Hot Spill		Environ Prog Spec III	410.30
		Environ Prog Spec I	59.51	Grant Aviation Jet A		Environ Prog Spec III	1,445.24
		Environ Prog Spec III	7,529.47	Grant Mine Site		Environ Prog Spec III	657.85
Fairmont Bay Mariculture		Environ Prog Mgr I	37.50	Great Bear Ford		Environ Engineer I	464.80
FDIC 40 Mi. Tetlin Junction		Environ Prog Spec I	135.33	Greens Construction		Environ Prog Spec III	121.67
FHR Sca		Environ Prog Spec III	505.60	Greer Tank Yard		Environ Prog Spec III	298.27
TTIK Sca		Environ Prog Mgr I	765.05	GTE Mcgrath		Environ Prog Spec III	32.66
EIA DI2 I +12 Souna E				Gre Megraui Gustavus Tank Farm			47.23
FIA Bl3 Lt12 Saupe E		Environ Prog Spec I	3.29	Gustavus Tank Falm		Environ Prog Mgr I	
		Environ Prog Spec III	440.38			Environ Prog Spec III	1,789.67
EIA Com II d		Environ Prog Spec III	90.69			Environ Mgr II	59.23
FIA -Cap Hot		Environ Prog Spec I	8.09	CVEA C. T. 1: DII		Environ Prog Spec III	1,636.45
The transport		Environ Prog Spec III	219.71	GVEA Gas Turbine Bld		Environ Prog Spec IV	0.45
FIA USPS Air Cargo Hold		Environ Prog Spec III	613.48			Env Eng Associate I	11.18
FIA-AK Air Cargo		Environ Prog Spec I	6.52	GVEA Healy Pp		Environ Prog Spec III	43.88
		Environ Prog Spec I	187.92	Hagwood Hot Spill		Environ Prog Spec III	1,569.31
Flow St 2 Tran Oil Leak		Environ Prog Spec III	3,242.32	Haidaway Lodge Hot		Environ Prog Spec III	43.60
Flowline Alaska		Environ Prog Spec III	69.38	Haines Borough School		Environ Prog Mgr I	46.38
Fmr Mapco Lot 5 Bl10	187476	Environ Prog Spec III	184.15		187571	Environ Mgr II	10.84

## Fiscal Year 2007 & 2008 Personal Services Costs for Projects

						Fis	scal Year 2008
PROJECT NAME	PCN	Position	Amount Charged to Response Fund	PROJECT NAME	PCN	Position	Amount Charged to Response Fund
Haines Borough School	187682	Environ Prog Spec III	298.08	Kenai Maintenance Yard		Environ Prog Spec III	37.30
Haines Light & Power	187515	Environ Prog Spec III	626.33	Kenai Pen. Nanwalek	187533	Environ Prog Spec III	70.02
Haines Sawmill	187515	Environ Prog Spec III	3,594.12	King Cove Peter Pan	187563	Environ Prog Spec III	919.71
Haines Tank Farm	187515	Environ Prog Spec III	979.82	King Salmon Airport	_	Environ Prog Mgr I	-
Hanson Trade Co Uhot		Environ Prog Spec I	37.00	Klawock Sawmill	_	Environ Prog Spec III	583.98
Harbor Pt		Environ Prog Spec III	121.91	Klukwan Forest Products		Environ Engineer I	335.89
Harborview School		Environ Prog Spec III	126.25	Kodiak HS HHOT	187379	Environ Engineer I	35.59
HEA Seldovia Power		Environ Prog Spec III	87.14			Environ Prog Spec III	646.61
Henson Subdivision		Environ Prog Spec III	76.59	Kodiak Small Boat Harbor	_	Environ Prog Spec III	169.63
Holcomb Property	_	Environ Prog Spec III	52.01	Kodiak Y Intersection		Environ Engineer I	311.74
Troicomo Froperty		Environ Prog Mgr I	1,334.46	Koliganek Village Co		Environ Prog Spec III	262.69
Holy Cross Oil	_	Environ Prog Spec I	75.12	Kotzebue, 1004 Otter	_	Env Eng Associate I	108.12
Holy Trinity Episcop		Environ Prog Spec III	1,794.74	Koyuk Fuel Farm		Environ Prog Spec I	103.12
H-Pad #6 Fll Woa		Environ Prog Spec III	3,306.39	Kpc Clean Up Activity	_	Environ Prog Spec III	729.53
HR Trucking Kenai Ri		Environ Prog Spec II	590.49			Environ Prog Mgr I	266.14
The Trucking Renar Ri		Environ Prog Spec II	853.19	K-Sea Pol #1		Environ Prog Spec III	635.23
Huslia Huntington Sc		Environ Prog Spec IV	42.80	Kulis Ang Fire Rescue		Environ Prog Spec III	233.72
Icicle Seafoods Ast	_	Environ Prog Mgr I	47.61	Kuns Ang Fire Rescue  Kuparuk 2u PCS		Environ Prog Spec III	21,203.98
icicie Sealoods Ast		Environ Prog Spec III	523.45	Ruparuk 2u FCS		Division Director	692.70
List Carrier to Family	_		101.57				
Icicle Seafoods Egegik		Environ Prog Spec IV				Environ Prog Spec III	9,243.83
		Environ Prog Spec III	5,979.34			Environ Engineer Ii	230.86
I D I : G		Environ Prog Spec IV	290.54			Environ Prog Spec II	7,694.39
Icy Bay Logging Camp	_	Environ Prog Mgr I	76.73			Environ Prog Spec IV	343.29
IHS Barrow PHS Hospital		Environ Prog Spec III	958.48			Environ Engineer Ii	6,168.11
	_	Environ Prog Mgr I	25.24			Environ Prog Spec III	19,241.41
Iliamna Drum-Nalemp		Environ Prog Spec III	276.53			Environ Prog Spec III	6,803.08
Indian Health Gambel		Environ Prog Spec III	1,432.57			Environ Prog Mgr I	366.00
		Environ Prog Spec III	293.65			Environ Prog Spec III	1,406.81
		Environ Prog Mgr I	268.06			Investigator Iii	2,889.13
Indian Hlth Service Clinic	_	Environ Prog Mgr I	25.17		_	Tech Eng Ii / Architect Ii	1,491.11
Ivanof Bay		Environ Prog Spec III	100.37	Kuskokwim Inn & Rest.		Environ Engineer I	231.35
Jef Josef Residence		Environ Engineer I	630.22			Environ Prog Spec III	383.21
		Environ Prog Spec III	1,007.98	Kuspuk School District	_	Environ Prog Spec III	977.75
Jewel Lake Cleaners		Environ Prog Spec III	79.76	L3 Blk 47 Townsite		Environ Prog Spec I	385.79
		Environ Prog Mgr I	3,575.95		_	Environ Prog Spec IV	107.47
		Environ Prog Spec III	315.89	L Adn L Mobile Home		Environ Prog Spec III	287.32
Johnson's House Old		Environ Prog Spec I	60.76	L.Kane Hoonah TF	187203	Environ Prog Spec II	2.61
Juneau Goldstein Bldg		Environ Prog Spec III	592.59		187515	Environ Prog Spec III	174.59
Juno Airport Fueling	187377	Project Coord	165.17		187710	Environ Prog Spec III	73.23
	187515	Environ Prog Spec III	959.56	L2 Portage/Seward	187475	Env Eng Associate I	1,052.06
Juno Travelodge UHOT	187515	Environ Prog Spec III	560.28	Lab Flying Service	187515	Environ Prog Spec III	1,698.24
Justice Residence HH	187533	Environ Prog Spec III	41.11	Lakosh Informal Rev	187517	Environ Prog Spec II	1,359.88
K & K Recycling	187438	Env Eng Associate I	34.44		187570	Environ Prog Spec III	1,373.48
	187476	Environ Prog Spec III	344.42		187655	Environ Mgr IIi	1,511.54
Kake Power Plant	187515	Environ Prog Spec III	225.63		187717	Environ Prog Mgr I	3,318.32
Kaktovik Kick Pad	187668	Environ Prog Spec IV	130.43	Lazy Mountain Trailer	187563	Environ Prog Spec III	1,946.07
Kaktovik Power Plant	187559	Environ Prog Spec I	2.37	Little Squaw Mc	187476	Environ Prog Spec III	64.73
		Graduate Intern I	67.19	Lore Road Park & Storage		Environ Prog Spec III	2,755.05
Kanakanek Hospital	187460	Environ Prog Mgr I	3,562.07	Lower Kuskokwim School		Environ Prog Spec III	1,059.56
Î		Environ Prog Tech	167.44	Lower Yukon Sch. District		Environ Prog Spec III	698.37
		Environ Prog Spec IV	202.49	M & M Ent - Airport		Environ Prog Mgr I	6,937.16
Katmai Lodge Spill		Environ Engineer I	353.66	M & M Ent. Wyo. Dr.	_	Environ Prog Spec III	442.83
Kelly-Moore Paint St		Environ Prog Spec I	115.55			Environ Prog Mgr I	5,272.51
		Graduate Intern I	148.40	M Trading Unocal	_	Environ Engineer I	288.53
Kenai Gas Field Area		Environ Engineer I	347.06			Environ Prog Spec III	49.84
		Environ Prog Spec III	2,289.82	Madcap Lane		Environ Prog Spec I	3.39
	10/10/		2,207.02	avap Lane	10/171		5.57

## Fiscal Year 2007 & 2008 Personal Services Costs for Projects

						Fl	scal Year 2008
PROJECT NAME	PCN	Position	Amount Charged to Response Fund	PROJECT NAME	PCN	Position	Amount Charged to Response Fund
Madcap Lane	187265	Environ Prog Spec I	97.76	N. Muldoon Fm Gravel Pit	187424	Environ Prog Spec III	439.77
Manley Hot Springs	187191	Environ Prog Spec I	76.18	N. Star Term Bldg 23	187476	Environ Prog Spec III	101.22
Manokotak School	187424	Environ Prog Spec III	35.96	N. Star Term II	187476	Environ Prog Spec III	263.49
	187533	Environ Prog Spec III	1,452.97	N. Way Nalemp Canol I		Environ Prog Spec III	205.02
Mapco POA		Environ Prog Mgr I	563.52	Nabors Kodiak OHW	187117	Environ Prog Spec IV	3.16
	187425	Environ Prog Spec IV	603.68		187438	Env Eng Associate I	52.81
		Environ Prog Spec I	4.82			Environ Prog Spec III	113.77
		Environ Prog Spec IV	580.08	National Bank AK Ops.	_	Environ Prog Spec III	2,360.57
		Graduate Intern I	134.37	·······································		Environ Prog Spec I	120.64
Mapco Refinery	187117	Environ Prog Spec IV	55.01	NC Machinery Co	_	Environ Prog Spec III	34.73
		Env Eng Associate I	1,154.94	Newco Deadhorse Lease		Environ Prog Spec I	386.67
Marathon East Foreland		Environ Engineer I	801.54			Graduate Intern I	221.65
		Environ Prog Spec III	813.56	Nikiski Airstrip 892	_	Environ Prog Spec III	49.84
		Environ Prog Spec IV	233.94	Nixon Fork Mine	_	Environ Prog Spec III	151.24
Marathon Granite Point		Environ Prog Spec III	1,022.69	No Jackson Rd 2092 A		Environ Prog Spec I	26.04
Maud Rd HOT	_	Environ Prog Spec III	208.08	100 00000000000000000000000000000000000		Environ Prog Spec I	212.50
Mc Commercial Cleaner		Environ Prog Spec IV	530.19	NOAA Compliance Non	_	Environ Prog Spec III	303.05
Wie Commercial Cicalier		Project Coord	563.55	NOAA Pribilof Coast		Environ Prog Spec III	123.99
		Env Eng Associate I	1,977.56	NOAA-Jnu NMFSL		Environ Prog Spec III	102.06
Mccall Property	_	Environ Prog Spec IV	4.51	Nome Elem. School Hot		Environ Prog Spec III	90.91
Wiccan Troperty		Env Eng Associate I	79.45	Nome Tank Farm Crowley		Environ Prog Spec III	10,887.10
Mccully-Taylor Hwy	_	Environ Prog Spec III	6,725.82	Trome Tank Lami Crowley		Environ Prog Mgr I	131.45
Wiccumy-Taylor Trw y		Environ Mgr II	91.07			Environ Prog Mgr I	2,259.28
		Environ Prog Spec III	667.08			Environ Mgr II	591.20
Mcgahan Well Samp Rf	_	Environ Engineer I	2,160.39	Nondalton City	_	Environ Engineer I	118.54
Weganan Wen Samp Ki	-	Environ Prog Spec III	5,502.48	Nondation City		Environ Prog Spec III	1,366.35
		Environ Mgr II	385.47	Norcon Inc King St.	_	Environ Prog Mgr I	1,939.81
Mcgrath Public Works		Environ Prog Spec III	522.06	Noteon the King St.		Environ Prog Spec IV	96.16
Meadow Creek Lot 7		Environ Prog Spec III	1,369.56	Nordale Elementary School		Environ Prog Spec IV	7.67
Mendenhall Mall HOTS	_	Environ Prog Spec III	764.29	Nordale Elementary School		Env Eng Associate I	127.61
Middle Ground Shoals		Environ Prog Spec III	35.50			Environ Prog Spec III	400.44
Mike's Place Ust Spill	_	Environ Prog Spec III	397.83			Environ Mgr II	113.78
Mile 1.5 Nash Road		Environ Engineer I	65.70	Norgetown Laundry		Environ Prog Mgr I	311.33
		- C	14,533.78	Northland Hub Grocery		Environ Prog Spec I	79.88
Miller Properties		Environ Prog Spec III Env Eng Associate I	44.83	Novagold Barrel Dump		Environ Prog Spec III	268.79
		- C	47.42	NRDA Issues/Selendang		Environ Prog Spec IV	731.12
Miller Salavage		Environ Prog Mgr I Environ Prog Spec III	334.96	INDA Issues/Selendang		Environ Prog Spec III	1,007.90
Misty Lane Hot Spill	_		648.23			Environ Prog Spec III	4,740.88
Ml&P 2		Environ Prog Spec III Environ Prog Spec IV	983.01			Environ Prog Spec III	2,319.40
MI&P 2			+	NCD North Clara Cita	_	€ 1	
MOA Dude	_	Environ Prog Spec III	489.61	NSB North Slope Site		Environ Prog Spec I	2,240.85
MOA IIIb Hallywaad		Environ Prog Spec III	119.44			Environ Prog Spec I	231.30
MOA Hib Hollywood		Environ Prog Spec III	148.98	N1-4- D11-07-44		Environ Prog Spec IV	4,343.32
MOA Vingoid Phy	_	Environ Prog Spec III	464.77	Nulato Block 2 Lot 4		Environ Prog Spec I	2.99
MOA Kincaid Pbr	_	Environ Prog Spec III	855.79			Environ Prog Spec I	88.75
MOA Barragina Dit		Environ Prog Spec III	462.20			Environ Prog Spec III	995.70
MOA Porcupine Pit	_	Environ Prog Spec III	393.80	37 11 11 TT ( 177 )		Environ Prog Spec III	1,133.83
MOA Public Works		Environ Prog Spec III	283.73	Nullagvik Hotel Kotz		Environ Prog Spec IV	70.68
Moth Bay Mine		Environ Prog Spec III	591.64			Environ Prog Spec I	223.87
Mountain Village Wat		Environ Prog Spec III	5,896.75			Env Eng Associate I	68.86
MP60 Seward Hwy		Environ Prog Spec III	1,404.34	Nunapitchuk Limited		Environ Prog Spec III	100.54
	_	Environ Prog Spec II	640.52	Nye Ford Wasilla		Env Eng Associate I	675.33
MP177 Parks Hwy Truc		Environ Prog Spec II	1,309.69	Old Bulk Fuel Tank Farm		Environ Prog Spec III	96.80
Mt View/N Bliss St		Environ Prog Spec III	780.07	Old Harbor Frmr Avec		Environ Prog Spec III	1,100.23
Mt Village 341 Scl D		Environ Prog Spec I	235.32	Old Harbor Fuel Co		Environ Engineer I	118.54
Mt Village Well #75		Environ Prog Spec III	239.88			Environ Prog Spec III	1,700.85
N. Bndary KPLl Gas Opc	187533	Environ Prog Spec III	1,311.03	Old Matanuska Ts	187559	Environ Prog Spec I	52.47

## Fiscal Year 2007 & 2008 Personal Services Costs for Projects

PROJECT NAME	PCN	Position	Amount Charged to	PROJECT NAME	PCN	Position	Amount Charged to
			Response Fund				Response Fund
Oliktok Pt Dew Main	187418	Environ Prog Spec III	147.57	Pt Lay Tank Farm	187668	Environ Prog Spec IV	41.37
Oms 135-2		Environ Prog Spec IV	196.53	Rainbow MHTP		Environ Prog Spec III	1,004.98
		Environ Prog Spec III	465.70		187476	Environ Prog Spec III	1.56
Pelican Power Plant	187321	Environ Prog Spec III	355.51	Rainbow Service Station	187533	Environ Prog Spec III	133.30
	187514	Environ Prog Spec I	268.79	Ray Vestal Estate Prop.	187438	Env Eng Associate I	72.50
Penair Hanger	187459	Environ Prog Spec III	298.52		187476	Environ Prog Spec III	22.86
Petro Marine Ketchikan	187515	Environ Prog Spec III	197.59	Red Dog Mine Dust		Project Coord	723.32
Petroleum Sales		Environ Prog Spec I	113.72			Environ Prog Spec IV	3,989.95
		Project Coord	1,017.61			Environ Prog Mgr I	9,321.94
		Environ Prog Spec III	1,325.62	Res - 4886 Drake St.		Environ Prog Spec I	4.89
Phillps LNG Plant2002		Environ Prog Mgr I	136.25			Environ Prog Spec I	142.85
		Environ Prog Spec IV	328.60	Res 10481 Ann Colema		Environ Prog Spec III	331.65
		Environ Prog Spec III	2,406.49	Res 2837 Horseshoe Way		Environ Prog Spec IV	53.15
n		Environ Prog Spec IV	147.89			Env Eng Associate I	303.92
Phoenix Truck Stop		Environ Prog Spec III	282.74	B. Bl. 11 B' 1 I		Environ Mgr II	113.79
PHS Tanana Hospital		Environ Prog Spec III	2,225.97	Res Bleakly Birch Lane		Environ Prog Spec III	432.53
Diaman Empiret Empiret		Environ Prog Mgr I	793.90	Res-3998 Hollenbeck		Environ Prog Spec I	9.50
Pioneer Equipt Facility		Environ Prog Spec I	230.79	D 4050 Clasian Ham		Environ Prog Spec I	277.98
Dinon Mobile Home Doule		Environ Prog Spec I	140.99	Res-4950 Glacier Hwy		Environ Prog Spec III	33.96
Piper Mobile Home Park Platinum Mine		Environ Prog Spec III Environ Prog Spec III	47.33 59.33	Res-5100 S Dottie Lou Lane Res-578 Canoro Rd		Environ Prog Spec III Environ Prog Spec IV	456.83 195.50
Port Bailey Cannery		Environ Prog Spec III Environ Engineer I	71.17	Res-5/8 Canoro Rd		Project Coord	50.64
Port Graham El/High		Environ Prog Spec III	79.80			Env Eng Associate I	921.67
		Environ Prog Spec III	753.43	Res-Gold Mine Trail		Environ Prog Spec I	7.20
Portage Bay LTF & Camp Portage Former Unocal		Env Eng Associate I	183.62	Res-Gold Wille Trail		Environ Prog Spec I	209.27
Prelim Assess/Non Rec.		Environ Prog Spec I	2,092.84	Residence 3102 W29th		Env Eng Associate I	236.58
Tellin Assess/Non Rec.		Environ Prog Spec I	1,448.71	Residence-2790 Fritz		Environ Prog Spec III	449.38
		Environ Prog Spec III	5,837.41	Residence-303 Moller		Environ Prog Spec III	203.50
		Environ Prog Mgr I	150.59	Residence-Manley St.		Environ Prog Spec II	60.76
		Environ Prog Spec IV	88.59	Res-Wasey Est Hhot		Environ Prog Spec III	419.39
		Env Eng Associate I	708.56	RF Program Management		Accounting Tech I	35,089.49
		Environ Prog Spec III	902.23	and the grant of t		Admin clerk III	15,352.04
		Environ Prog Spec I	50.23			Environ Prog Spec III	95.51
		Environ Prog Spec III	1,079.78			Environ Prog Spec III	40,404.60
		Environ Prog Tech	9,776.76		187191	Environ Prog Spec I	2,429.28
		Environ Mgr II	29.52		187234	Environ Mgr II	72,123.19
	187557	Environ Prog Spec III	86.10			Environ Prog Spec I	4,741.78
		Environ Prog Spec I	4,925.18			Admin Clerk II	29,391.94
	187561	Environ Prog Mgr I	787.87		187368	Admin clerk III	10,559.55
	187571	Environ Mgr II	3,130.85		187377	Project Coord	30,642.91
	187668	Environ Prog Spec IV	11,285.26		187379	Environ Engineer I	21,564.78
	187719	Environ Prog Spec III	3,170.19		187384	Environ Prog Spec IV	31,086.03
	18N08013	Graduate Intern I	326.00		187395	Environ Mgr IIi	84,286.83
Prescott Equipment	187561	Environ Prog Mgr I	137.01		187420	Prog Coordinator	48,670.80
Preservative Paint Co.	187563	Environ Prog Spec III	242.99		187421	Environ Prog Mgr I	42,234.84
Prince William C Plan	187517	Environ Prog Spec II	284.79		187424	Environ Prog Spec III	4,608.63
	187570	Environ Prog Spec III	262.42		187425	Environ Prog Spec IV	31,683.36
		Environ Mgr IIi	956.17			Environ Prog Mgr I	43,266.16
		Environ Prog Mgr I	1,013.17			Admin clerk III	32,354.71
Princess Tours Davis		Environ Prog Spec III	291.61			Admin Clerk II	14,566.06
Prospect Airport Lot1		Environ Prog Spec I	15.07			Environ Prog Spec IV	4,996.28
		Environ Prog Spec I	436.68			Environ Prog Spec III	14,063.89
Pruhs Indust Lot 1#4		Environ Prog Spec IV	258.66			Environ Prog Mgr I	4,481.40
D. G. 1		Env Eng Associate I	132.61			Environ Prog Spec III	8,953.06
Pt Graham Village Co		Environ Prog Spec III	90.82			Environ Prog Spec III	1,108.48
Pt Lay Cull School	187668	Environ Prog Spec IV	65.19		187486	Accounting Tech Ii	16,905.53

## Fiscal Year 2007 & 2008 Personal Services Costs for Projects

RF Program Management	Amount Charged to Response Fund 6,006.50 10,953.79 69,181.66 2,509.71 42,156.95 11,009.62 15,989.65 31,508.23 19,554.94 57,649.87 75,680.50 19,765.76 46,328.97 28,532.28 10,464.78 15,996.99 15,731.40 218.46 375.90 903.62
RF Program Management	Response Fund 6,006.50 10,953.79 69,181.66 2,509.71 42,156.95 11,009.62 15,989.65 31,508.23 19,554.94 57,649.87 75,680.50 19,765.76 46,328.97 28,532.28 10,464.78 15,996.99 15,731.40 218.46 375.90
RF Program Management	Fund 6,006.50 10,953.79 69,181.66 2,509.71 42,156.95 11,009.62 15,989.65 31,508.23 19,554.94 57,649.87 75,680.50 19,765.76 46,328.97 28,532.28 10,464.78 15,996.99 15,731.40 218.46 375.90
RF Program Management	Fund 6,006.50 10,953.79 69,181.66 2,509.71 42,156.95 11,009.62 15,989.65 31,508.23 19,554.94 57,649.87 75,680.50 19,765.76 46,328.97 28,532.28 10,464.78 15,996.99 15,731.40 218.46 375.90
RF Program Management	6,006.50 10,953.79 69,181.66 2,509.71 42,156.95 11,009.62 15,989.65 31,508.23 19,554.94 57,649.87 75,680.50 19,765.76 46,328.97 28,532.28 10,464.78 15,996.99 15,731.40 218.46 375.90
187494   Internet Specialist   9,828.32   187496   Admin clerk III   16,175.87   187515   Environ Prog Spec III   16,175.87   187515   Environ Prog Spec III   16,175.87   187525   Environ Prog Spec III   28,568.07   187528   Environ Prog Spec III   28,568.07   187528   Environ Prog Spec III   28,568.07   187528   Environ Prog Spec III   11,663.93   187529   Environ Prog Spec III   18,7541   Environ Prog Spec III   1,975.01   187550   Environ Prog Mgr I   1,975.01   187550   Environ Prog Mgr I   1,975.01   187564   Environ Prog Spec IV   187564   Environ Prog Spec IV   187564   Environ Prog Spec II   2,0630.76   18760   Environ Prog Spec IV   187640   Environ Prog Spec III   Environ Prog Spec III   Environ Prog Spec III   10,764.36   Environ Prog Sp	10,953.79 69,181.66 2,509.71 42,156.95 11,009.62 15,989.65 31,508.23 19,554.94 57,649.87 75,680.50 19,765.76 46,328.97 28,532.28 10,464.78 15,996.99 15,731.40 218.46 375.90
187496   Admin clerk III	69,181.66 2,509.71 42,156.95 11,009.62 15,989.65 31,508.23 19,554.94 57,649.87 75,680.50 19,765.76 46,328.97 28,532.28 10,464.78 15,996.99 15,731.40 218.46 375.90
187515   Environ Prog Spec III   5,774.92   187525   Environ Prog Spec III   28,568.07   187528   Environ Prog Spec III   11,663.93   187529   Environ Prog Spec III   11,663.93   187529   Environ Prog Spec III   11,663.93   187529   Environ Prog Spec III   187541   Environ Prog Spec III   187541   Environ Prog Spec III   187550   Environ Prog Spec III   187550   Environ Prog Mgr I   51,533   187556   Environ Prog Mgr I   51,533   187556   Environ Prog Mgr I   1,913.20   187564   Admin clerk III   1,913.20   187564   Environ Prog Mgr I   21,402.93   187571   Environ Prog Mgr I   21,402.93   187571   Environ Prog Spec IV   187640   Admin Clerk III   187637   Environ Prog Spec IV   187637   Environ Prog Spec II   26,686.80   187637   Environ Prog Spec IV   32,539.15   187640   Environ Prog Spec IV   32,539.15   187640   Environ Prog Spec IV   32,539.15   187640   Environ Prog Spec IV   33,26.53   N08006   Admin Clerk II   1,764.85   Environ Prog Spec IV   3,326.53   N08006   Admin Clerk II   1,764.85   Environ Prog Spec III   1,835.88   RF Wrangell Byford Jnkyard   187515   Environ Prog Spec III   1,764.86   Environ Pro	2,509.71 42,156.95 11,009.62 15,989.65 31,508.23 19,554.94 57,649.87 75,680.50 19,765.76 46,328.97 28,532.28 10,464.78 15,996.99 15,731.40 218.46 375.90
187525   Environ Prog Spec III   28,568.07   187528   Analyst/Programmer II   11,663.93   187529   Environ Prog Tech   12,978.17   187541   Environ Prog Spec III   187541   Environ Prog Spec III   187541   Environ Prog Spec III   187545   Analyst/Programmer IV   35,062.91   187550   Environ Prog Mgr I   513.53   187556   Environ Prog Mgr I   1,913.20   187561   Environ Prog Mgr I   9,400.20   187564   Admin clerk III   21,402.93   187571   Environ Prog Spec IV   187597   Environ Prog Spec II   26,686.80   187637   Environ Prog Spec II   20,630.76   187640   Environ Prog Spec IV   46,515.22   187640   Environ Prog Spec IV   46,515.22   187641   Accounting Tech I   19,448.83   187668   Environ Prog Spec IV   46,515.22   187641   Accounting Tech I   19,448.83   187668   Environ Prog Spec IV   46,515.22   187641   Accounting Tech I   19,448.83   187668   Environ Prog Spec IV   46,515.22   187641   Accounting Tech I   19,448.83   187668   Environ Prog Spec IV   46,515.22   187641   Accounting Tech I   19,448.83   187668   Environ Prog Spec IV   46,515.22   187641   Accounting Tech I   19,448.83   187668   Environ Prog Spec IV   46,515.22   187641   Accounting Tech I   19,448.83   187668   Environ Prog Spec IV   46,515.22   187641   Accounting Tech I   19,448.83   187668   Environ Prog Spec IV   46,515.22   187641   Accounting Tech I   19,448.83   187668   Environ Prog Spec IV   46,515.22   187641   Accounting Tech I   19,448.83   187668   Environ Prog Spec III   4,702.22   187068   Environ Prog Spec III   1,7648.44   187191   Environ Prog Spec III   1,7648.44   1,7648.44   1,7648.44   1,7648.44   1,7648.44   1,7648.44   1,7648.44   1,7648.44   1,7648.44   1,7648.44	42,156.95 11,009.62 15,989.65 31,508.23 19,554.94 57,649.87 75,680.50 19,765.76 46,328.97 28,532.28 10,464.78 15,996.99 15,731.40 218.46 375.90
187528   Analyst/Programmer II	11,009.62 15,989.65 31,508.23 19,554.94 57,649.87 75,680.50 19,765.76 46,328.97 28,532.28 10,464.78 15,996.99 15,731.40 218.46 375.90
187529   Environ Prog Tech   12,978.17   187541   Environ Prog Spec III   4,473.10   187545   Analyst/Programmer IV   35,062.91   187550   Environ Prog Mgr I   513.53   187556   Environ Mgr II   1,913.20   187561   Environ Prog Mgr I   9,400.20   187561   Environ Prog Mgr I   21,402.93   187571   Environ Prog Spec IV   187562   Admin clerk III   21,402.93   187577   Environ Prog Spec IV   187630   Accountant Iii   26,686.80   187630   Accountant Iii   26,686.80   187638   Environ Prog Spec IV   32,539.15   187640   Environ Prog Spec IV   46,515.22   187641   Accounting Tech I   19,448.83   187648   Environ Prog Spec IV   3,326.53   N08006   Admin Clerk II   1,9764.36   N08009   Admin Clerk II   1,9764.36   N08009   Admin Clerk II   1,835.88   187117   Environ Prog Spec III   440.68   187117   Environ Prog Spec III   4,702.22   RF Wrangell Byford Jnkyard   187515   Environ Prog Spec III   1,7648.44   187191   Environ Prog Spec III   1,7648.44   18724   Admin Clerk II   24,612.12   Admin	15,989.65 31,508.23 19,554.94 57,649.87 75,680.50 19,765.76 46,328.97 28,532.28 10,464.78 15,996.99 15,731.40 218.46 375.90
187541   Environ Prog Spec III   4,473.10   187545   Analyst/Programmer IV   35,062.91   187550   Environ Prog Mgr I   513.53   187550   Environ Prog Mgr I   1,913.20   187561   Environ Mgr II   1,913.20   187564   Admin clerk III   21,402.93   187571   Environ Mgr II   187568   Environ Prog Spec IV   187640   Environ Prog Spec IV   187640   Environ Prog Spec IV   187682   Environ Prog Spec III   187684   Environ Prog Spec IV   187684   Environ Prog Spec IV   187684   Environ Prog Spec III   Environ Prog Spec III   187684   Environ Prog Spec III   Enviro	31,508.23 19,554.94 57,649.87 75,680.50 19,765.76 46,328.97 28,532.28 10,464.78 15,996.99 15,731.40 218.46 375.90
187545   Analyst/Programmer Iv   35,062.91   187550   Environ Prog Mgr I   513.53   187556   Environ Mgr II   1,913.20   187561   Environ Prog Mgr I   9,400.20   187564   Admin clerk III   21,402.93   187597   Environ Prog Spec IV   187640   Environ Prog Spec II   187650   Admin Clerk II   20,630.76   187630   Accountant lii   20,630.76   187640   Environ Prog Spec IV   32,539.15   N08006   Admin Clerk II   19,448.83   187668   Environ Prog Spec IV   3,326.53   N08006   Admin Clerk II   10,764.36   N08019   Admin Clerk II   1,764.36   N08019   Admin Clerk II   4,702.22   187086   Environ Prog Spec III   460.68   187107   Environ Prog Spec III   460.68   187107   Environ Prog Spec III   4,702.22   Regular Park#3 Moa AWWU   187563   Environ Prog Spec III   Regular Park#3 Moa AWWU   187563   Environ Prog Spec III   Robe River Wellhouse   187515   Environ Prog Spec III   Robe River Wellhouse   187660   Environ Prog Spec III   Robe River Wellhouse   187515   Environ Prog Spec III   Robe River Wellhouse   Robe	19,554.94 57,649.87 75,680.50 19,765.76 46,328.97 28,532.28 10,464.78 15,996.99 15,731.40 218.46 375.90
187550   Environ Prog Mgr I   513.53   187556   Environ Mgr II   1,913.20   187561   Environ Mgr II   1,913.20   187564   Admin clerk III   21,402.93   187564   Admin clerk III   21,402.93   187567   Environ Prog Spec II   36,456.52   187630   Accountant Iii   26,686.80   187637   Environ Prog Spec III   20,630.76   187638   Environ Prog Spec III   20,630.76   187638   Environ Prog Spec III   20,630.76   187640   Environ Prog Spec III   19,448.83   187668   Environ Prog Spec IV   3,326.53   N08006   Admin Clerk II   1,835.88   N08006   Admin Clerk II   1,835.88   RF Project Support   187063   Admin clerk III   4,702.22   RF Wrangell Byford Jnkyard   187515   Environ Prog Spec III   187169   Environ Prog Spec III   17,648.44   187191   Environ Prog Spec I   7,15.97   187234   Environ Prog Spec I   7,15.97   187234   Environ Prog Spec I   17,842.14   18720   Admin Clerk II   24,612.12   Salcha Richardson   187475   Environ Prog Spec I   187265   Environ Prog S	57,649.87 75,680.50 19,765.76 46,328.97 28,532.28 10,464.78 15,996.99 15,731.40 218.46 375.90
187556   Environ Mgr II   1,913.20   187561   Environ Prog Mgr I   9,400.20   187564   Admin clerk III   21,402.93   187571   Environ Mgr II   68,782.73   187597   Environ Prog Spec II   36,456.52   187640   Environ Prog Spec II   187630   Accountant Iii   26,686.80   187637   Environ Prog Spec III   20,630.76   187638   Environ Prog Spec III   20,630.76   187641   Accounting Tech I   187760   Admin Clerk II   187760   Admin Clerk II   N07030   Admin Clerk II   N08006   Admin Clerk II   19,448.83   187668   Environ Prog Spec IV   3,326.53   N08006   Admin Clerk II   1,335.88   RF Project Support   187063   Admin clerk III   4,702.22   187041   Environ Prog Spec III   460.68   187117   Environ Prog Spec III   4,702.22   187041   Environ Prog Spec III   1,7648.46   187119   Environ Prog Spec II   1,7648.44   187191   Environ Prog Spec II   1,7648.44   187191   Environ Prog Spec II   1,7648.44   187191   Environ Prog Spec I   1,7648.44   187234   Environ Prog Spec I   1,7648.44   187234   Environ Prog Spec I   1,7648.44   187234   Environ Prog Spec I   1,7824.14   187265   Environ Prog Spec I   1,7824.14   1,87265	75,680.50 19,765.76 46,328.97 28,532.28 10,464.78 15,996.99 15,731.40 218.46 375.90
187561   Environ Prog Mgr I   9,400.20   187564   Admin clerk III   21,402.93   187571   Environ Mgr II   68,782.73   187597   Environ Prog Spec II   36,456.52   187630   Accountant Iii   26,686.80   187637   Environ Prog Spec III   20,630.76   187638   Environ Prog Spec IV   32,539.15   187640   Environ Prog Spec IV   32,539.15   187641   Accounting Tech I   19,448.83   187646   Environ Prog Spec IV   46,515.22   187641   Accounting Tech I   19,448.83   187668   Environ Prog Spec IV   33,26.53   N08004   Admin Clerk II   10,764.36   N08006   Admin Clerk II   1,835.88   RF Project Support   187063   Admin clerk III   4,702.22   187086   Environ Prog Spec III   460.68   187117   Environ Prog Spec III   460.68   187117   Environ Prog Spec III   17,648.44   187191   Environ Prog Spec II   7,515.97   187234   Environ Prog Spec II   31,669.68   187265   Environ Prog Spec I   17,824.14   187272   Admin Clerk II   24,612.12   Sand Lake Cleaners   187475   Environ Prog Spec I   187265   Environ Prog Spec I   187275   Environ Prog Spec I   187265   Environ Prog Spec I   18726	19,765.76 46,328.97 28,532.28 10,464.78 15,996.99 15,731.40 218.46 375.90
187564   Admin clerk III   21,402.93   187571   Environ Mgr II   68,782.73   187597   Environ Prog Spec II   36,456.52   187630   Accountant Iii   26,686.80   187637   Environ Prog Spec III   20,630.76   187638   Environ Prog Spec III   20,630.76   187638   Environ Prog Spec IV   32,539.15   187640   Environ Prog Spec IV   46,515.22   187641   Accounting Tech I   19,448.83   187668   Environ Prog Spec IV   3,326.53   N08006   Admin Clerk II   10,764.36   N08019   Admin Clerk II   1,835.88   N08001   Admin Clerk II   1,835.88   RF Project Support   187063   Admin clerk III   4,702.22   187086   Environ Prog Spec III   460.68   187117   Environ Prog Spec III   4,702.22   187169   Environ Prog Spec III   1,7648.44   R7191   Environ Prog Spec III   1,7648.44   R7191   Environ Prog Spec III   1,7648.44   R7191   Environ Prog Spec I   1,754.97   Rowan Dh Yard Tret52   187668   Environ Prog Spec IV   1,752.97   Rowan Dh Yard Tret52   1,87668   Environ Prog Spec IV   1,752.97   Rowan Dh Yard Tret52   Environ Prog Spec IV   1,752.97   Rowan Dh Yard Tret52   Environ Prog Spec IV   1,752.97   Rowan Dh Yard Tret52   Environ Prog Spec IV   1,752.97   Rowan Dh Yard Tret52   Environ Prog Spec IV   1,752.97   Rowan Dh Yard Tret52   Environ Prog Spec IV   1,752.97   Rowan Dh Yard Tret52   Environ Prog Spec IV   1,752.97   Rowan Dh Yard Tret52   Environ Prog Spec IV   1,752.97   Rowan Dh Yard Tret52   Environ Prog Spec IV   1,752.97   Rowan Dh Yard Tret52   Environ Prog Spec IV   1,752.97   Rowan Dh Yard Tret52   Environ Prog Spec IV   1,752.97   Rowan Dh Yard Tret52   Environ Prog Spec IV   1,752.97   Rowan Dh Yard Tret52   Environ Prog Spec IV   1,752.97   Rowan Dh Yard Tret52   Environ Prog Spec IV   1,752.97   Rowan Dh Yard Tret52   Environ Prog Spec IV   1,752.97   Rowan Dh Yard Tret52   Environ Prog Spec IV   1,752.97   Rowan Dh Yard Tret52   Environ Prog Spec IV   1,752.97   Rowan Dh Yard Tret52   Environ Prog Spec IV   1,752.97   Rowan Dh Yard Tret52   Environ Prog Spec IV   1,752.97   Rowan Dh Yard Tret52   Environ Pr	46,328.97 28,532.28 10,464.78 15,996.99 15,731.40 218.46 375.90
187571   Environ Mgr II   68,782.73   187597   Environ Prog Spec II   36,456.52   187630   Accountant Iii   26,686.80   187637   Environ Prog Spec III   20,630.76   187638   Environ Prog Spec III   20,630.76   187640   Environ Prog Spec IV   46,515.22   187641   Accounting Tech I   19,448.83   187648   Environ Prog Spec IV   3,326.53   N08006   Admin Clerk II   10,764.36   N080019   Admin Clerk II   10,764.36   N08019   Admin Clerk II   1,835.88   N08006   Admin Clerk II   1,835.88   RF Project Support   187063   Admin clerk III   4,702.22   187086   Environ Prog Spec III   460.68   187117   Environ Prog Spec III   460.68   187119   Environ Prog Spec III   17,648.44   187191   Environ Prog Spec III   17,648.44   187192   Environ Prog Spec III   17,648.44   187234   Environ Prog Spec I   17,824.14   187265   Environ Prog Spec I   17,824.14   187272   Admin Clerk II   24,612.12   Sand Lake Cleaners   187475   Environ Prog Spec I   187265   Environ	28,532.28 10,464.78 15,996.99 15,731.40 218.46 375.90
187597   Environ Prog Spec II   36,456.52   187630   Accountant Iii   26,686.80   187719   Environ Prog Spec III   187637   Environ Prog Spec III   20,630.76   187760   Admin Clerk II   187760   Admin Clerk II   N07030   Admin Clerk II   N07030   Admin Clerk II   N07030   Admin Clerk II   N07030   Admin Clerk II   N08004   Admin Clerk II   N08004   Admin Clerk II   N08006   Admin Clerk II   N08006   Admin Clerk II   N08006   Admin Clerk II   N08006   Admin Clerk II   N08013   Graduate Intern I   N08019   Admin Clerk II   1,764.36   N08019   Admin Clerk II   4,702.22   RF Wrangell Byford Jnkyard   187515   Environ Prog Spec III   R7196   Environ Prog Spec III   460.68   R7117   Environ Prog Spec III   460.68   R7117   Environ Prog Spec III   1,7648.44   Robe River Wellhouse   187515   Environ Prog Spec III   R7234   Environ Prog Spec I   1,751.97   Rowan Dh Yard Tret52   187668   Environ Prog Spec I   R7234   Environ Prog Spec I   1,7824.14   Robe River Wellhouse   187515   Environ Prog Spec I   1,824.14   Robe River Wellhouse   187525   Environ Prog Spec I   1,824.14   Robe River Wellhouse   1,8719   Environ Prog Spec I   1,824.14   Robe River Wellhouse   1,8719   Environ Prog Spec I   1,824.14   1,8216   Environ Prog Spec I	10,464.78 15,996.99 15,731.40 218.46 375.90
187630   Accountant Iii   26,686.80   187637   Environ Prog Spec III   20,630.76   187637   Environ Prog Spec III   20,630.76   187638   Environ Prog Spec IV   32,539.15   187640   Environ Prog Spec IV   46,515.22   187641   Accounting Tech I   19,448.83   187668   Environ Prog Spec IV   3,326.53   N08006   Admin Clerk II   10,764.36   N08019   Admin Clerk II   1,835.88   N08019   Admin Clerk II   1,835.88   N08019   Admin Clerk II   1,835.88   RF Project Support   187063   Admin Clerk III   4,702.22   RF Wrangell Byford Jnkyard   187515   Environ Prog Spec III   R7068   Environ Prog Spec III   460.68   187117   Environ Prog Spec III   1,648.44   187191   Environ Prog Spec III   1,7648.44   187191   Environ Prog Spec III   1,7648.44   187234   Environ Mgr II   31,669.68   187265   Environ Prog Spec I   17,824.14   187272   Admin Clerk II   24,612.12   Sand Lake Cleaners   187475   Environ Prog Spec I   187265   Environ Prog Spec I   18724.14   187272   Admin Clerk II   24,612.12   Sand Lake Cleaners   187475   Env Eng Associate I	15,996.99 15,731.40 218.46 375.90
187637   Environ Prog Spec III   20,630.76   187608   Environ Prog Spec IV   32,539.15   187640   Environ Prog Spec IV   46,515.22   187641   Accounting Tech I   19,448.83   187668   Environ Prog Spec IV   3,326.53   N08006   Admin Clerk II   10,764.36   N08019   Admin Clerk II   1,835.88   N08019   Admin Clerk II   1,835.88   RF Project Support   187063   Admin clerk III   4,702.22   187046   Environ Prog Spec III   460.68   187117   Environ Prog Spec III   17,648.44   187191   Environ Prog Spec I   7,515.97   187234   Environ Prog Spec I   17,824.14   187272   Admin Clerk II   24,612.12   Sand Lake Cleaners   187475   Env Eng Associate I	15,731.40 218.46 375.90
187638   Environ Prog Spec IV   32,539.15   187640   Environ Prog Spec IV   46,515.22   187641   Accounting Tech I   19,448.83   187668   Environ Prog Spec IV   3,326.53   N08006   Admin Clerk II   10,764.36   N08019   Admin Clerk II   1,835.88   N08013   Graduate Intern I   N08013   Graduate Intern I   N08013   Graduate Intern I   N08055   Student Intern I   N08056   Environ Prog Spec III   460.68   Rgnl Park#3 Moa AWWU   187563   Environ Prog Spec III   R7169   Environ Prog Spec III   17,648.44   187191   Environ Prog Spec II   17,648.44   187191   Environ Prog Spec I   17,815.97   Rowan Dh Yard Tret52   187668   Environ Prog Spec I   187234   Environ Prog Spec I   17,824.14   187265   Environ Prog Spec I   187272   Admin Clerk II   24,612.12   Sand Lake Cleaners   187475   Env Eng Associate I	218.46 375.90
187638   Environ Prog Spec IV   32,539.15   187640   Environ Prog Spec IV   46,515.22   187641   Accounting Tech I   19,448.83   187668   Environ Prog Spec IV   3,326.53   N08006   Admin Clerk II   10,764.36   N08019   Admin Clerk II   1,835.88   N08013   Graduate Intern I   N08013   Graduate Intern I   N08013   Graduate Intern I   N08055   Student Intern I   N08056   Environ Prog Spec III   460.68   Rgnl Park#3 Moa AWWU   187563   Environ Prog Spec III   R7169   Environ Prog Spec III   17,648.44   187191   Environ Prog Spec II   17,648.44   187191   Environ Prog Spec I   17,815.97   Rowan Dh Yard Tret52   187668   Environ Prog Spec I   187234   Environ Prog Spec I   17,824.14   187265   Environ Prog Spec I   187272   Admin Clerk II   24,612.12   Sand Lake Cleaners   187475   Env Eng Associate I	218.46 375.90
187641   Accounting Tech I   19,448.83   187668   Environ Prog Spec IV   3,326.53   N08006   Admin Clerk II   10,764.36   N08019   Admin Clerk II   1,835.88   N08013   Graduate Intern I   N08013   Graduate Intern I   N08013   Graduate Intern I   N08015   Student Intern I   N08055   Student Intern I   N08056   N08055   Student Intern I   N08055   Student Intern I   N08056   N08056   N08056   N08056   N08055   N08056   N08056	
187641   Accounting Tech I   19,448.83   187668   Environ Prog Spec IV   3,326.53   N08006   Admin Clerk II   10,764.36   N08019   Admin Clerk II   1,835.88   N08013   Graduate Intern I   N08013   Graduate Intern I   N08013   Graduate Intern I   N08015   Student Intern I   N08055   Student Intern I   N08056   N08055   Student Intern I   N08055   Student Intern I   N08056   N08056   N08056   N08056   N08055   N08056   N08056	903 62
187668   Environ Prog Spec IV   3,326.53   N08006   Admin Clerk II   10,764.36   N08019   Admin Clerk II   1,835.88   N08013   Graduate Intern I   N08019   Admin Clerk III   1,835.88   N08055   Student Intern I   N08055   St	703.02
N08006   Admin Clerk II   10,764.36   N08013   Graduate Intern I	2,270.90
N08019   Admin Clerk II   1,835.88   N08055   Student Intern I	1,915.75
RF Project Support   187063   Admin clerk III   4,702.22   187086   Environ Prog Spec III   460.68   187117   Environ Prog Spec III   460.68   187117   Environ Prog Spec III   460.68   187169   Environ Prog Spec III   17,648.44   187191   Environ Prog Spec I   7,515.97   187234   Environ Mgr II   31,669.68   187265   Environ Prog Spec I   17,824.14   187272   Admin Clerk II   24,612.12   Sand Lake Cleaners   187475   Environ Prog Spec II   187475   Environ Prog Spec II   187475   Environ Prog Spec III   187475   Environ Prog Spec III   187262   Environ Prog Spec III   187263   Environ	889.08
187086   Environ Prog Spec III   460.68   187117   Environ Prog Spec IV   8,428.26   187169   Environ Prog Spec III   17,648.44   187191   Environ Prog Spec II   17,648.44   187234   Environ Mgr II   31,669.68   187265   Environ Prog Spec I   17,824.14   187272   Admin Clerk II   24,612.12   Sand Lake Cleaners   187475   Env Eng Associate I   187475   Env Eng Associate I   187475   Env Eng Associate I   187265   Environ Prog Spec III   187265   Environ Pro	374.93
187117   Environ Prog Spec IV   8,428.26   Riverside Mine   187515   Environ Prog Spec III   187169   Environ Prog Spec III   17,648.44   187191   Environ Prog Spec I   7,515.97   187234   Environ Mgr II   31,669.68   187265   Environ Prog Spec I   17,824.14   187272   Admin Clerk II   24,612.12   Sand Lake Cleaners   187475   Env Eng Associate I	1,312.90
187169   Environ Prog Spec III   17,648.44   Robe River Wellhouse   187533   Environ Prog Spec III   187191   Environ Prog Spec I   7,515.97   187234   Environ Mgr II   31,669.68   187265   Environ Prog Spec I   17,824.14   187272   Admin Clerk II   24,612.12   Sand Lake Cleaners   187475   Env Eng Associate I	1,460.26
187191   Environ Prog Spec I   7,515.97   Rowan Dh Yard Trct52   187668   Environ Prog Spec IV   187234   Environ Mgr II   31,669.68   187265   Environ Prog Spec I   17,824.14   187272   Admin Clerk II   24,612.12   Sand Lake Cleaners   187475   Env Eng Associate I	1,043.39
187234 Environ Mgr II       31,669.68         187265 Environ Prog Spec I       17,824.14         187272 Admin Clerk II       24,612.12         Salcha Richardson       187191 Environ Prog Spec I         187265 Environ Prog Spec I       187265 Environ Prog Spec I         Sand Lake Cleaners       187475 Env Eng Associate I	
187265         Environ Prog Spec I         17,824.14         187265         Environ Prog Spec I           187272         Admin Clerk II         24,612.12         Sand Lake Cleaners         187475         Env Eng Associate I	435.86
187272 Admin Clerk II 24,612.12 Sand Lake Cleaners 187475 Env Eng Associate I	8.69
	254.27
1 1 1 1 1 1 1 1 1 1	3,405.84
187298 Environ Prog Spec III 1,959.85 Sand Pt Abond Drum 187057 Environ Prog Spec III	211.52
187368 Admin clerk III         2,314.31         187075 Environ Prog Spec III	11,741.86
187377 Project Coord 11,980.16 187526 Environ Prog Spec II	5,924.15
187379 Environ Engineer I         59,877.36         18N07015 College Intern Iv	666.17
187384 Environ Prog Spec IV 4,102.76 Saupe Enterprises 187191 Environ Prog Spec I	113.72
187395 Environ Mgr IIi 49,349.17 187377 Project Coord	948.92
187401 Environ Prog Spec III 29,574.66 187476 Environ Prog Spec III	1,455.98
187408 Analyst/Programmer Iv 103,264.11 187541 Environ Prog Spec III	65.14
187418 Environ Prog Spec III 311.35 Savoonga Native Store 187719 Environ Prog Spec III	524.72
187420 Prog Coordinator 23,636.92 Seekins Ford Injection 187438 Env Eng Associate I	57.30
187421 Environ Prog Mgr I 38,988.46 187476 Environ Prog Spec III	55.63
187424 Environ Prog Spec III 40,861.40 Selawik Tank Farm Release 187080 Environ Prog Spec III	215.85
187425 Environ Prog Spec IV 13,309.44 187347 Environ Prog Spec III	501.88
187426 Environ Prog Mgr I 29,683.74 187400 Environ Prog Spec II	12,304.45
187432 Admin clerk III 17,275.91 Service Oil & Gas Truck RO 187571 Environ Mgr II	288.74
187438 Env Eng Associate I 51,892.59 Seward Ship Chandler 187719 Environ Prog Spec III	60.91
187439 Admin Clerk II 63.68 Seward Ships Drydock 187379 Environ Engineer I	880.15
187459 Environ Prog Spec III 35,171.30   187421 Environ Prog Mgr I	772.44
	6,216.20
	651.95
	ควา ฯว
187475 Env Eng Associate I 22,640.26 Shady Nook Subdivision 187561 Environ Prog Mgr I	
187476 Environ Prog Spec III 24,625.11 Shageluk Bulk Tank 187719 Environ Prog Spec III	748.78
187491 Environ Prog Spec I 25,272.53 Shepherd Valley Church 187515 Environ Prog Spec III	748.78 246.80
187494 Internet Specialist I 17,275.40 Shishmaref City Tls 187080 Environ Prog Spec III	748.78 246.80 781.79
187496   Admin clerk III   8,287.07     187400   Environ Prog Spec II	748.78 246.80

## Fiscal Year 2007 & 2008 Personal Services Costs for Projects

						1.1	scal Year 2008
PROJECT NAME	PCN	Position	Amount Charged to Response Fund	PROJECT NAME	PCN	Position	Amount Charged to Response Fund
Shungnak Store AVEC	187559	Environ Prog Spec I	153.91	Thunder Mtn T/P #36	187515	Environ Prog Spec III	1,589.97
Signature Pipelines		Env Eng Associate I	1,136.64	Toghotthele Corp		Environ Prog Spec III	1,473.63
Sitka Former Public	187169	Environ Prog Spec III	567.72	Togiak Fisheries	187401	Environ Prog Spec III	9,195.62
		Environ Prog Mgr I	496.42			Environ Prog Spec IV	74.33
		Environ Prog Spec III	217.23	Totem Trailer Town		Environ Prog Spec III	5,494.18
Sitka Municipal Incinerator		Environ Prog Mgr I	373.29		<b></b>	Env Eng Associate I	89.27
Sitka Tank Farm		Environ Prog Mgr I	213.62	Tract A Chester Egner		Environ Prog Spec III	74.95
Skag Ore Term Mercury		Division Director	20.68	Treadwell Mine Compliance		Environ Prog Spec III	1,625.53
Skag Ole Telli Weletily		Environ Prog Mgr I	422.45	Tudor Centre Sd Td4		Environ Prog Spec III	693.74
		Environ Prog Spec III	441.95	Tuntutuliak Electric Plant		Environ Prog Spec III	104.09
Classacio (Malalas) Our						• • •	
Skagway (Nahku) Ore		Environ Prog Spec III	2,840.63	Tuntutuliak Washeteria		Environ Prog Spec III	94.67
Snow White Cleaners		Environ Prog Spec III	17.31	UAA Maps 882313016		Environ Prog Spec I	2.03
		Environ Prog Spec III	2,452.25			Environ Prog Spec IV	165.10
Soda Bay Log Camp		Environ Prog Spec III	917.52			Graduate Intern I	55.65
Sophie's Floor Drain		Environ Mgr II	201.26	UAF Palmer Ag Exp St		Environ Prog Spec III	-
South Peninsula Hospital		Environ Engineer I	225.98	Unalakleet Native Co		Environ Prog Spec III	120.95
St Marys School Dist		Environ Prog Spec III	1,356.15	UAF Xpermtal Farm		Environ Prog Spec III	-
State Farm Insurance	187515	Environ Prog Spec III	455.07	Unocal Blk Fac 0745	187379	Environ Engineer I	276.45
Sterling Gravel Pit	187383	Environ Prog Mgr I	631.35		187459	Environ Prog Spec III	396.57
	187574	Environ Prog Spec II	1,253.78	Unocal Chemical	187533	Environ Prog Spec III	1,565.85
Stony River	187559	Environ Prog Spec I	63.21	Unocal Granite Point	187533	Environ Prog Spec III	188.12
Suntrana Mine Site		Environ Prog Spec I	11.13	Unocal Petersburg		Environ Prog Mgr I	149.06
	187265	Environ Prog Spec I	322.47	USCG Administration	187460	Environ Prog Mgr I	230.47
Supply Rd, Septic		Environ Prog Spec IV	6.31			Environ Mgr II	55.89
THE STATE OF THE S		Environ Prog Spec I	170.87			Environ Mgr II	20.02
		Environ Prog Spec I	295.59			Environ Prog Spec III	735.34
		Env Eng Associate I	105.79	USCG Kodiak Support		Environ Prog Spec III	7,885.42
SW Region School District		Environ Prog Spec III	4,252.03	USCG Se Lighthouse		Environ Mgr II	84.82
Swanson Oil Field		Environ Engineer I	299.41	obed be Eighthouse		Environ Prog Spec III	2,613.53
Swanson on Field		Environ Prog Spec III	744.30	USCG Sycamore Mooring		Environ Prog Spec III	119.70
		Environ Prog Spec III	397.24	USFWS Seaton RH		Environ Prog Mgr I	283.45
Takotna Sterling Landfill			172.96	OSF WS Seaton KH		Environ Prog Spec III	1,478.20
		Environ Prog Mgr I		USGS 132/140 E. Mano		<u> </u>	
Talkeetna 3 Rivers		Environ Prog Spec III	4,155.04	USGS 132/140 E. Mano		Environ Prog Spec I	88.42
T. II		Environ Prog Mgr I	2,270.36	TD: 3.6		Environ Prog Spec IV	312.63
Talkeetna Lot 4a/5a		Environ Prog Spec III	1,817.22	Utica Mine	<b></b>	Environ Prog Spec III	2,076.68
		Environ Prog Mgr I	373.92			Environ Prog Mgr I	88.66
Tanacross AF Derp Nalemp		Environ Prog Mgr I	173.64	Vacant Land Pleasant		Environ Prog Spec III	356.91
		Environ Prog Spec III	202.08	Valley Motors Wasilla		Environ Prog Spec IV	41.87
Tanana Power Company		Environ Prog Spec III	305.93			Environ Prog Mgr I	1,788.37
Tanana Village Drink		Environ Prog Spec III	503.24		187563	Environ Prog Spec III	460.11
Tanker Seabulk Pride		Environ Prog Spec IV	48.64			Environ Prog Spec IV	31.02
	187688	Environ Prog Spec III	1,337.39	Van Gas-Sub Propane	187191	Environ Prog Spec I	37.87
Tenakee Springs Tank	187515	Environ Prog Spec III	349.82		187476	Environ Prog Spec III	336.94
Tenn Miller Industrial	187191	Environ Prog Spec I	113.72	Veco Drilling Pad	187421	Environ Prog Mgr I	51.69
Tesoro FIA Hydrant	187191	Environ Prog Spec I	104.99		187668	Environ Prog Spec IV	1,176.35
•	187265	Environ Prog Spec I	108.63	Veco/Fracmaster Pad	187668	Environ Prog Spec IV	76.42
Tesoro POA	187559	Environ Prog Spec I	0.51	Vicki Lane Buried Dr	187476	Environ Prog Spec III	217.96
		Environ Prog Spec IV	387.15	Village Of Buckland		Environ Prog Spec III	637.73
		Graduate Intern I	14.94	Wainwright Tank Farm		Environ Prog Spec II	401.59
Tesoro Refinery 8723		Environ Engineer I	63.51			Environ Prog Spec IV	165.10
10000 Refinery 0725		Environ Prog Spec III	549.68	Wainwright Washeteria		Environ Prog Spec IV	41.37
Thane Mine Dump		Project Coord	538.90	Water St Ferry Parking		Environ Prog Spec III	293.48
Thane Road		3		,			293.48
THAIR ROAU		Environ Prog Spec III	1,146.73	Weeks Field Plk 127		Environ Prog Spec III	1
		Project Coord	555.37	Weeks Field Blk 137		Environ Mgr II	511.72
TI I CI		Environ Prog Mgr I	3,024.76	Westmark Hotel		Environ Prog Spec I	1.20
The Letter Shop	187/47/6	Environ Prog Spec III	127.58		187/497	Environ Prog Spec III	36.66

## Fiscal Year 2007 & 2008 Personal Services Costs for Projects

PROJECT NAME	PCN	Position	Amount Charged to Response Fund	PROJECT NAME	PCN	Position	Amount Charged to Response Fund
Westmark Hotel	187571	Environ Mgr II	258.49	WP Skagway TF	187597	Environ Prog Spec II	53.46
	187497	Environ Prog Spec III	-	Wrangel Airport Buried Drum	187578	Environ Prog Spec III	181.83
Westours Bus Barn	187191	Environ Prog Spec I	1.80	Wrangell & E 3rd Ave	187563	Environ Prog Spec III	279.40
	187497	Environ Prog Spec III	45.33	Wrangell Institute	187377	Project Coord	132.27
White Mountain Washeteria	187559	Environ Prog Spec I	24.63		187460	Environ Prog Mgr I	1,047.39
Whittier Incinerator	187357	Environ Prog Spec III	701.99		187556	Environ Mgr II	823.77
Whittier Storm Drain	187559	Environ Prog Spec I	3.55		187571	Environ Mgr II	73.96
	N08013	Graduate Intern I	99.53		187682	Environ Prog Spec III	2,036.30
Williams Airport FIA	187191	Environ Prog Spec I	394.16	Yakutat Nalemp At Ocean C.	187557	Environ Prog Spec III	58.39
	187265	Environ Prog Spec I	1,702.70	Yellow-Sourdough Tax	187515	Environ Prog Spec III	185.13
Willow Creek Mill St	187533	Environ Prog Spec III	109.35	Yukon Flats Rural Ct	187559	Environ Prog Spec I	469.08
Wilner's Texaco Bulk	187191	Environ Prog Spec I	113.72	Yute Air Ramp	187379	Environ Engineer I	243.12
	187476	Environ Prog Spec III	731.36		187459	Environ Prog Spec III	224.86
Wood River Lodge	187533	Environ Prog Spec III	106.33	Z.J. Loussac Public	187424	Environ Prog Spec III	337.58
WP Skagway TF	187426	Environ Prog Mgr I	89.32				

**Tables H, I,** and **J** list all the sites inventoried in the Department of Environmental Conservation's contaminated sites and leaking underground storage tank sites database as of June 30, 2008.

**Table H** summarizes the numbers of active sites by location and by priority ranking based on the threat to the public health or welfare or to the environment. The database contains the following totals for each priority category.

<b>Total Active Sites</b>	<b>2,417</b>
Unranked	442
Low Priority	695
Medium Priority	269
High Priority	1,011

**Table I** lists all DEC active Contaminated and Leaking Underground Storage Tanks sites alphabetically by location as June 30, 2008.

**Table J** lists all DEC closed Contaminated and Leaking Underground Storage Tanks sites alphabetically by location as of June 30, 2008.

Table H DEC Inventory of Active Contaminated Sites & Leaking Underground Storage Tank Sites
Ordered Alphabetically by Location and Showing Priority Classifications

						Orucic	ս / չդ	phabetically by Location	in and S	nowing	1 11011ty	Classiii	Cations
No.	Location	High Priority	Medium Priority	Low Priority	Not Ranked	Total	No.	Location	High Priority	Medium Priority	Low Priority	Not Ranked	Total
1	Adak	6	19		36	61	51	Deering	1	1			2
2	Akhiok		1		1	2	52	Delta Junction	12	6	2	4	24
3	Akiachak	1				1	53	Denali Park	10	7	6	5	28
4	Akiak	4	1			5	54	Dillingham	3	6	3	2	14
5	Akutan	4		2		6	55	Douglas	3	1			4
6	Alakanuk	1				1	56	Dutch Harbor	1	10	1	17	29
7	Aleknagik		1	1		2	57	Eagle	2			1	3
8	Allakaket	3				3	58	Eagle River	8	1	2	1	12
9	Ambler	2				2	59	Eek	1				1
10	Amchitka	7	44	7	14	72	60	Egegik	3				3
11	Anaktuvuk Pass		2			2	61	Eielson AFB	38	7	4	6	55
12	Anchor Point	1		1		2	62	Elfin Cove		1			1
13	Anchorage	164	54	45	34	297	63	Elim	2	2		1	5
14	Aniak	6	5			11	64	Elmendorf AFB		4	1	34	39
15	Anvik	6	1			7	65	Emmonak	5	2	-	J.	7
16	Arctic Village	4				4	66	Fairbanks	104	13	13	19	149
17	Atka	5	1			6	67	Fort Greely	19	18	1	7	45
18	Atqasuk			1		1	68	Fort Richardson		5	-	16	21
19	Auke Bay	2		-	1	3	69	Fort Wainwright	5	11	7	23	46
20	Barrow	4	6	2	2	14	70	Fort Yukon	2			1	3
21	Beaver	2				2	71	Gakona				2	2
22	Bethel	9	3	2		14	72	Galena	11	6	3	27	47
23	Bettles	,	6	1	4	11	73	Gambell	- 11	2		27	2
24	Big Lake	7		•	4	11	74	Girdwood	5	1			6
25	Brevig Mission	1			-	1	75	Glennallen	2	3	2	2	9
26	Buckland	1				1	76	Grayling	3	3			6
27	Cantwell	1	2	3	2	8	77	Gustavus	1	2	1		4
28	Cape Yakataga	2		3		2	78	Haines	6	5	1	1	13
29	Central	1	1			2	79	Healy	4	3			7
30	Chalkyitsik	3	-		1	4	80	Holy Cross	1	3			1
31	Chefornak	4		1	1	5	81	Homer	5	2	1		8
32	Chenega Bay	1		1		1	82	Hoonah	2	1	1		4
33	Chevak	2				2	83	Hooper Bay	1	1	1		2
34	Chickaloon	1			1	2	84	Houston	1	1			1
35	Chignik	3	1	1	1	5	85	Hughes	6	8		3	17
36	Chignik Lake	2	1	1		3	86	Huslia	2	8		3	2
	Chiniak		1		1	2		Hydaburg	1			1	2
38	Chitina	5	1		1	6	88	Hyder				1	1
39		5	<del>                                     </del>		1	7	89	Iliamna	5	2		4	11
	Chugiak				2			Indian	3	2		4	
	Circle	3	<del>                                     </del>		1	4	90 91		20	12	4	1	1
41	Clam Gulch	1	-			1		Juneau	28	13	4	3	48
42	Clarks Point	4	1	1	2	1	92	Kake	4			1	5
	Clear	4	4	1	3	12	93	Kaktovik	7	7	1	2	17
	Coffman Cove	1			2	1	94	Kaltag	2				2
	Cold Bay	4	2	1	3	10	95	Kasigluk	1	_			1
46	Coldfoot	4	1			5	96	Kasilof	1	2			3
	Copper Center	3	2	1		6	97	Kenai	9	14	6	4	33
	Cordova	5	3	3	3	14	98	Ketchikan	10	5	7	3	25
	Craig	2	3			5	99	Kiana	5				5
50	Deadhorse	9	17	1	2	29	100	King Cove		1			1

Table H, (continued)

DEC Inventory of Active Contaminated Sites & Leaking Underground Storage Tank Sites Ordered Alphabetically by Location and Showing Priority Classifications

No.							Oracre	7 7 7 7 7 7	madefically by Locatio					cations
102   Kimonk	No.	Location	High Priority	Medium Priority	Low Priority	Not Ranked	Total	No.	Location		Medium Priority		Not Ranked	Total
103   Kawaina	101	King Salmon	10	35	15	6	66	151	Port Heiden	1	2		4	7
105   Kobuk	102	Kipnuk	1				1	152	Port Lions	3	2			5
105   Kabak	103	Kivalina	1	1			2	153	Prudhoe Bay	13	29	4		46
106   K.dnik	104	Klawock	2	4		1	7			1				1
107   Kongiganak	105	Kobuk		1		1	2	155	Rampart	1				1
108   Kotik	106	Kodiak	10	30	6	16	62	156	Red Devil	2				2
109 Kozebue	107	Kongiganak	1	1			2	157	Saint George	3		3	3	9
110   Koyuku	108	Kotlik	1	1			2	158	Saint Marys	2		1		3
111   Koyukuk	109	Kotzebue	10	6		2	18	159	Saint Michael	1				1
112   Kwelhluk	110	Koyuk	4	1	8	2	15	160	Saint Paul		3	1	3	7
13   Kwigillingok	111	Koyukuk	1	2			3	161	Salcha				1	1
114   Lake Minchumina	112	Kwethluk	1				1	162	Sand Point		1			1
115   Manley Hot Spgs	113	Kwigillingok	3		1		4	163	Savoonga	4	18	4		26
116   Marshall	114	Lake Minchumina				3	3	164	Scammon Bay	2	6		4	12
117   McGrath	115	Manley Hot Spgs	3				3	165	Selawik	4	1			5
118   Metlakatla	116	Marshall		3			3	166	Seldovia	1				1
119   Minto	117	McGrath	2	2	2	16	22	167	Seward	6	5		5	16
120   Moose Pass	118	Metlakatla	1				1	168	Shageluk		1			1
121   Mountain Village	119	Minto	5		1		6	169				1		1
122   Naknek	120	Moose Pass	1	2			3	170	Sheldon Point	1	1		1	3
122   Naknek	121	Mountain Village	2				2	171	Shungnak	1	2			3
124   Napaskiak		_	2	1			3	172	Sitka	9	11	1	4	25
124   Napaskiak	123	Napakiak	1				1	173	Skagway	5	5		1	11
125   Nenana	124	Napaskiak	1				1	174		3	1			4
126   Newtok			2		2		4	175	Slana	1				1
128   Nikiski				1			1	176	Sleetmute		1			1
128   Nikiski	127	Nightmute		1			1	177	Soldotna	4	8	1	1	14
130   Ninilchik			3	2	12		17	178	Stebbins	3				3
130   Ninilchik	129	Nikolski	5	4	4		13	179	Sterling	6	2	9		17
131   Noatak	130	Ninilchik	1	1			2	_	•		1			1
133   North Pole   23	131	Noatak	1				1		•	1	3		5	9
133   North Pole   23			11	4	1	3	19		,	1	1		1	3
134   Northway	133	North Pole	23	1	3	6	33	183	Talkeetna	4			1	5
135   Nuiqsut	134	Northway		12										1
136   Nulato		,	8			2	32		Tanana		6	1	3	18
137 Nunapitchuk			3											1
138 Old Harbor         2         2         188 Tenakee Spr.         1         1         139 Palmer         13 6 2 3 24 189 Tetlin         1         189 Tetlin         1         1         189 Tetlin         1         1         1         189 Tetlin         1         1         1         1         1         1         190 Thorne Bay         2         3         3         1         190 Thorne Bay         2         3         1														1
139 Palmer       13       6       2       3       24       189 Tetlin       1       1       140 Paxson       2       2       1       1       6       190 Thorne Bay       2       3       1       1       190 Thorne Bay       2       3       1 <td></td> <td>*</td> <td></td> <td>2</td> <td></td> <td></td> <td>2</td> <td></td> <td></td> <td>1</td> <td></td> <td></td> <td></td> <td>1</td>		*		2			2			1				1
140 Paxson         2         2         1         1         6         190 Thorne Bay         2         3         1           141 Pedro Bay         1         1         2         191 Togiak         1         1           142 Pelican         1         1         192 Tok         9         2         2           143 Perryville         1         1         193 Toksook Bay         1         1           144 Petersburg         5         3         1         9         194 Trapper Creek         2           145 Pilot Point         2         1         3         195 Tuntutuliak         3         1           146 Platinum         1         2         1         4         196 Tununak         3         1           147 Point Hope         2         6         3         11         197 Tyonek         4         9         6           148 Point Lay         3         3         198 Unalakleet         8         5         2           149 Port Alexander         1         1         199 Unalaska         31         12         3         9			13		2	3								1
141 Pedro Bay       1       1       2       191 Togiak       1       1         142 Pelican       1       1       192 Tok       9       2       2         143 Perryville       1       1       193 Toksook Bay       1         144 Petersburg       5       3       1       9       194 Trapper Creek       2         145 Pilot Point       2       1       3       195 Tuntutuliak       3         146 Platinum       1       2       1       4       196 Tununak       3         147 Point Hope       2       6       3       11       197 Tyonek       4       9       6         148 Point Lay       3       3       198 Unalakleet       8       5       2         149 Port Alexander       1       1       1       199 Unalaska       31       12       3       9											3			5
142 Pelican       1       1       192 Tok       9       2       2         143 Perryville       1       1       193 Toksook Bay       1         144 Petersburg       5       3       1       9       194 Trapper Creek       2         145 Pilot Point       2       1       3       195 Tuntutuliak       3         146 Platinum       1       2       1       4       196 Tununak       3         147 Point Hope       2       6       3       11       197 Tyonek       4       9       6         148 Point Lay       3       3       198 Unalakleet       8       5       2         149 Port Alexander       1       1       1       199 Unalaska       31       12       3       9													1	2
143 Perryville     1     1     193 Toksook Bay     1       144 Petersburg     5     3     1     9     194 Trapper Creek     2       145 Pilot Point     2     1     3     195 Tuntutuliak     3       146 Platinum     1     2     1     4     196 Tununak     3       147 Point Hope     2     6     3     11     197 Tyonek     4     9     6       148 Point Lay     3     3     198 Unalakleet     8     5     2       149 Port Alexander     1     1     199 Unalaska     31     12     3     9		,		-				_	•		2	2.	-	13
144 Petersburg     5     3     1     9     194 Trapper Creek     2     1       145 Pilot Point     2     1     3     195 Tuntutuliak     3       146 Platinum     1     2     1     4     196 Tununak     3       147 Point Hope     2     6     3     11     197 Tyonek     4     9     6       148 Point Lay     3     3     198 Unalakleet     8     5     2       149 Port Alexander     1     1     199 Unalaska     31     12     3     9														1
145 Pilot Point     2     1     3     195 Tuntutuliak     3       146 Platinum     1     2     1     4     196 Tununak     3       147 Point Hope     2     6     3     11     197 Tyonek     4     9     6       148 Point Lay     3     3     198 Unalakleet     8     5     2       149 Port Alexander     1     199 Unalaska     31     12     3     9				3		1			•					2
146 Platinum     1     2     1     4     196 Tununak     3     1       147 Point Hope     2     6     3     11     197 Tyonek     4     9     6       148 Point Lay     3     3     198 Unalakleet     8     5     2       149 Port Alexander     1     1     199 Unalaska     31     12     3     9		_												3
147 Point Hope     2     6     3     11     197 Tyonek     4     9     6       148 Point Lay     3     3     198 Unalakleet     8     5     2       149 Port Alexander     1     1     199 Unalaska     31     12     3     9						1								3
148 Point Lay     3       149 Port Alexander     1       198 Unalakleet     8       199 Unalaska     31       12     3       9											9	6		19
149 Port Alexander         1         1         199 Unalaska         31         12         3         9						,			-					15
													Q	55
150 Port Graham 1 1 2 200 Valdez 4 12 4 2			1		1	1								22

#### Table H, (continued)

#### DEC Inventory of Active Contaminated Sites & Leaking Underground Storage Tank Sites Ordered Alphabetically by Location and Showing Priority Classifications

No.	Location	0	Medium Priority		Not Ranked	Total	No.	Location	0	Medium Priority		Not Ranked	Total
201	Wainwright	1	5	2	1	9	206	Whittier	5	5	2	2	14
202	Wales	1	1		2	4	207	Willow	6			2	8
203	Ward Cove	1		1		2	208	Wrangell	6	5	1	1	13
204	Wasilla	10	3		10	23	209	Yakutat	5	7	9		21
	White Mountain		1			1		TOTAL	1011	695	269	442	2417

Table I DEC Inventory of Active Contaminated Sites and Leaking Underground Storage Tank Sites
Ordered Alphabetically by Location

	•					Ordered Alphabetically by	
No.	Location	Site Name	Priority	No.	Location	Site Name	Priority
1	Adak	Adak ALDA-01 A. Lake Disposal Area 1	Low	61	Adak	USCG Loran C - Attu Island	High
2	Adak	Adak ALDA-02 A.Lake Disposal Area 2	Unranked		Akhiok	Sitkinak AFS	Unranked
3	Adak	Adak ALSW-01 A. Lake Seawall	Low	63	Akhiok	USCG Loran C Station - Sitkinak	Low
4	Adak	Adak ANT 1-4 Antenna Field USTs	Unranked		Akiachak	AKARNG Akiachak FSA	High
5	Adak	Adak Area 303 Release Site	Unranked	_	Akiak	AKARNG Akiak FSA	High
6	Adak	Adak BC-03 Blind/Campers Cove Firing Point		_	Akiak	Akiak Elementary School TF	High
7	Adak	Adak BI-03 Range Safety Fan	Unranked		Akiak	Akiak High School Tank Farm	High
8	Adak	Adak BI-04 Bay of Islands Impact Area	Unranked		Akiak	Akiak Kokamiut Corporation TF	Low
9	Adak	Adak C1-01 Combat Range 1 Area 01	Unranked	_	Akiak	Akiak Old City Tank Farm	High
10	Adak	Adak C4-01 Combat Range 4 Area 01	Unranked	_	Akutan	Akutan Fueling Station	Medium
11	Adak	Adak C5-01 Combat Range 5 Area 01	Unranked	_	Akutan	Akutan Power Plant	High
12	Adak	Adak C6-02 Combat Range 6 Area 02	Unranked	_	Akutan	Cape Sarichef	High
13	Adak	Adak C8-01 Combat Range 8 Area 01	Unranked		Akutan	Tigalda Island	High
14	Adak	Adak CP-01 Careful Point Impact Area	Unranked		Akutan	USCG Cape Sarichef LORAN and Light	High
15	Adak	Adak Former Power Plant Bldg T-1451	Low	75	Akutan	USCG Scotch Cap Facility	Medium
16	Adak	Adak HG-01 A. Lake Hand Grenade Range	Low	76	Alakanuk	AKARNG Alakanuk FSA	High
17	Adak	Adak JM-01 Candidate Chem. Wpns Disp.	Unranked		Aleknagik	Aleknagik Traditional Council Wash.	Medium
18	Adak	Adak LJ-01 Lake Jean Ammo Complex	Low	78	Aleknagik	BLM Red Top Mercury Retort Site	Low
19	Adak	Adak MAG-01 A. Lake Seawall Magazine	Low	79	Allakaket	ADOT&PF Allakaket Airport Fueling Fac.	High
20	Adak	Adak MI-01 A. Lake Rocket Disposal Area	Low	80	Allakaket	Allakaket School	High
21	Adak	Adak MI-02 A. Lake 40mm Impact Area	Low	81	Allakaket	City of Allakaket Diesel Tank Farm	High
22	Adak	Adak MI-03 A. Lake Mortar Impact Area	Low	82	Ambler	AKARNG Ambler Federal Scout Armory	High
23	Adak	Adak MM-04 Mt. Moffett SE Sector	Unranked		Ambler	City of Ambler Clinic	High
24	Adak	Adak MM-10A Mt. Moffett 37mm Zone 1	Unranked		Amchitka	Amchitka - Bird Cape	Low
25	Adak	Adak MM-10B Mt. Moffett 60mm Imp. A.	Unranked		Amchitka	Amchitka - COE	Low
26	Adak	Adak MM-10D Mt. Moffett Lone 81mm	Unranked		Amchitka	Amchitka – COE – MMRP	Unranked
27	Adak	Adak MM-10F Mt Moffett Impact Area	Low	87	Amchitka	Amchitka - DOE - Mud Pits	High
28	Adak	Adak MM-10G Mt Moffett Crash Site	Low	88	Amchitka	Amchitka - Hot Mix Plant	Low
29	Adak	Adak MM-10H Mt Moffett 90mm Imp. A.	Low	89	Amchitka	Amchitka - Kiriloff Dock Area	Low
30	Adak	Adak OB/OD-1 A. Lake OB/OD Disposal	Low	90	Amchitka	Amchitka - Kiriloff Point Seeps	Unranked
31	Adak	Adak RG-01 A. Lake 40mm Rifle Grenade Rge	Low	91	Amchitka	Amchitka - Mile 7 Disposal Site	Unranked
32	Adak	Adak RR-01 A. Lake HG/40mm Range Rem.	Unranked		Amchitka	Amchitka - Napalm Disposal Area	Medium
33	Adak	Adak RR-02 A. Lake Mortar Impact Area	Unranked		Amchitka	Amchitka - Navy	Low
34	Adak	Adak RR-03 A. Lake Flare Disposal Site	Unranked	_	Amchitka	Amchitka - South Bight Quarry	Medium
35	Adak	Adak SA 79 Main Road Pipeline	High	95	Amchitka	Amchitka - St. Makarius Bay Landfil	Low
36 37	Adak	Adak SA 80 Steam Plant 4	Low	96 97	Amchitka	Amchitka - Top Camp	Low
	Adak	Adak SA 82 NSGA P80/P81 Buildings	Low		Amchitka	Amchitka - Wastewater Lagoon	Low
38	Adak	Adak SA 93 WWII Mortar Impact Area	Unranked		Amchitka	Eareckson Air Station FT01	Low
39 40	Adak	Adak SA 93-01 Multiple Impact Area	Unranked		Amchitka	Eareckson Air Station FT02	Low
41	Adak	Adak SA 93-02 Eastern Impact Area	Unranked Unranked	_	Amchitka Amchitka	Eareckson Air Station FT03	Low
42	Adak Adak	Adak SA 93-03 Firing Point Adak SA 93-04 Eastern Disposal Site	Unranked	_	Amchitka	Eareckson Air Station LF15 Eareckson Air Station LF18	Unranked Unranked
43	Adak	Adak SA-93-04 Eastern Disposar Site  Adak SA-01 A. Lake Subcaliber Range	Unranked		Amchitka	Eareckson Air Station LF16  Eareckson Air Station LF24	Unranked
44	Adak	Adak South of Runway 18-36 Area	High	103	Amchitka	Eareckson Air Station LF24  Eareckson Air Station LF26	Unranked
45	Adak	Adak SWMU 17 Power Plant #3		_	Amchitka	Eareckson Air Station LF28	Unranked
46	Adak	Adak SWMU 60 Tank Farm A	8		Amchitka	Eareckson Air Station OT29	Unranked
47	Adak	Adak SWMU 60 Tank Farm B	High	107	Amchitka	Eareckson Air Station OT48	Unranked
48	Adak	Adak SWMU 62 New Housing Fuel Leak	Low	108	Amchitka	Eareckson Air Station SS05	Low
49	Adak	Agattu Island	Unranked	-	Amchitka	Eareckson Air Station SS07	Low
50	Adak	Attu Isl Military Petroleum Sites	Unranked	_	Amchitka	Eareckson Air Station SS12	Medium
51	Adak	Attu Island Military Ordnance Sites	Unranked	_	Amchitka	Eareckson Air Station SS14	Unranked
52	Adak	Cape Yakak Radio Station	Unranked	_	Amchitka	Eareckson Air Station SS23	Low
53	Adak	Great Sitkin OU 1	Unranked		Amchitka	Eareckson Air Station SS25	Medium
54	Adak	Great Sitkin OU 2	Unranked	_	Amchitka	Eareckson Air Station ST09	Low
55	Adak	Great Sitkin OU 3	Unranked		Amchitka	Eareckson Air Station ST10	Low
56	Adak	Great Sitkin OU 4	Unranked	_	Amchitka	Eareckson Air Station ST35	Medium
57	Adak	Great Sitkin OU 5	Unranked		Amchitka	Eareckson Air Station ST39	Unranked
58	Adak	Great Sitkin OU 6	Unranked	_	Amchitka	Eareckson Air Station ST44	Low
59	Adak	Ogliuga Island	Low	119	Amchitka	Eareckson Air Station ST46	High
60	Adak	Tanaga Island	Low	120	Amchitka	Eareckson Air Station ST50	Medium
~~		- aa.ga 151a11a	LUW	11	cu	12m censon in button bibo	modium

No.	Location	Site Name	Priority	No.	Location	Site Name	Priority
121	Amchitka	Eareckson Air Station ST51	Low	181	Anchorage	AIA North Terminal Gate N2	Low
	Amchitka	Eareckson AS - All Sites (For Time	Unranked		Anchorage	AIA North Terminal N3-N6 Gates	Medium
122		Accounting Only)		182			
123	Amchitka	Eareckson AS - Tank 1001-1/#71	Low	183	Anchorage	AIA Tank #8 Heating Oil	High
124	Amchitka	Eareckson AS - Tank 3049-2/#27	Low	184	Anchorage	AKANG Armory- Comb. Support Maint	Medium
125	Amchitka	Eareckson AS - Tank 3049-3/#28	Low	185	Anchorage	AKARNG Anchorage Mt. View Armory	High
126	Amchitka	Eareckson AS - Tank 3049-6/#29	Medium	186 187	Anchorage	AKARNG CSMS Lower Yard	Low
127 128	Amchitka Amchitka	Eareckson AS - Tank 3051/#8, ST044 Eareckson AS - Tank 3051-9/#35	Low High	188	Anchorage Anchorage	Alaska Airlines GSE Shop Alaska Construction & Engineering	High Unranked
129	Amchitka	Eareckson AS - Tank 3031-9/#33 Eareckson AS - Tank 452-1/#1, ST039	Low	189	Anchorage	Alaska Housing Auth Willow Park Hsg	High
130	Amchitka	Eareckson AS - Tank 452-1/#1, 51039  Eareckson AS - Tank 452-3/#02	Low	190	Anchorage	Alaska Husky Battery, Inc.	High
131	Amchitka	Eareckson AS - Tank 452-6/#4, ST036	Low	191	Anchorage	Alaska Metal Recycling	Low
132	Amchitka	Eareckson AS - Tank 490-1/#53	High	192	Anchorage	Alaska Pollution Control	Low
133	Amchitka	Eareckson AS - Tank 503-2/#74	High	193	Anchorage	Alaska Real Estate Parking Lot	High
134	Amchitka	Eareckson AS - Tank 504-1/#55	High	194	Anchorage	Alaska Rent-A-Car	High
135	Amchitka	Eareckson AS - Tank 504-2/#56	Low	195	Anchorage	Alaska Sales & Service Incorporated	High
136	Amchitka	Eareckson AS - Tank 504-3/#57	Low	196	Anchorage	Alaska Zoo	High
137	Amchitka	Eareckson AS - Tank 522-2/#75	Low	197	Anchorage	American Linen	High
138	Amchitka	Eareckson AS - Tank 614-1/#76	Low	198	Anchorage	Anchorage Chrysler Dodge Center	High
139	Amchitka	Eareckson AS - Tank 615-1/#72	Low	199	Anchorage	Anchorage Fish Hatchery	High
140	Amchitka	Eareckson AS - Tank 616-1/#68	Low	200	Anchorage	Anchorage Roofing & Contr., Inc.	Low
141	Amchitka	Eareckson AS - Tank 617-1/#67	Low	201	Anchorage	Anchorage Roofing & Contractors., Inc.	Unranked
142	Amchitka	Eareckson AS - Tank 618-2/# 6, ST034	Low	202	Anchorage	ANG Kulis Fire Rescue Station	Low
143	Amchitka	Eareckson AS - Tank 619-1/#20	Low	203	Anchorage	APU Gould Hall	High
144	Amchitka	Eareckson AS - Tank 719-1/#66	Low	204	Anchorage	ARRC - Arctic Cooperage	Unranked
145	Amchitka	Eareckson AS - Tank 729-8/#16	Low	205	Anchorage	ARRC - Broad Pass Railroad Station	Low
146	Amchitka	Eareckson AS - Tank 731-1/#69	Low	206	Anchorage	ARRC - Hurricane former UST site	Medium
147	Amchitka	Eareckson AS - Tank 753-2/#58	Low	207	Anchorage	ARRC Anchorage Terminal Reserve	Unranked
148	Amchitka	Eareckson AS - Tank 775-1/#33	Low	208	Anchorage	ARRC Anchorage Terminal Reserve GW Area	Medium
149	Amchitka	Eareckson AS - Tank ID 4014-3/#21	Low	209	Anchorage	ARRC Anch. Term. Reserve GW A. 2/3 & 4	Medium
150	Amchitka	Eareckson AS - Tank ID 749-1/#39	Low	210	Anchorage	ARRC Arctic Cooperage	Medium
151	Amchitka	Eareckson AS - Tank ID 76201-1/#46	Low	211	Anchorage	ARRC Diesel Tank Pumphouse	Low
152	Amchitka	Eareckson AS - Tank ID 76201-2/#47	Low	212	Anchorage	ARRC FuelingRack	High
153	Amchitka	Kiska Island Garrison - Oil	High	213	Anchorage	ARRC Mushroom Yard	High
154	Amchitka	Kiska Island Garrison - UXO	Unranked	214	Anchorage	ARRC North Ship Creek Yard	High
155	Amchitka	ROTHR Facility	Low	215	Anchorage	ARRC Princess/Westours	Medium
156	Anaktuvuk Pass	Alyeska PS 04 Deadleg Excavation	Low	216	Anchorage	ARRC Ship Creek RR Yard	High
157	Anaktuvuk Pass	NSB Anaktuvuk Pass Pumphouse	Low	217	Anchorage	ASD Abbott Loop Elementary School	High
158	Anchor Point	Anchor River Tesoro 2008	Medium	218	Anchorage	ASD Creekside Park Elementary School	High
159	Anchor Point	Craig's Anchor Point Garage/Salvage	High	219	Anchorage	ASD Facilities and Maintenance Complex	High
160	Anchorage	3901 Mountain View Drive	Medium	220	Anchorage	ASD Klatt Elementary School	Unranked
161 162	Anchorage	84th Avenue and Spruce Street	Unranked	221 222	Anchorage	ASD Lake Otis Elementary School	High
163	Anchorage	ADOT&PF (Napa Auto Car Care Center)	High	223	Anchorage	ASD North Star Elementary School	High
164	Anchorage Anchorage	ADOT&PF Tudor Road Maintenance Fac.  ADOTPF - Boniface Pkwy.Closure Assment.	High Unranked		Anchorage Anchorage	ASD Nunaka Valley Elementary School ASD Old Northern Lights Elementary Sch.	High Unranked
	Anchorage	ADOTPF - Bonnace Pkwy. Closure Assment.  ADOTPF -FF#1057 -Tudor Rd. Maint. Fac.	Unranked		Anchorage	ASD Rogers Park Elementary School	High
165 166	Anchorage	ADOTPF -FF#1037 - Tudof Rd. Maint. Fac.  ADOTPF - Hwy Maint Bldg Tudor Road	Unranked	226	Anchorage	ASD Scenic Park Elementary School	Low
167	Anchorage	ADOTPF - Hwy Maint Blug Tudor Road  ADOTPF - Lt. Duty Maint Boniface Hwy	Unranked	227	Anchorage	ASD Turnagain Elementary School	Low
168	Anchorage	ADOTPF - Lt. Duty Maint Bonnace Hwy ADOTPF - Silvertip Highway Maint. Sta.	Low	228	Anchorage	ASIG Pipeline 1600 C Street	High
169	Anchorage	Aero Tech Flight Service	High	229	Anchorage	ASIG Pipeline 1900 C Street	High
170	Anchorage	AFSC Former Bulk Fuel Tank Farm	Medium	230	Anchorage	ASIG Pipeline Tudor & Arctic	High
171	Anchorage	AFSC Former Fuel Vault	Low	231	Anchorage	ASRC Alaska Detroit Diesel - Allison	Medium
172	Anchorage	Agen's Automotive/Airport Road Car Storage	High	232	Anchorage	ATU North Wire Center	High
173	Anchorage	AIA - C Concourse Terminal	Medium	233	Anchorage	AWWU Operations Facility Used Oil Tank	High
174	Anchorage	AIA DOT/PF Tank #9	Medium	234	Anchorage	Baileys Rent-All	High
175	Anchorage	AIA Tank #12	Medium	235	Anchorage	Bekins Northwest	Low
176	Anchorage	AIA B-Concourse	Low	236	Anchorage	BLM Fire Island Housing	Unranked
1/0		AIA C-Concourse	High	237	Anchorage	C.R. Lewis (Used-oil and Diesel UST)	High
177	Anchorage	AIA C-Concourse					
	Anchorage Anchorage	AIA Fire Training Pits	Low	238	Anchorage	Centerpoint S/D	Low
177							Low Low

No.	Location	Site Name	Priority	No.	Location	Site Name	Priority
241	Anchorage	Chevron - #1518 (Former) - Wendy's	High	301	Anchorage	Independent Lift Truck	Low
242	Anchorage	Chevron - #2555	High	302	Anchorage	International Telecom	High
243	Anchorage	Chevron - #4115	High	303	Anchorage	Jewel Lake Dry Cleaners	High
244	Anchorage	Chevron - #5799	High	304	Anchorage	Jiffy Lube Store #2057	High
245	Anchorage	Chevron - #6097	High	305	Anchorage	JL Properties - 6301 Rosewood Street	High
246	Anchorage	Chevron - #8111	High	306	Anchorage	Kelly-Moore Paint Store & Warehouse	Medium
247	Anchorage	Chevron #8557	High	307	Anchorage	Knik Arm Power Plant	Medium
248	Anchorage	Chevron - #9014	High	308	Anchorage	Kubick Property	High
249	Anchorage	Chevron - #90430	High	309	Anchorage	Kulis ANG - Base, #3-X	Low
250	Anchorage	Chevron - #90932	High	310	Anchorage	Laidlaw Transit Inc.	Low
251	Anchorage	Chevron - #95414	High	311	Anchorage	M & M Enterprises - Wyoming Drive	Unranked
252	Anchorage	Chevron 9-6489 - Triple A Service	High	312	Anchorage	Mammoth Alaska (ARRC)	High
253	Anchorage	Chevron Facility Port of Anchorage	Medium	313	Anchorage	Marenco Inc., Mitkopf Wood Gasifier	Unranked
254	Anchorage	Chugach Mountains - Ship Creek	High	314	Anchorage	M-B Contracting East Yard	Unranked
255	Anchorage	Clitheroe Center	Unranked	315	Anchorage	M-B Contracting North Yard	Low
256	Anchorage	Contech and Culfabco	High	316	Anchorage	M-B Contracting West Yard	Unranked
257	Anchorage	Cope Street Partners (former MOA - HLB)	High	317	Anchorage	McKinley Fence Company of Alaska	High
258	Anchorage	CSX Lines, LLC (Sealand Freight Svcs Inc.)	Medium	318	Anchorage	Mike's Services	High
259	Anchorage	Cummins Northwest Inc Service Center	High	319	Anchorage	MOA-4th & Post Veh. Maint./New City Jail	High
260	Anchorage	Dean's Auto Salvage	High	320	Anchorage	MOA - Alaska Ctr for the Performing Arts	Low
261	Anchorage	DeBarr Wal-Mart	High	321	Anchorage	MOA - Anchorage Memorial Park	Low
262	Anchorage	Debenham Investments Building	Unranked	322	Anchorage	MOA - Anchorage Police Department	Low
263	Anchorage	Delta Air Lines	Low	323	Anchorage	MOA - AWWU - Anchorage Hdqtrs bldg.	High
264	Anchorage	Denali Fuel Company	High	324	Anchorage	MOA - AWWU - Operations Facility	Low
265	Anchorage	Denali Fuel Company/Nye Frontier Toyota	High	325	Anchorage	MOA - AWWU - Point Woronzof	Low
266	Anchorage	Eastern Electric, Inc.	High	326	Anchorage	MOA - AWWU Pump Station #12-UST	High
267	Anchorage	Eastwind Construction yard	High	327	Anchorage	MOA - Bering Street Maintenance Facility	Medium
268	Anchorage	Eastwind/VECO yard	Medium	328	Anchorage	MOA - Brother Francis Shelter Property	High
269	Anchorage	Era Aviation Inc	Medium	329	Anchorage	MOA - Bus Transit Facility	High
270	Anchorage	ERA Helicopters(Aviation Ctr-Blue Hanger)	Medium	330	Anchorage	MOA Central Transfer Station	High
271	Anchorage	Exploration Supply & Equipment, Inc	Low	331	Anchorage	MOA - Fire Sta #3 and Fire Veh Maint Fac	High
272	Anchorage	FAA - FIRE ISLAND VORTAC	Unranked	332	Anchorage	MOA - Fire Station #4	High
273	Anchorage	FAA - Flight Inspection Field Office	Unranked	333	Anchorage	MOA - Fire Station #6	High
274	Anchorage	FAA Anchorage Point Woronzof	Unranked	334	Anchorage	MOA - Fire Station #7	High
275	Anchorage	FAA Fire Island Station	Medium	335	Anchorage	MOA - Fire Station #8	High
276	Anchorage	FAA Flight Inspect. Field Office An	Unranked	336	Anchorage	MOA - Fire Station #9	Low
277	Anchorage	Favco, Inc.	Low	337	Anchorage	MOA - Muldoon Transit Facility	High
278	Anchorage	Flint Hills (Williams) Port of Anch	Medium	338	Anchorage	MOA - Municipal Light & Power	Medium
279	Anchorage	Former Arden Creamery	Low	339	Anchorage	MOA - ML&P Maintenance Facility	Medium
280	Anchorage	Former Chevron - #7324	High	340 341	Anchorage	MOA - Public Works Communications	High
281	Anchorage	Former Salvation Army Property	High	341	Anchorage	MOA AWWU Pump Station #31	High
282	Anchorage	Former Texaco 901 C Street (840 C Street)	High	343	Anchorage	MOA Gomboll Street Bight of Woy	High High
284	Anchorage	Former Tudor Laundromat & Dry Cleaners	High	344	Anchorage	MOA JUD Helbrygod Vists	
285	Anchorage	Frontier Tanning	Low	345	Anchorage	MOA HLB Hollywood Vista	High
	Anchorage	FUDS Campbell Crk Range & Maneuver Ar	Unranked		Anchorage	MOA Maintenance Facility	High
286		Glacier Excavating	High	347	Anchorage	MOA Maintenance Facility	High
287 288	Anchorage	Greer Tank Yard	High	348	Anchorage	MOA Merrill Field Tower Oil Spill MOA New City Jail	High High
289	Anchorage	Grizzly Bear Trailer Court Halliburton Energy Soil Disposal	Low	349	Anchorage	MOA Porcupine Pit Station	High
	Anchorage	52	Low	350	Anchorage		
290 291	Anchorage Anchorage	Hanna Car Wash (former Super Suds)	High	351	Anchorage Anchorage	MOA Public Works Department	Unranked
292		Hanson Property - Former M & M Ent.	High	352		MOA Public Works Transit Facility	High
	Anchorage	Harold's Rent-A-Truck	High	_	Anchorage	Morrison Property  Mt. McVipley Professional Building	High
293 294	Anchorage	Herricks Repair Shop	Low	353 354	Anchorage Anchorage	Mt. McKinley Professional Building Municipal Light & Power 2, Spill 1	High
294	Anchorage	Holiday Service Sta #614 (WES #5014)	Medium				Medium
295	Anchorage Anchorage	Holiday Station #620 (WES #5020) Holiday Station Store 602, (WES #5002)	High Medium	355 356	Anchorage Anchorage	Municipal Light & Power Building	Medium
296		Holiday Station Store 602, (WES #5002) Holiday Station Store 606, former Williams		357		Municipal Light & Power, Power Plant 1	High
	Anchorage Anchorage		Medium		Anchorage	National Bank of Alaska - Benson	High High
298 299		Holiday Station Store 630 / Williams Express Holiday Station # 630 (WES #5030) Overfill	Unranked Medium	358 359	Anchorage	NC Machinery Norcon Inc. King Street and 100th Avenue	
300	Anchorage	` /		360	Anchorage	Norgetown Laundry & Cleaner	Medium High
300	Anchorage	House of Harley	Low	300	Anchorage	morgetown Launury & Cleaner	пıgn

No.	Location	Site Name	Priority	No.	Location	Site Name	Priority
361	Anchorage	North Muldoon Former Gravel Pits	High	421	Anchorage	Texaco #90 901 East 15th	High
362	Anchorage	Northern Consolidators	High	422	Anchorage	Texaco - #91 Oehrlis	High
363	Anchorage	Odom Corporation (240 West 1st Avenue)	Low	423	Anchorage	Texaco - Former -1006 West 5th	High
364	Anchorage	Odom Corporation (244 Nelchina Street)	Unranked	424	Anchorage	Texaco - Oceanview - Old Seward Highway	Medium
365	Anchorage	Odom Corporation 135 South Post Road	Low	425	Anchorage	Texaco #0061, 1996 release	High
366	Anchorage	Office Depot	Unranked	426	Anchorage	Texaco -#16 Spenard Road	High
367	Anchorage	Old Seward Company	Low	427	Anchorage	Texaco #50	High
368	Anchorage	Pacific Movers	High	428	Anchorage	Texaco Service Station 63-057-0024	High
369	Anchorage	Pauls Residence	High	429	Anchorage	Thrifty Rent a Car	High
370	Anchorage	Peacock Cleaners (Anchorage)	High	430	Anchorage	Toghotthele Corporation	Low
371	Anchorage	Petro Products Office	Unranked	431	Anchorage	Totem Trailer Town	Low
372	Anchorage	Pineapple's Texaco Station	High	432	Anchorage	Tudor Centre Subdivision Tract D4	Low
373	Anchorage	Pink Elephant Car Wash	High	433	Anchorage	Tudor Square, former Toppers	High
374	Anchorage	Pizza Hut Administrative Offices	High	434	Anchorage	U-Haul of Alaska	High
375	Anchorage	Postal Facility on Arctic Blvd (formerly)	High	435	Anchorage	United Tool Rental	High
376	Anchorage	Prescott Equipment - Chipperfield	High	436	Anchorage	Unocal - #4581(former)	High
377	Anchorage	Preservative Paint Company	Unranked	437	Anchorage	Unocal - #4652 (former)	High
378	Anchorage	Providence Hospital Expansion Project	High	438	Anchorage	Unocal - #4854	High
379	Anchorage	Quality Asphalt Paving	High	439	Anchorage	Unocal - #5057 Former	High
380	Anchorage	Quality Asphalt Paving	High	440	Anchorage	Unocal - #5580 (former), Cline's Tesoro	High
381	Anchorage	Quik Lube - Brayton Drive (formerly)	High	441 442	Anchorage	USFWS Aircraft Drive Spill USGS Government Hill Site	Unranked Medium
383	Anchorage	Reeve Aleutian Airways Fuel Hydrant Regal Alaskan Hotel	Low Low	443	Anchorage Anchorage	VECO Eastwind, Inc., Former	Unranked
384	Anchorage Anchorage	Renner's Gas & Save #1	High	444	Anchorage	Wells Fargo Data Center	High
385	Anchorage	Residence - 14424 Canyon Road HHOT	High	445	Anchorage	Williams Express Store #5003	Medium
386	Anchorage	Residence-3102 West 29th Avenue HHOT	High	446	Anchorage	Williams Express Store #5003	Unranked
387	Anchorage	Residence - Jelinek Heights Subdiv.	Low	447	Anchorage	Williams Express Store #5009	Medium
388	Anchorage	Riviera Terrace mobile home park	Medium	448	Anchorage	Williams Express #5014 Overfill Bucket Spill	Unranked
389	Anchorage	Rock Partners - Dimond	Low	449	Anchorage	Williams Express Store #5021	Medium
390	Anchorage	Rusts Flying Service - Lake Hood	Low	450	Anchorage	Wizard Car Wash	High
391	Anchorage	Rust's Flying Service Jet-A AST Release	Low	451	Anchorage	World Wide Movers	High
392	Anchorage	Sand Lake Car Wash & Gas Station	High	452	Anchorage	Wrangell & E. 3rd Ave. Right-of-Way	Low
393	Anchorage	Sand Lake Cleaners	High	453	Anchorage	Wrightway Auto Carriers	High
394	Anchorage	SBA Vacant Warehouses	Unranked	454	Anchorage	Wyanski E 147 Avenue Residence	High
395	Anchorage	Scientific Fisheries	Low	455	Anchorage	Youngs Firehouse	High
396	Anchorage	Scottys Chevron	High	456	Anchorage	Z. J. Loussac Public Library	Low
397	Anchorage	Senco Alaska	High	457	Aniak	ADOT&PF Aniak Airport GW Study	High
398	Anchorage	Service America	Medium	458	Aniak	ADOT&PF Aniak Building 301	High
399	Anchorage	Shaw/TMS Anchorage Terminal	High	459	Aniak	ADOT&PF Aniak Maintenance Station	High
400	Anchorage	Ship Avenue Warehouse	High	460	Aniak	ADOT&PF Aniak Runway Apron	High
401	Anchorage	Snow White Cleaners South Park Mobile Home Park	High	461 462	Aniak	Aniak White Alice Site	High
402	Anchorage Anchorage	Spruce Park Trailer Park	High High	463	Aniak Aniak	BLM Kolmakof Mine FAA Aniak DF - UST 17-A-1	High Low
404	Anchorage	Swalling Construction Yard Site	Low	464	Aniak	FAA Aniak Maintenance Bldg. 200	Low
405	Anchorage	TAB Electric, Inc.	High	465	Aniak	FAA Aniak Rural Comm. Fac.	Low
	Anchorage	Tesoro - Garretts	High	466	Aniak	MarkAir - Aniak Airport	Low
	Anchorage	Tesoro - Northstore #11	Medium	467	Aniak	Mountain Top Mine	Low
	Anchorage	Tesoro - Northstore #14	Low	468	Anvik	Anvik Chase Enterprise Store TF	High
409	Anchorage	Tesoro - Northstore #9	Medium	469	Anvik	Anvik City Tank Farm	High
410	Anchorage	Tesoro - Olson Gas Service #2 (former)	High	470	Anvik	Anvik Commercial Co. Tank Farm	High
411	Anchorage	Tesoro - Olson Gas Services Store #1	High	471	Anvik	Anvik Former AVEC Tank Farm	High
412	Anchorage	Tesoro - Petro Products (formerly Renner's	High	472	Anvik	Anvik Iditarod Area School TF	High
413	Anchorage	Tesoro #1 Port of Anchorage	High	473	Anvik	Anvik Ingalik Native Corp TF#2	High
414	Anchorage	Tesoro #2 Port of Anchorage	Medium	474	Anvik	Anvik Ingalik Native Corp. TF#1	Low
415	Anchorage	Tesoro Northstore #5	Medium	475	Arctic Village	Arctic Village Former Power Plant	High
416	Anchorage	Tesoro Northstore #79, Formerly Garrets #1	Medium	476	Arctic Village	Arctic Village School	High
417	Anchorage	Texaco - #10	High	477	Arctic Village	Arctic Village School Standby Gen.	High
	Anchorage	Texaco - #18 (former)	High	478	Arctic Village	Arctic Village Tank Farms	High
419	Anchorage	Texaco #60 Eastchester (former)	High	479	Atka	ADOT&PF SREB - Atka	High
420	Anchorage	Texaco - #85 - Arctic	High	480	Atka	Atka AF Aux Airf'ld - Generator Bld	High

#### DEC Inventory of Active Contaminated Sites and I Ordered Alphabeticall

No.	Location	Site Name	Priority	No.	Location	Site Name	Priority
481	Atka	Atka AF Aux Airfld - Motor Pool	Low	541	Brevig Mission	USCG Port Clarence Loran Station	High
482	Atka	Atka AF Auxiliary Airfield	High	542	Buckland	Village of Buckland - Tank Farms	High
483	Atka	Atka Cape Kudugnak FUDS	High	543	Cantwell	ARRC Summit Siding	Medium
484	Atka	USCG Loran "A" Station Attu Island	High	544	Cantwell	Drashner Homestead	High
485	Atqasuk	NSB Atqasuk Old Tank Farm	Medium	545	Cantwell	FAA Summit Air Navigation Site	Unranked
486	Auke Bay	FAA Coghlan Island	Unranked	546	Cantwell	FAA Summit Flight Service Station	Low
487	Auke Bay	NOAA Juneau National Marine Fishery Lab	High	547	Cantwell	FAA Summit Former Tank Farm	Medium
488	Auke Bay	Residence - Knickerbocker Spill	High	548	Cantwell	FAA Summit NDB/RCO	Medium
489	Barrow	Barrow Drum Ravine	High	549	Cantwell	FAA Summit Radio Range	Low
490	Barrow	Barrow Elson Former Nike Facility	Low	550	Cantwell	USPS Cantwell Post Office	Unranked
491	Barrow	Barrow UIC Block 19	Medium	551	Cape Yakataga	Cape Yakataga Radio Relay Station	High
492	Barrow	BLM East Simpson #2	Unranked	552	Cape Yakataga	FAA Cape Yakataga Station	High
493	Barrow	IHS Barrow PHS Hospital	High	553	Central	BLM Alaska Fire Service Central Station	Low
494	Barrow	MarkAir - Barrow	High	554	Central	Crabbs Corner	High
495	Barrow	NARL - Airstrip Fuel Spill	Low	555	Chalkyitsik	Chalkyitsik Native Corporation Store	High
496	Barrow	NARL - Bulk Fuel Tank Farm	Low	556	Chalkyitsik	Chalkyitsik School	High
497	Barrow	NARL - Elson Lagoon	Low	557	Chalkyitsik	Chalkyitsik School Water Tk (Bladder TA)	High
498	Barrow	NARL - Middle Salt Lagoon	Low	558	Chalkyitsik	Porcupine River DEW Staging Camp	Unranked
499	Barrow	NARL - Naval Arctic Research Lab	Unranked	559	Chefornak	Chefornak Avugiak Store	High
500	Barrow	NARL - Powerhouse Fuel Spill	Low	560	Chefornak	Chefornak BIA School Tank Farm	High
501	Barrow	Point Barrow POW-M Dewline Site	Medium	561	Chefornak	Chefornak Chefarnrmute Corp. Tank Farm	High
502	Barrow	Skull Cliff LORAN Dewline / DERP	High	562	Chefornak	Chefornak Light Plant Tank Farm	Medium
503	Beaver	Beaver Generator Building Fire	High	563	Chefornak	Chefornak School Tank Farm	High
504	Beaver	Village of Beaver Tank Farms	High	564	Chenega Bay	Chenega Bay Former Tank Farm	High
505	Bethel	ADOT&PF Bethel Maintenance Facility	High	565	Chevak	AKARNG Chevak Federal Scout Armory	High
506	Bethel	AKANG Armory- Bethel OMS	Low	566	Chevak	Chevak Company Corp Tank Farm	High
507	Bethel	AKARNG Bethel New AAOF	Medium	567	Chickaloon	AT&T Alascom Sheep Mountain Relay	High
508	Bethel	AKARNG Bethel Old AAOF	High	568	Chickaloon	Glacier View Elementary School	Unranked
509	Bethel	AKARNG Bethel OMS	High	569	Chignik	Chignik Bay School	Low
510	Bethel	Bethel Airport (former)	High	570	Chignik	Chignik City Tank Farm	High
511	Bethel	Bethel Power Products	Medium	571	Chignik	Chignik City Tank Farm by Airport	High
512	Bethel	Bethel Public Works Yard	High	572	Chignik	Chignik NorQuest Plant	Medium
513	Bethel	Bethel Radio Relay Station	High	573	Chignik	Trident Seafoods-Chignik	High
514	Bethel	Bethel Utilities Corp. Power Plant	Low	574	Chignik Lake	Chignik Lake Fuel Transfer TF	High
515	Bethel	D & G Express	Low	575	Chignik Lake	Chignik Lake School Tank Farm	High
516	Bethel	FAA Bethel Flight Service Station	High	576	Chignik Lake	Chignik Lake Tribal Coun Old TF	Low
517	Bethel	Kuskokwim Inn/Long House Bethel Inn	High	577	Chiniak	Kodiak - Cape Chiniak Tracking Stat	Low
518	Bethel	North Star Gas Company - Bethel - 1993	High	578	Chiniak	Kodiak - Little Navy Annex	Unranked
519	Bettles	FAA Bettles #2 Airport - Site Wide	Unranked	579	Chitina	Chitina Power Plant	Unranked
520	Bettles	FAA Bettles Airport UST# 46-A-1	Low	580	Chitina	Kennicott Mine	High
521	Bettles	FAA Bettles Airport UST# 46-C-03 Building	Unranked	581	Chitina	Kennicott Mine Lead Paint	High
522	Bettles	FAA Bettles Airport UST# 46-C-102A	Low	582	Chitina	Kennicott Mine Monroe Tank 4(1)	High
523	Bettles	FAA Bettles Airport UST# 46-C-2	Low	583	Chitina	Strelna Roadhouse	High
524	Bettles	FAA Bettles Station - Site Wide	Unranked	584	Chitina	Trading Post Café / Chitina Saloon	High
525	Bettles	FAA Bettles Station Building 111	Low	585	Chugiak	AAA Transmission Exchange, former	High
	Bettles	FAA Bettles Station Building 603	Medium			ASD Chugiak High School Emergency	High
527	Bettles	FAA Bettles Station Living Quarters	Unranked	587	Chugiak	Chugiak Golden Wheel Amusements	Unranked
528	Bettles	NPS Bettles Employee Housing HOT - Bldg	Low	588	Chugiak	Chugiak Groundwater Contamination	Unranked
529	Bettles	NPS Bettles Employee Housing HOT - Bldg	Low	589	Chugiak	Circle S Grocery	High
530	Big Lake	ADNR Goose Bay Nike Administration	Unranked	590	Chugiak	Tesoro - Sandens Peters Creek	High
531	Big Lake	ADNR Goose Bay State Game Refuge Creek	High	591	Chugiak	Texaco - Peters Creek Texaco	High
532	Big Lake	Beaverhouse Lake Stewart Residence	High	592	Circle	Circle School - Teacher's Housing	High
533	Big Lake	Big Lake Texaco	High	593	Circle	Circle School Fuel Release	High
534	Big Lake	FAA Big Lake VORTAC Facility	Unranked	594	Circle	NPS Yukon-Charley Coal Creek Mine	Unranked
535	Big Lake	Goose Bay Dump	Unranked	595	Circle	Yukon Trading Post	High
536	Big Lake	Hourglass Lake	High	596	Clam Gulch	Kenai Kachemak Pipeline Project	High
537	Big Lake	Meadowood Mall - Big Lake	High	597	Clarks Point	Ekuk Abandoned School Generator Building	Low
538	Big Lake	Northern Eclipse LNG Plant Engine Oil Leak	High	598	Clear	Clear AFS MMRP	Low
539	Big Lake	Residence - 5100 South Dottie Lou Lane	High	599	Clear	Clear AFS Site 01 LF001	Unranked
540	Big Lake	Residence - Wasey Estate HHOT	Unranked	600	Clear	Clear AFS Site 02 LF002	Unranked

#### DEC Inventory of Active Contaminated Sites and I Ordered Alphabeticall

No.	Location	Site Name	Priority	No.	Location	Site Name	Priority
601	Clear	Clear AFS Site 06 WP006	High	661	Deadhorse	BPX Crude Oil Topping Unit South	Low
602	Clear	Clear AFS Site 13 SS012	Medium	662	Deadhorse	BPX Flow Station 1	High
603	Clear	Clear AFS Site 14 SD013	Low	663	Deadhorse	BPX Kuparuk State 7-11-12	Low
604	Clear	Clear AFS Site 15 WP014	High	664	Deadhorse	BPX Lake State 1	High
605	Clear	Clear AFS Site 17 SD017	Low	665	Deadhorse	BPX North Kuparuk State 26-12-12	Low
606	Clear	Clear AFS Site 21 DP021	Low	666	Deadhorse	BPX PBOC Generator Module (former	Low
607	Clear	Clear AFS Site 22 SS022	High	667	Deadhorse	Caribou Construction	Medium
608	Clear	Clear AFS Site 23 SS023	Unranked	668	Deadhorse	ConocoPhillips Kavik Unit 3	Low
609	Clear	Gold King Creek RRS	High	669	Deadhorse	ConocoPhillips West Sak 24	Low
610	Coffman Cove	Forest Service 3030 Road	High	670	Deadhorse	ConocoPhillips West Sak River State #3	Low
611	Cold Bay	ADOT&PF Cold Bay Airport	High	671	Deadhorse	ConocoPhillips West Sak River State 1	Low
612	Cold Bay	ADOT&PF Cold Bay Drums	Low	672	Deadhorse	Dowell Schlumberger Lease Tracts	Low
613	Cold Bay	Cold Bay Ft Randall-Asphalt Seeps	Low	673	Deadhorse	ERA Aviation Deadhorse Spill	Low
614	Cold Bay	Cold Bay Ft Randall-Beach Seep	Medium	674	Deadhorse	FAA Deadhorse Facility	High
615	Cold Bay	Cold Bay Ft Randall-E-West Runway	High	675	Deadhorse	Halliburton Otis Engineering Fac.	Low
616	Cold Bay	Cold Bay Frosty Fuel Return Pipeline Spill	High	676	Deadhorse	Juniper Creek Drill Site Fuel Dump	Low
617	Cold Bay	Cold Bay Frosty Fuel Tank Farm	High	677	Deadhorse	Peak Oilfield Service Lease Tracts 34, 39	High
618	Cold Bay	Cold Bay POL Tank Farm (ST05)	Unranked	678	Deadhorse	VECO Dalton Pad	Low
619	Cold Bay	Cold Bay White Alice Com. Site OT01	Unranked	679	Deadhorse	VECO Drilling Pad, Tracts #22, 23, 24 Deering Old Bulk Fuel Tank Farm	Unranked
620	Cold Bay	FAA Cold Bay Station	Unranked	680	Deering		Low
621	Coldfoot Coldfoot	Alvesta PS 05 20RB0 Valve Release	High Low	681 682	Deering Delta Junction	Former Utica Mine ADNR Asphalt Drum Site	High
623	Coldfoot	Alyeska PS 05 Tank Farm		683	Delta Junction		High
624	Coldfoot	FAA Chandalar Lake Facility	High High	684	Delta Junction	Alyeska PS 09 (Mainline Turbine Sump)	High Low
625	Coldfoot	Little Squaw Mining Claim Prospect Airport Lease Lot 1	High	685	Delta Junction	Alyeska PS 09 Fuel Handling Area Alyeska PS 09 Therminol Release	High
626	Copper Center	Alyeska PLMP 734 Pipe Leak	High	686	Delta Junction	Alyeska PS 09 Turbine Fuel Spill	High
627	Copper Center	Alyeska PS 12 Fuel Island Area	Low	687	Delta Junction	Buffalo Service Station	High
628	Copper Center	Alyeska PS 12 Mainline Turbine Sump	Medium	688	Delta Junction	Earl Mitchell Farm Estate	Low
629	Copper Center	Copper Center Weather Station	Low	689	Delta Junction	FAA Big Delta Station CS	High
630	Copper Center	Mountain View Gas & Liquor	High	690	Delta Junction	FAA Big Delta Station (Regulated Tanks)	Medium
631	Copper Center	Vehicle Rollover MP 83.5 Richardson Hwy	High	691	Delta Junction	Ft Greely - Gerstle River Fueling Area	High
632	Cordova	ADOT&PF Cordova Maintenance Station	Medium	692	Delta Junction	Ft Greely - Gerstle River Test Site	High
633	Cordova	ADOTPF - Cordova Maintenance Station	Low	693	Delta Junction	Gerstle River Exp. Area Bomb Range	Unranked
634	Cordova	Cooper Building	Low	694	Delta Junction	Gerstle River Exp. Area Borrow Pit1	Low
635	Cordova	Cordova Electric Coop Eyak Lake	High	695	Delta Junction	Gerstle River Exp. Area Borrow Pit3	Unranked
636	Cordova	FAA Cordova (Vehicle Fuel Pump Area)	Medium	696	Delta Junction	Gerstle River Exp. Area Drum Disposal	Low
637	Cordova	FAA - Johnstone Point VOR	Unranked	697	Delta Junction	Gerstle River Test Site	Unranked
638	Cordova	FAA - Middleton Island Fac Gulf of Alaska	High	698	Delta Junction	Haines-Fbx Pipeline MP558 Tenderfoot Crk	Medium
639	Cordova	FAA - ND Beacon Strawberry Point	Unranked	699	Delta Junction	Interior Texaco/Alaska Mechanical #1	High
640	Cordova	FAA Middleton Island	High	700	Delta Junction	New Hope Community Church HHOT	High
641	Cordova	FAA Strawberry Point	Medium	701	Delta Junction	North Delta Tank Farm	High
642	Cordova	Middleton Island	Unranked	702	Delta Junction	OK Fuel Company	Low
643	Cordova	Orca Cannery	Low	703	Delta Junction	Oklahoma Range A-10 Site	Unranked
644	Cordova	USCG Cape Hinchinbrook Lighthouse	High	704	Delta Junction	Oklahoma Range Hillbilly L. Blivit Failure	High
645	Cordova	USCG Cape Saint Elias Lighthouse	High	705	Delta Junction	Sears Creek Pump Station	Low
646	Craig	C& W Repair - Craig	Low	706	Denali Park	NPS Antimony Lode Mining - Area # 9	Medium
647	Craig	Crab Creek Vehicle Maintenance Yard	Low	707	Denali Park	NPS Banjo Mine	Unranked
648	Craig	Craig ACS FUDS	High	708	Denali Park	NPS Carib Howtay #11b-24 - Area# 10	High
649	Craig	Craig Power Plant	Low	709	Denali Park	NPS Carib Howtay #5-11a - Area # 11	High
650	Craig	USFS Heceta Island Log Trans. Fac.	High	710	Denali Park	NPS Caribou Howtay #1-6 - Area # 13	Medium
651	Deadhorse	ADOT&PF Deadhorse Blk 700 Lots 7A & 8	High	711	Denali Park	NPS Comstock #1-8 - Area # 5	High
652	Deadhorse	Alyeska OMS 135-2	Low	712	Denali Park	NPS Denali Mountain Lodge - Area # 4	High
653	Deadhorse	Alyeska PS 01 Equip. Shop Building	High	713	Denali Park	NPS Denali Nat'l Park Bldg 107	High
654	Deadhorse	Alyeska PS 01 Former Gas Tank Area	High	714	Denali Park	NPS Denali Nat'l Park C-Camp Auto Shop	Unranked
655	Deadhorse	Alyeska PS 01 Gas Compressor Bldg.	Unranked	715	Denali Park	NPS Denali Nat'l Park C-Camp A Shop UST	Medium
656	Deadhorse	Alyeska PS 01 Solar Generator	High	716	Denali Park	NPS Denali Nat'l Park C-Camp Fuel Dist	High
657	Deadhorse	Alyeska PS 01 Tank 117	Low	717	Denali Park	NPS Denali Nat'l Park DENA Dorm UHOT	Low
658	Deadhorse	Alyeska PS 01 Therminol Contamina.	Low	718	Denali Park	NPS Denali Nat'l Park Glen Creek	Low
659	Deadhorse	Alyeska PS 03 Gas Condensate Spill	Low	719	Denali Park	NPS Denali Nat'l Park Hotel Oil Spill	Medium
660	Deadhorse	Alyeska PS 03 SR Generator Spills	High	720	Denali Park	NPS Denali Nat'l Park HQ Bldg 12-13	Low

No.	Location	Site Name	Priority	No.	Location	Site Name	Priority
721	Denali Park	NPS Denali Nat'l Park HQ Bldg. 21	Unranked	781	Eagle	Alaska Freight Lines Maint. Yard	High
722	Denali Park	NPS Denali Nat'l Park HQ Bldg. 51	Medium	782	Eagle	Eagle Trading Company	High
723	Denali Park	NPS Denali Nat'l Park HQ Boiler Bldg 54	Medium	783	Eagle	NPS Airport Ramp	Unranked
724	Denali Park	NPS Denali Nat'l park Virginia City #1 & 2	High	784	Eagle River	Chevron - #1252	High
725	Denali Park	NPS Discovery # 1-3 - Area # 7	High	785	Eagle River	Eagle River Shopping Center	Unranked
726	Denali Park	NPS Eielson Visitor Ctr Denali National Park	Low	786	Eagle River	Fire Lake Flying Club	High
727	Denali Park	NPS Glacier Assoc. #1-5 - Area # 12	High	787	Eagle River	Former Sanden Fuel	Medium
728	Denali Park	NPS Gold King #1-15 - Area # 1	Unranked	788	Eagle River	Frontier Texaco (former Unocal - #5773)	High
729	Denali Park	NPS Liberty #53 - Area # 3	Low	789	Eagle River	GCI Network Facility	High
730	Denali Park	NPS Rainy Cr. #1-3 & 6-8 - Area # 2	Low	790	Eagle River	Holiday Station Store 616 (WES #5016)	Medium
731	Denali Park	NPS Stampede Mine	Unranked	791	Eagle River	Laidlaw Bus Barn	High
732	Denali Park	NPS Toklat Maint Facility Denali Park	High	792	Eagle River	MOA Anchorage Regional Landfill	High
733	Denali Park	NPS Trommel Wash Plant - Area # 8	Low	793	Eagle River	Schroeder Subdivision - Former Sanden	High
734	Dillingham	Armstrong Air	Medium	794	Eagle River	Spring Brook Vacant Property	High
735	Dillingham	Dillingham Auto	High	795	Eagle River	The Delta Companies	Low
736	Dillingham	Downtown Service Center	Low	796	Eek	AKARNG Eek Federal Scout Armory	High
737	Dillingham	IHS Kanakanak Hospital-Area 4 & SW Rec	Medium	797	Egegik	Egegik Icicle Seafoods Cannery	High
738	Dillingham	IHS Kanakanak Hospital - Area 8	Unranked	798	Egegik	Egegik Icicle Seafoods Spills	High
739	Dillingham	IHS Kanakanak Hospital - Area 9	Low	799	Egegik	Egegik Light & Power	High
740	Dillingham	IHS Kanakanak Hospital RTA - Area 10	Unranked	800	Eielson AFB	Alyeska PS 08 Manifold Building	Low
741	Dillingham	IHS Kanakanak Hospital STP - Area 3	Low	801	Eielson AFB	Alyeska PS 08 Turbine Fuel Loading	Medium
742	Dillingham	Justice Residence HHO Release	Low	802	Eielson AFB	Eielson AFB - Bldg 1146 Airfield Lt. Gener.	Medium
743	Dillingham	PenAir Hangar - Dillingham	High	803	Eielson AFB	Eielson AFB - Bldg 1307 Tank 44	Unranked
744	Dillingham	SAFE Women's Shelter	Low	804	Eielson AFB	Eielson AFB - Bldg 2375 AAFES Serv Sta.	High
745	Dillingham	UAF Bristol Bay Campus Spill	Low	805	Eielson AFB	Eielson AFB - Old Sewage Treatment Plant	High
746	Dillingham	Wood River Lodge	Medium	806	Eielson AFB	Eielson AFB (OU-1) (SS50) Blair Lakes	High
747	Dillingham	Yute Air Terminal	High	807	Eielson AFB	Eielson AFB (OU-1) (SS51) Blair Lakes	High
748	Douglas	Bear Creek Apartments HOT	High	808	Eielson AFB	Eielson AFB (OU-1) (SS52) Blair Lakes	High
749	Douglas	BLM Mayflower Island	High	809	Eielson AFB	Eielson AFB (OU-1) (ST20) Refueling Loop	High
750	Douglas	Douglas Fire Hall HOT	Low	810 811	Eielson AFB	Eielson AFB (OU-1) (ST48) Power Plant	High
751 752	Douglas	Mike's Place UST Spill	High	812	Eielson AFB	Eielson AFB (OU-1) (ST49) Bldg. 1300	High
753	Dutch Harbor Dutch Harbor	Chernofski Harbor Supply & Storage	Unranked Low	813	Eielson AFB Eielson AFB	Eielson AFB (OU-2) (DP26)T300 Sludge Pit	Unranked Unranked
754	Dutch Harbor	Driftwood Bay RRS FL009 Driftwood Bay RRS OT001		814	Eielson AFB	Eielson AFB (OU-2) (SS14) E-2 POL	High
755	Dutch Harbor	Driftwood Bay RRS SS002	Low Low	815	Eielson AFB	Eielson AFB (OU-2) (ST10) E-2 Eielson AFB (OU-2) (ST11) Bakery	Low
756	Dutch Harbor	Driftwood Bay RRS SS002  Driftwood Bay RRS SS004	Low	816	Eielson AFB	Eielson AFB(OU-2) (ST11) Bakery Eielson AFB(OU-2) (ST13) Hydrant System	High
757	Dutch Harbor	Driftwood Bay RRS SS005	Low	817	Eielson AFB	Eielson AFB (OU-2) (ST18) Old Boiler Plnt	Low
758	Dutch Harbor	Driftwood Bay RRS SS003  Driftwood Bay RRS SS007	Medium	818	Eielson AFB	Eielson AFB (OU-2) (ST18) Old Boner Pint Eielson AFB (OU-2) (ST19) JP-4 Fuel Line	High
759	Dutch Harbor	Driftwood Bay RRS SS007  Driftwood Bay RRS SS008	Low	819	Eielson AFB	Eielson AFB (OU-2) (S119) 37-4 Fuel Line Eielson AFB (OU-3) (DP44) Battery Shop	High
760	Dutch Harbor	Driftwood Bay RRS SS008  Driftwood Bay RRS SS010	Low	820	Eielson AFB	Eielson AFB (OU-3) (SS57) Bldg. 1206	High
761	Dutch Harbor	Driftwood Bay RRS SS010	Low	821	Eielson AFB	Eielson AFB (OU-3) (WP45) Photo Lab	High
762	Dutch Harbor	Driftwood Bay RRS TU012	Low	822	Eielson AFB	Eielson AFB (OU-4) (DP25) E-6 Tank Farm	High
763	Dutch Harbor	Driftwood Bay RRS WP003	Unranked	823	Eielson AFB	Eielson AFB(OU-4)(SS35)Asphalt MixArea	Medium
764	Dutch Harbor	FAA Dutch Harbor	Low	824	Eielson AFB	Eielson AFB (OU-4) (SS37)	High
765	Dutch Harbor	Ft Glenn HTRW	High	825	Eielson AFB	Eielson AFB (OU-5) (FT09) Fire Training	Unranked
	Dutch Harbor	Ft Glenn MMRP Bering Sea Bomb Target			Eielson AFB	Eielson AFB (OU-5) (LF03) Landfill	Low
767	Dutch Harbor	Ft Glenn MMRP Burial Pit	Unranked		Eielson AFB	Eielson AFB (OU-5) (LF04) Landfill & EOD	High
768	Dutch Harbor	Ft Glenn MMRP Demolition Area	Unranked		Eielson AFB	Eielson AFB (OU-6) (WP38) Ski Lodge	High
769	Dutch Harbor	Ft Glenn MMRP Idak Range	Unranked	_	Eielson AFB	Eielson AFB(SER-1)(SS61) Bldg 3213 V Ma	High
770	Dutch Harbor	Ft Glenn MMRP RC1 Alabama Creek Range	Unranked	_	Eielson AFB	Eielson AFB (SER-2) (ST56) Eng. Hill	High
771	Dutch Harbor	Ft Glenn MMRP RC1 Battery A	Unranked		Eielson AFB	Eielson AFB(SER-2)(ST58) Old QM Station	High
772	Dutch Harbor	Ft Glenn MMRP RC1 Berry Field Gun Pos.	Unranked	_	Eielson AFB	Eielson AFB(SER-2)(WP32) STP	High
773	Dutch Harbor	Ft Glenn MMRP RC1 Idak Point Battery	Unranked		Eielson AFB	Eielson AFB(SS01) Chena Research Bldg 500	Medium
774	Dutch Harbor	Ft Glenn MMRP RC1 Navy Gun Battery	Unranked	_	Eielson AFB	Eielson AFB (SS67) Garrison Slough PCBs	High
775	Dutch Harbor	Ft Glenn MMRP RC1 Provisional Battery	Unranked		Eielson AFB	Eielson AFB (SS68) (AOC 29) AAA Site	High
776	Dutch Harbor	Ft Glenn MMRP RC1 Sheep Pt Battery	Unranked		Eielson AFB	Eielson AFB Bldg. 1138 Eastern Area	High
777	Dutch Harbor	Ft Glenn MMRP RC2 Carbine Trans. Range	Unranked	_	Eielson AFB	Eielson AFB Bldg. 1301	High
778	Dutch Harbor	Ft Glenn MMRP RC2 Caronie Trans. Range	Unranked		Eielson AFB	Eielson AFB Bldg. 1301 AST	Low
779	Dutch Harbor	Ft Learnard	Unranked	_	Eielson AFB	Eielson AFB Bldg. 1301 AS1 Eielson AFB Bldg. 1303 UST	High
	Dutch Harbor	Unalga Island Navy Radio Station	Unranked		Eielson AFB	Eielson AFB Bldg. 1307 Tank 44	High
700	Dukii Halbul	Onarga Islanu Ivavy Ivaulo Station	Umanked	0+0	LICISUII AFD	Licison Al'D Diug. 1507 Talik 44	mgn

No.	Location	Site Name	Priority	No.	Location	Site Name	Priority
841	Eielson AFB	Eielson AFB Bldg. 1307 Tank A(Admin Off)	Unranked	901	Emmonak	Emmonak City Hotel/Office Tank Farm	High
842	Eielson AFB	Eielson AFB Bldg. 2196 (Maint. Shop)	High	902	Emmonak	Emmonak City Tank Farm	Low
843	Eielson AFB	Eielson AFB Bldg. 2207 Dining Hall	High	903	Emmonak	Emmonak Corporation Tank Farm	High
844	Eielson AFB	Eielson AFB Bldg. 2762/6214	High	904	Emmonak	Emmonak Fuel System	High
845	Eielson AFB	Eielson AFB Bldg. 3426 Supply Facility	High	905	Emmonak	Emmonak Grant Air Service	Low
846	Eielson AFB	Eielson AFB Bldg. 4231 AST/Bldg. 371	High	906	Emmonak	Emmonak School Tank Farm	High
847	Eielson AFB	Eielson AFB Bldg. 6128 T-133 R	Low	907	Fairbanks	229 3rd Street	High
848	Eielson AFB	Eielson AFB Fuel Pit (1994 spill at ST19)	Unranked	908	Fairbanks	314 Wendell Ave(MC Commercial Cleaners)	High
849	Eielson AFB	Eielson AFB Hangar - Bldg. 1344 Area #2	Low	909	Fairbanks	ACOE - Chena Lakes Flood Control Project	Unranked
850	Eielson AFB	Eielson AFB HazMat Area	High	910	Fairbanks	ADNR Fairbanks Div. of Forestry HOT	High
851	Eielson AFB	Eielson AFB Type III Hydrant Refueling Sys	High	911	Fairbanks	ADOT&PF Peger Road Facility	High
852	Eielson AFB	Eielson Farm Road AAA (AOC8) FUDS	High	912	Fairbanks	ADOTPF - Livengood Maintenance Station	High
853	Eielson AFB	Eielson Take Off Pad Mapco Tie-in DESC	High	913	Fairbanks	ADOTPF - Peger Rd. SEF Shop	Medium
854	Eielson AFB	MP 23.58 Eielson Pipeline Release- Manchu	High	914	Fairbanks	ADOTPF - Peger Road Maintenance Bldg	High
855	Elfin Cove	USCG Cape Spencer Light Station	Low	915	Fairbanks	AHFC Properties - 1403 22nd Avenue	Low
856	Elim	FAA - Moses Point	Unranked	916	Fairbanks	AHFC Properties - 1441 22nd Avenue	Low
857	Elim	FAA Moses Pt. Fuel Storage Area	High	917	Fairbanks	AHFC Properties - 1623 22nd Avenue	Low
858	Elim	FAA Moses Pt. Maint./Vehicle Fac.	High	918	Fairbanks	Air North (Ben Lomond)	High
859	Elim	FAA Moses Pt. Septic/Sewage Fac.	Low	919	Fairbanks	AKARNG Fairbanks OMS	High
860	Elim	FAA Moses Pt. VORTAC Burns 1 & 2	Low	920	Fairbanks	Alaska Railroad MSL Users Group	Unranked
861	Elmendorf AFB	Elmendorf - Taxiway N ( Aero Club)	Unranked	921	Fairbanks	Alaska Truck & Gear	High
862	Elmendorf AFB	Elmendorf 12" Jet Pipeline	Medium	922	Fairbanks	ARRC - Fairbanks Machine & Steel Co	Medium
863	Elmendorf AFB	Elmendorf Bldg. 10491 AFID 911	Unranked	923	Fairbanks	ARRC Fairbanks Yard	Medium
864	Elmendorf AFB	Elmendorf Bldg. 10547 STMP 407	Unranked	924	Fairbanks	ARRC Garner Section House	Low
865	Elmendorf AFB	Elmendorf Bldg. 11634 Zones Storage	Unranked	925	Fairbanks	AT&T Alascom Fairbanks Warehouse	High
866	Elmendorf AFB	Elmendorf Bldg. 13196 West Ramp Hydrant	Low	926	Fairbanks	AT&T Alascom Pedro Dome Repeater Site	High
867	Elmendorf AFB	Elmendorf Bldg. 3270 Former Power Plant	Low	927	Fairbanks	Bloom Enterprises	High
868	Elmendorf AFB	Elmendorf Bldg. 43335 HOT	Unranked	928	Fairbanks	Carrs Foodland Heating Oil Tanks	High
869	Elmendorf AFB	Elmendorf Bldg. 44775 Lower GAT/R	Unranked	929	Fairbanks	Chena Hot Springs Resort	High
870	Elmendorf AFB	Elmendorf Bldg. 8574 AFID 130-UO	Unranked	930	Fairbanks	Chena Marina Subdivision	High
871	Elmendorf AFB	Elmendorf Bldg. 9569 AFID 290/371	Unranked	931	Fairbanks	Chevron #9-2114, Former Mike's University	High
872	Elmendorf AFB	Elmendorf DP98 Bldg 18224	Unranked	932	Fairbanks	City of Fairbanks 60K Gallon AGSTs	Low
873	Elmendorf AFB	Elmendorf OU2 ST41 4 MillionGal. Hill	Unranked	933	Fairbanks	Commercial Property - 3230 Airport Way	High
874 875	Elmendorf AFB	Elmendorf OU4 FT23 Fire Training Area	Unranked	934 935	Fairbanks	Construction Machinery Inc former CJM	High
876	Elmendorf AFB Elmendorf AFB	Elmendorf OU4 SD24 Bldg. 15455	Unranked	936	Fairbanks	Cripple Creek Tire and Automotive	High
877	Elmendorf AFB	Elmendorf OU4 SD28 Bldg. 16710 Elmendorf OU4 SD29 Bldg. 16716	Unranked	937	Fairbanks	Crowley Maritime Corp.	High
878			Unranked Unranked	938	Fairbanks	Downtown Gas	Medium
879	Elmendorf AFB Elmendorf AFB	Elmendorf OU5 ST37 Diesel Fuel Line	Unranked	939	Fairbanks Fairbanks	Empire Airlines (#4)	High High
880	Elmendorf AFB	Elmendorf OU6 LF02 Disposal Site Elmendorf OU6 LF04 Bluff Landfill	Unranked		Fairbanks	Everts Storage Yard - SRC FAA - FIA - Air Traffic Control Tower	Low
881	Elmendorf AFB	Elmendorf OU6 SD15 POL Disp. Site#2	Unranked	941	Fairbanks	FAA - FIA - Headquarters Compound	Unranked
882	Elmendorf AFB	Elmendorf OU6 WP14 Sludge Disp. #1	Unranked	942	Fairbanks	FAA - FIA - VORTAC	High
883	Elmendorf AFB	Elmendorf PL81 N. Jet Pipeline	Unranked	943	Fairbanks	FAA - FIA (Fairbanks Int'l Airport)	Unranked
884	Elmendorf AFB	Elmendorf SD63	Unranked	944	Fairbanks	FAA Chandalar Lake Airport	High
885	Elmendorf AFB	Elmendorf South Apron Release	Unranked		Fairbanks	FAA Fairbanks Air Traffic Control	Unranked
	Elmendorf AFB	Elmendorf SS22 (DRMO Storage Yard)			Fairbanks	Fairbanks Sanitary Landfill	Unranked
887	Elmendorf AFB	Elmendorf SS83 Anti-Aircraft	Unranked		Fairbanks	Federal Bldg Motor Pool Equip. Bldg	Medium
888	Elmendorf AFB	Elmendorf ST32 29 USTs	Unranked		Fairbanks	FIA - AIR ARCTIC (NORTHERN	High
889	Elmendorf AFB	Elmendorf ST32 Bldg 13251 AFID 707	Low	949	Fairbanks	FIA - Alaska Aerofuel	High
890	Elmendorf AFB	Elmendorf ST36 ST66	Unranked		Fairbanks	FIA - Alaska Airlines Air Cargo -GSE- HOT	High
891	Elmendorf AFB	Elmendorf ST429 Bldg 63325	Unranked		Fairbanks	FIA - Avis Rent-A-Car	High
892	Elmendorf AFB	Elmendorf ST43 SS55 Pumphse. #3	Unranked		Fairbanks	FIA - Block 3 Lot 12 - Saupe Enterprises	High
893	Elmendorf AFB	Elmendorf ST48 Bldg 11490	Unranked		Fairbanks	FIA - Civil Air Patrol HOT	High
894	Elmendorf AFB	Elmendorf ST524 AFID 149 SATCOM Bldg.	Unranked		Fairbanks	FIA - Don Bennett Shooting Range	High
895	Elmendorf AFB	Elmendorf ST534 Boy Scout Hut HOT	Unranked		Fairbanks	FIA - Drainage Pond	High
896	Elmendorf AFB	Elmendorf ST61 Classic Owl	Unranked		Fairbanks	FIA - ERA Aviation, Inc. (#1)	High
897	Elmendorf AFB	Elmendorf ST66 Bldg 27365	Unranked		Fairbanks	FIA - Everts Air Fuel, Blk 3, Lot 1	High
898	Elmendorf AFB	Elmendorf ST69 Bldg 76520	Unranked		Fairbanks	FIA - Everts Air Fuel, Blk 3, Lot 11	High
899	Elmendorf AFB	Elmendorf ST702 Bldg 31562 STMP 495	Unranked		Fairbanks	FIA - Fire Training Pit	High
900		AKARNG Emmonak FSA	High	960	Fairbanks	FIA - Flint Hills Bulk Fuel Fac.	High

966 Fairbanks   FlA Petroleum Sales - Linocal   Modium   1967 Fairbanks   FlA Tesoro Hydrant Puel Line   High   1027 Fairbanks   Residence - Modarp Land HHOT   High   1968 Fairbanks   1964 Fairbanks   1965 Fairbanks   196	No.	Location	Site Name	Priority	No.	Location	Site Name	Priority
96.5   Fairbanks   FlA MarkAir Fairbanks Warehouse   High   1024   Fairbanks   Residence - 625 Steese Highway HHOT   High   1024   Fairbanks   Rosinece - 635 Nationa   FlA Proteom Edits - University   1025   Fairbanks   Rosidence - 635 Nationa   FlA Proteom Edits - University   1026   Fairbanks   Rosidence - 635 Nationa   FlA Proteom Edits - University   1026   Fairbanks   Rosidence - 635 Nationa   FlA Testoro AK Old Bulk Fuel   High   1028   Fairbanks   Rosidence - Machager   Hort   High   1028   Fairbanks   Rosidence - Machager   Hort   High   1028   Fairbanks   Rosidence - Machager   High   1028   Fairbanks   Rosidence - Machager   High   1028   Fairbanks   Rosidence - Machager   High   1028   Fairbanks   Rosidence - Tesparin high   Avenue   High   1028   Fairbanks   Rosidence - Tesparin high   Rosidence - Tesparin hi	961	Fairbanks	FIA - Former Mapco/Texaco Bulk Fuel	Medium	1021	Fairbanks		High
964 Fairbanks   FlA MarkAir Main Facility (Hanger)   High   1024 Fairbanks   Residence - 6th Aremes [HIOT]   Unranked   FlA Petroleum Sales - Linocal   Medium   1025 Fairbanks   Residence - 6th Aremes [HIOT]   Unranked   FlA Testor Blydram Fleal Line   High   1027 Fairbanks   Residence - 10th Areme   HIOT]   High   1027 Fairbanks   Residence - 10th Areme   HIOT]   High   1027 Fairbanks   Residence - 10th Areme   HIOT]   High   1027 Fairbanks   FlA USPN Act Carpo (HOT]   High   1027 Fairbanks   Residence - Madea plane HHOT]   High   1028 Fairbanks   FlA USPN Act Carpo (HOT]   High   1029 Fairbanks   Residence - Mead plane   High   1029 Fairbanks   Resi	962	Fairbanks	FIA - Hotfoot - Blk 3 Lots 15a & b	High	1022	Fairbanks	Residence - 4886 Drake St. HHOT	High
965 Fairbanks   FIAPessenger Terminal HOT   Low   1026 Fairbanks   Residence - 6th Avenue HHOT   Unanade   FIAPetrodom Sales - Linocal   Medium   1026 Fairbanks   Residence - Macken   High   1028 Fairbanks   Residence - Macken   High   1028 Fairbanks   Residence - Macken   Linocal   High   1028 Fairbanks   Residence - Macken   High   1028 Fairbanks   High   1028 Fairba	963	Fairbanks	FIA - MarkAir Fairbanks Warehouse	High			Residence - 6295 Steese Highway HHOT	High
1966   Fairbanks   1914 - Petroleum Sales - Lunceal   Medium   1914   1917   Fairbanks   1914 - 1916   1917   1917   1918   1917   1918   1917   1918   19	964	Fairbanks	FIA - MarkAir Main Facility (Hanger)	High			Residence - 685 Indiana Avenue	High
967 Fairbanks FIA. Tesoro AK Old Bulk Fuel High 968 Fairbanks FIA. Tesoro Hydrant Fuel Line High 969 Fairbanks FIA. Serven Hydrant Fuel Line High 969 Fairbanks FIA. Serven Hydrant Fuel Line High 969 Fairbanks FIA. Serven Hydrant Fuel Line High 970 Fairbanks Five Star Aud Care Center (Former) High 1971 Fairbanks Five Star Aud Care Center (Former) High 1972 Fairbanks Five Star Aud Care Center (Former) High 1972 Fairbanks Five Star Aud Care Center (Former) High 1973 Fairbanks Five Star Aud Care Center (Former) High 1973 Fairbanks Former Star Star Star Star Star Star Star Sta	965	Fairbanks	FIA - Passenger Terminal HOT	Low	1025	Fairbanks	Residence - 6th Avenue HHOT	Unranked
968 Farbanks FIA - USPS Air Cargo HOD 1 High 1970 Farbanks FIA - USPS Air Cargo HOD 1 High 1970 Farbanks FIA - USPS Air Cargo HOD 1 High 1970 Farbanks FIA - USPS Air Cargo HOD 1 High 1970 Farbanks FIA - USPS Air Cargo HOD 1 High 1970 Farbanks FIA - USPS Air Cargo HOD 1 High 1970 Farbanks FIA - USPS Air Cargo HOD 1 High 1970 Farbanks FIA - USPS Air Cargo HOD 1 High 1972 Farbanks FIA - USPS Air Cargo HOD 1 High 1972 Farbanks FIA - USPS Air Cargo HOD 1 High 1973 Farbanks FIA - USPS Air Cargo HOD 1 High 1974 Farbanks FIA - USP	966	Fairbanks	FIA - Petroleum Sales - Unocal	Medium	1026	Fairbanks	Residence - Ina Street Overfill	High
9.09   Fairbanks   Fix- ListPS Air Cargo (101   High   1029   Fairbanks   Royal Master Laundrette   High   1031   Fairbanks   Five Star Audic Care Center (Former)   High   1031   Fairbanks   Fix- Star Audic Care Center (Former)   High   1031   Fairbanks   Seekins Ford Lincoln-Mercury   High   1037   Fairbanks   Shannon & Weison Office Building   Unransked   Variable   Variable	967	Fairbanks	FIA - Tesoro AK Old Bulk Fuel	High			Residence - Madcap Lane HHOT	High
Flathanks	968	Fairbanks	FIA - Tesoro Hydrant Fuel Line	High			Residence Teegardin 9th Avenue	High
1971   Fairbanks   FMUS - Public Works   High   1031   Fairbanks   Seckins Ford-Lincols-Mercury   High   1034   Fairbanks   FMUS - Public Works   High   1035   Fairbanks   FMUS - Public Works   High   1035   Fairbanks   FAUS - Public Works   High   1035   Fairbanks   Former Denial Hementary School HOT   High   1035   Fairbanks   Former Email Hementary School HOT   High   1035   Fairbanks   Former Email Hementary School HOT   High   1035   Fairbanks   Former Swamil Site   Low   1037   Fairbanks   Former Swamil Site   Low   1037   Fairbanks   Former Swamil Stite   Low   1037   Fairbanks   Former Universal Recycling (Fairbanks)   Medium   1035   Fairbanks   Former Universal Recycling (Fairbanks)   Medium   1037   Fairbanks   Former Universal Recycling (Fairbanks   Low   1037   Fairbanks   Former Universal Recycling (Fairbanks   Low   1037   Fairbanks   For Morging (2P)   Fairbanks   Fairbanks   For Mil Processing Facility   High   1039   Fairbanks   Fai	969	Fairbanks	FIA - USPS Air Cargo HOT	High			Royal Master Laundrette	High
1972 Fairbanks	970	Fairbanks	Five Star Auto Care Center (Former)	High	1030	Fairbanks	Saupe Enterprises, Inc.	High
973 Fairbanks Former Demail Elementary School HOT High 1035 Fairbanks Former Demail Elementary School HOT High 1076 Fairbanks Former Endmarks City Dump Medium 1035 Fairbanks Sourdough Fuel/Tanana Partoleum, Inc. High 1076 Fairbanks Former Sawmill Sire Low 1076 Fairbanks Former Sawmill Sire Low 1077 Fairbanks Former Sawmill Sire Low 1078 Fairbanks Former Universal Recycling (Fairbanks) Medium 1078 Fairbanks Former Universal Recycling (Fairbanks) Medium 1078 Fairbanks Former Universal Recycling (Fairbanks) Medium 1078 Fairbanks For Mill Processing Fairbanks For Mill Proce	971	Fairbanks		High	1031	Fairbanks	Seekins Ford Injection Well	High
1974   Fairbanks   Former Denali Elementary School HOT   High   1034   Fairbanks   Sourdough Fuel (Former Fbks, Fuel)   High   1975   Fairbanks   Former Starbanks   Former Starbanks   Low   1036   Fairbanks   Former Starbanks   Former Starbanks   Low   1036   Fairbanks   Former Starbanks   High   1036   Fairbanks   Sourdough Fuel (Tamana Petroleum Inc   High   1036   Fairbanks   Sourdough Fuel (Tamana Petroleum Inc   High   1036   Fairbanks   Sourdough Fuel (Tamana Petroleum Inc   High   1036   Fairbanks   Former Starbanks   Former Starbanks   High   1046   Fairbanks   Former Starbanks   Former Starbanks   High   1046   Fairbanks   Tesoror - Discount Truck Stop #101   High   1047   Fairbanks   Tesoror - Northstore #104   Low   1048   Fairbanks   Tesoro Northstore #104   Low   1048   Fairbanks   Tesoro Northstore #104   Low   1048   Fairbanks   Tesoro Northstore #104   High   1049   Fairbanks   Tesoro Northstore #104   Unranked   1049   Fairbanks		Fairbanks	FMUS - Public Works	High			Seekins Ford-Lincoln-Mercury	High
975 Fairbanks Former Fairbanks City Dump 976 Fairbanks Former Sawmill Site 977 Fairbanks Former Universal Recycling (Fairbanks) 978 Fairbanks Former Universal Recycling (Fairbanks) 978 Fairbanks Former Universal Recycling (Fairbanks) 979 Fairbanks Former Universal Recycling (Fairbanks) 970 Fairbanks Former Universal Recycling (Fairbanks) 970 Fairbanks Former Universal Recycling (Fairbanks) 971 Fairbanks Former Universal Recycling (Fairbanks) 972 Fairbanks Former Universal Recycling (Fairbanks) 973 Fairbanks Former Universal Recycling (Fairbanks) 974 Fairbanks Gaina Tire 975 Fairbanks Gaina Tire 976 Fairbanks Gold Hill Liquor and Grocery High 977 Fairbanks Greer Tank & Welding, Inc. 978 Fairbanks Greer Tank & Welding, Inc. 979 Fairbanks Greer Tank & Welding, Inc. 970 Fairbanks Greer Tank & Welding, Inc. 970 Fairbanks Greer Tank & Welding, Inc. 971 Fairbanks Greer Tank & Welding, Inc. 972 Fairbanks Greer Tank & Welding, Inc. 973 Fairbanks Greer Tank & Welding, Inc. 974 Fairbanks Greer Tank & Welding, Inc. 975 Fairbanks Greer Tank & Welding, Inc. 976 Fairbanks Greer Tank & Welding, Inc. 977 Fairbanks Greer Tank & Welding, Inc. 978 Fairbanks Greer Tank & Welding, Inc. 979 Fairbanks Greer Tank & Welding, Inc. 970 Fairbanks Greer Tank & Welding, Inc. 970 Fairbanks Greer Tank & Welding, Inc. 971 Fairbanks Greer Tank & Welding, Inc. 972 Fairbanks Greer Tank & Welding, Inc. 973 Fairbanks Greer Tank & Welding, Inc. 974 Fairbanks Greer Tank & Welding, Inc. 975 Fairbanks Greer Tank & Welding, Inc. 976 Fairbanks Greer Tank & Welding, Inc. 977 Fairbanks Greer Tank & Welding, Inc. 978 Fairbanks Greer Tank & Welding, Inc. 979 Fairbanks Greer Tank & Welding, Inc. 970 Fai	973	Fairbanks	FNSB - Old Main School	High			Shannon & Wilson Office Building	Unranked
1976   Fairbanks   Former Sawmill Site   Low   1036   Fairbanks   Sourdough Fuel/Tamana Petroleum.lne   High   1978   Fairbanks   Former Minier Stephane   High   1979   Fairbanks   For Wainwright (2P) Farmer's Loop   Unranked   1980   Fairbanks   For Mill Processing Facility   High   1981   Fairbanks   Fred Meyer Fairbanks   Unranked   1982   Fairbanks   Fred Meyer Fairbanks   Unranked   1982   Fairbanks   Fred Meyer Fairbanks   Unranked   1981   Fairbanks   Fred Meyer Fairbanks   Unranked   1982   Fairbanks   Gafflew, Road Area-Wide   High   1983   Fairbanks   Gafflew, Road Area-Wide   High   1984   Fairbanks   Gafflew, Road Area-Wide   High   1985   Fairbanks   Gold Hill Liquor and Grocery   High   1986   Fairbanks   Gold Hill Transfer Site   High   1986   Fairbanks   Grant Mine Site   High   1987   Fairbanks   Great Tank & Welding, Inc.   High   1988   Fairbanks   Great Tank & Welding, Inc.   High   1989   Fairbanks   GyPLA Gas Turbine Publiding   Unranked   1989   Fairbanks   GyPLA Gas Turbine Publiding   Unranked   1989   Fairbanks   Hub Gas Station   High   1991   Fairbanks   Hub Gas Station   High   1991   Fairbanks   Hub Gas Station   High   1991   Fairbanks   Lacky Stordough   Medium   1992   Fairbanks   Lacky Stordough   Medium   1994   Fairbanks   Lacky Stordough   Medium   1995   Fairbanks   Lacky Stordough   Medium   1996   Fairbanks   Medium   Medium   1997   Fairbanks   Lacky Stordough   Medium   1998   Fairbanks   Lacky Stordough   Medium   1999   Fairbanks   Medium   Medium   1990   Fairbanks   Hub Gas Station   High   1991   Fairbanks   Lacky Stordough   Medium   1992   Fairbanks   Lacky Stordough   Medium   1994   Fairbanks   Medium   Medium   1995   Fairbanks   Medium   Medium   1996   Fairbanks   Lacky Stordough   Medium   1997   Fairbanks   Medium   Medium   1998   Fairbanks   Medium   Medium   1999   Fairbanks   Hub Gas Station   High   1901   Fairbanks   Medium   Medium   Medium   1902   Fairbanks   Medium		Fairbanks	Former Denali Elementary School HOT	High			Sourdough Fuel (Former Fbks. Fuel)	High
1977   Fairbanks   Fi Wainwight (2Pi Famer's Loop   Unranked   1978   Fairbanks   Fi Wainwight (2Pi Famer's Loop   1978		Fairbanks	Former Fairbanks City Dump	Medium			Sourdough Fuel/Tanana Petroleum, Inc.	High
978   Fairbanks   Ft Wainwright (2P) Farmer's Loop   Unranked   1038   Fairbanks   Fox Mill Processing Facility   High   1049   Fairbanks   Freed Meyer Fairbanks   Unranked   1040   Fairbanks   Freed Meyer Fairbanks   Unranked   1041   Fairbanks   Freed Meyer Fairbanks   Freed Meyer Fairbanks   Unranked   1041   Fairbanks   Tessor - Northstore #105   Medium   1042   Fairbanks   Tessor - Northstore #105   Medium   1042   Fairbanks   Tessor - Northstore #105   Medium   1043   Fairbanks   Tessor - Northstore #104   High   1044   Fairbanks   Tessor - Northstore #104   High   1045   Fairbanks   Unable Medium   1045   Fairbanks   Unab								
1939								
Pairbanks   Fried Meyer Fairbanks   Unranked								
981 Fairbanks   Giant Free   High   1042   Fairbanks   Green Fank Road Area-Wide   High   1042   Fairbanks   Green Fank Road Area-Wide   High   1043   Fairbanks   Green Fank Road Road Road Road Road Road Road Road				**				
982 Fairbanks Gaffney Road Area-Wide High 1983 Fairbanks Giant Tire High 1984 Fairbanks Gold Hill Liquor and Grocery High 1985 Fairbanks Gold Hill Liquor and Grocery High 1986 Fairbanks Gold Hill Liquor and Grocery High 1986 Fairbanks Grean Mine Site High 1987 Fairbanks Grean Mine Site High 1987 Fairbanks Grean Road Fairba			Fred Meyer Fairbanks					
981 Fairbanks Gidnt Tire High 1043 Fairbanks Tesoro Northstore #104 High 1045 Fairbanks Gold Hill Liquor and Grocery High 1045 Fairbanks Gold Hill Liquor and Grocery High 1045 Fairbanks Gold Hill Liquor and Grocery High 1046 Fairbanks Tesoro-Interior Fuel Unranked 1047 Fairbanks Grant Mine Site High 1047 Fairbanks Grant Mine Site High 1048 Fairbanks Grant Mine Site High 1049 Fairbanks Greet Tank & Welding, Inc. High 1049 Fairbanks Greet Tank & Welding, Inc. High 1049 Fairbanks Greet Tank & Welding, Inc. High 1049 Fairbanks Greet Grant & Welding, Inc. High 1049 Fairbanks UAF Geist Road Well Unranked 1049 Fairbanks UAF Geist Road Well Unranked 1049 Fairbanks UAF Geist Road Well Unranked 1050 Fairbanks US Travel Systems, Former High 1051 Fairbanks US Travel Systems, Former High 1053 Fairbanks US Travel Systems, Former High 1054 Fairbanks UAF Geist Road Mell 1055 Fairbanks US Travel Systems, Former 1055 Fairbanks UAF Geist Road Mell 1055 Fairbanks US Travel Systems, Former 1056 Fairbanks UAF Geist Road Mell 1055 Fairbanks US Travel Systems, Former 1057 Fairbanks UAF Geist Road Mell 1055 Fairbanks US Travel Systems, Former 1058 Fairbanks World Wide Movers 1058 Fairbanks World Wide Movers 1059 Fairbanks World Wide Movers 1050 Fairbanks World Wide Movers 1050 Fairbanks World Wide Movers 1050 Fai								
984 Fairbanks Gold Hill Liquor and Grocery High 985 Fairbanks Gold Hill Transfer Site High 986 Fairbanks Greer Tank & Welding, Inc. 987 Fairbanks Greer Tank & Welding, Inc. 988 Fairbanks Greer Tank & Welding, Inc. 989 Fairbanks Greer Tank & Welding, Inc. 980 Fairbanks Greer Tank & Welding, Inc. 980 Fairbanks Greer Tank & Welding, Inc. 981 Fairbanks Greer Tank & Welding, Inc. 982 Fairbanks Greer Tank & Welding, Inc. 983 Fairbanks Hub Gas Station 984 Fairbanks Hub Gas Station 985 Fairbanks Hub Gas Station 986 Fairbanks Hub Gas Station 987 Fairbanks Hub Gas Station 987 Fairbanks Hub Gas Station 988 Fairbanks Hub Gas Station 998 Fairbanks Hub Gas Station 990 Fairbanks Hub Gas Station 991 Fairbanks Hub Gas Station 992 Fairbanks Kookk Feed and Fuel 993 Fairbanks Kookk Feed and Fuel 994 Fairbanks Lacky Sourdough Medium 995 Fairbanks Lacky Sourdough Medium 996 Fairbanks Lacky Sourdough Medium 997 Fairbanks Mat-Su Trainor Gate Rd. Bus Barn 998 Fairbanks Megarian Industrial Technology, Inc 998 Fairbanks Megarian Industrial Technology, Inc 999 Fairbanks Megarian Industrial Technology, Inc 999 Fairbanks My Dome AFS - Bldg, 1001 UST SS08 1000 Fairbanks Murphy Dome AFS - Bldg, 1001 UST SS08 1001 Fairbanks Murphy Dome AFS - Landfill No. 1 1002 Fairbanks Murphy Dome AFS - Landfill No. 2 1003 Fairbanks Murphy Dome AFS - WAA #3 1004 Fairbanks Murphy Dome AFS - WAA #3 1005 Fairbanks Murphy Dome AFS - WAA #3 1006 Fairbanks Murphy Dome AFS - WAA #3 1007 Fairbanks North Star Terminal #2 1008 Fairbanks North Star Terminal #2 1009 Fairbanks North Star Terminal #2 1009 Fairbanks North Star Terminal #2 1009 Fairbanks North Star Terminal #3 1009 Fairbanks North Sta			3					
Patirbanks   Gold Hill Transfer Site   High   High   High   Fairbanks   Grant Mine Site   High   H								
986 Fairbanks Grant Mine Site High 987 Fairbanks Greer Tank & Welding, Inc. 988 Fairbanks Greer Tank & Welding, Inc. 989 Fairbanks Greer Tank & Welding Unranked 989 Fairbanks Greer Tank & Welding Unranked 980 Fairbanks Hu & H. Contractors, Inc 990 Fairbanks Hu & Gas Station 991 Fairbanks Hu & Gas Station 992 Fairbanks Hu & Gas Station 993 Fairbanks Hu & Gas Station 994 Fairbanks Kavak Building Property 995 Fairbanks Kavak Building Property 996 Fairbanks Kavak Building Property 997 Fairbanks Kobuk Feed and Fuel 998 Fairbanks Kobuk Feed and Fuel 999 Fairbanks Kobuk Feed and Fuel 990 Fairbanks Martsu Trainor Gate Rd. Bus Barn 990 Fairbanks Martsu Trainor Gate Rd. Bus Barn 990 Fairbanks McCall Property 990 Fairbanks McCall Property 990 Fairbanks McCall Property 990 Fairbanks McCall Property 991 Fairbanks McCall Property 992 Fairbanks McCall Property 993 Fairbanks McCall Property 994 Fairbanks McCall Property 995 Fairbanks McCall Property 996 Fairbanks McCall Property 997 Fairbanks McCall Property 998 Fairbanks McCall Property 999 Fairbanks McCall Property 990 Fairbanks McCall Property 990 Fairbanks McCall Property 991 Fairbanks McCall Property 992 Fairbanks McCall Property 993 Fairbanks McCall Property 994 Fairbanks McCall Property 995 Fairbanks McCall Property 996 Fairbanks McCall Property 997 Fairbanks McCall Property 998 Fairbanks McCall Property 999 Fairbanks McCall Property 999 Fairbanks McCall Property 990 Fairbanks McCall Property 990 Fairbanks McCall Property 990 Fairbanks McCall Property 990 Fairbanks McCall Property 991 Fairbanks McCall Property 992 Fairbanks McCall Property 993 Fairbanks McCall Property 994 Fairbanks McCall Property 995 Fairbanks McCall Property 996 Fairbanks McCall Property 997 Fairbanks McCall Property 998 Fairbanks McCall Property 999 Fairbanks McCall Property 999 Fairbanks McCall Property 990 Fairbanks McCa			. ,	* /				Unranked
987 Fairbanks Greer Tank & Welding, Inc. High 1047 Fairbanks UAF Ballaine Lake Landfill Unranked 1048 Fairbanks GVEA Gas Turbine Building Unranked 1049 Fairbanks UAF Geist Road Well Unranked 1049 Fairbanks University Car Care Center (Williams #5026) High 1050 Fairbanks University Car Care Center (Williams #5026) High 1051 Fairbanks University Park Condos Spill High 1052 Fairbanks University Park Condos Spill High 1053 Fairbanks University Park Condos Spill High 1052 Fairbanks University Park Condos Spill High 1052 Fairbanks University Park Condos Spill High 1053 Fairbanks University Park Condos Spill High 1052 Fairbanks University Park Condos Spill High 1053 Fairbanks University Park Condos Spill High 1053 Fairbanks Ward Wide Movers High 1055 Fairbanks World Wide Movers High 1056 Fi Greely Fi Greely High 1056 Fi Greely Fi Greely SmDC Asphalt Disposal Low 1056 Fi Greely Fi Greely SmDC Asphalt Disposal Low 1056 Fi Greely Fi Greely SmDC Bidg 615 Fi Greely SmDC Bidg 615 High 1056 Fi Greely Fi Greely SmDC Bidg 615 High 1056 Fi Greely Fi Greely SmDC Bidg 615 High 1056 Fi Greely Fi Greely SmDC Nuclear Reactor SmI A Unranked 1056 Fi Greely Fi Greely SmDC Nuclear Reactor SmI A Unranked 1056 Fi Greely Fi Greely SmDC Nuclear Reactor SmI A Unranked 1056 Fi Greely Fi Greely SmDC P. 105 Point Figh 1056 Fi Greely Fi Greely SmDC P. 105 Point Figh 1057 Fi Greely Fi Greely SmDC P. 105 Point Figh 1057 Fi Greely Fi Greely SmDC P. 105 Point Figh 1057 Fi Greely Fi Greely SmDC P. 105 Point Figh 1057 Fi Greely Fi Greely								
988 Fairbanks   GVEA Gas Turbine Building   Unranked   1048 Fairbanks   UAF Geist Road Well   Unranked   1049 Fairbanks   University Car Care Center (Williams #5026)   High   1049 Fairbanks   University Park Condos Spill   High   1049 Fairbanks   University Park Condos Spill   High   1059 Fairbanks   University Park Condos Spill   High   1059 Fairbanks   University Park Condos Spill   High   1059 Fairbanks   University Park Condos Spill   High   1051 Fairbanks   UNIVERSITY Park Condos Spill   High   1052 Fairbanks   UST Tavel Systems, Former   High   1053 Fairbanks   UST Tavel Systems, Former   High   1053 Fairbanks   UST Tavel Systems, Former   High   1054 Fairbanks   USP - General Mail Facility   High   1054 Fairbanks   USP - General Mail Facility   High   1054 Fairbanks   USP - General Mail Facility   High   1054 Fairbanks   Wangas (Saburban Propane)   High   1054 Fairbanks   World Wide Movers   High   1054 Fairbanks   World Wide Movers   High   1055 Fairbanks   World Wide Movers   High   1056 Fit Greely   Ft Greely Baeles Range Facility   Unranked   1057 Fit Greely Baeles Range Facility   Unranked   1058 Fit Greely   Ft Greely Baeles Range Facility   Unranked   1058 Fit Greely   Ft Greely Baeles Range Facility   Unranked   1058 Fit Greely   Ft Greely Baeles Range Facility   Unranked   1058 Fit Greely   Ft Greely Baeles Range Facility   Unranked   1058 Fit Greely   Ft Greely Baeles Range Facility   Unranked   1058 Fit Greely   Ft Greely Baeles Range Facility   Unranked   1058 Fit Greely   Ft Greely Baeles Range Facility   Unranked   1058 Fit Greely   Ft Greely Baeles Range Facility   Unranked   1058 Fit Greely   Ft Greely Baeles Range Facility   High   1060 Fit Greely   Ft Greely SMDC Radge 615   High   1060 Fit Greely   Ft Greely SMDC Radge 615   High   1060 Fit Greely   Ft Greely SMDC Radge 615   High   1060 Fit Greely   Ft Greely SMDC Radge 615   High   1060 Fit Greely   Ft Greely SMDC Radge 615   High   1060 Fit Greely   Ft Greely SMDC P. 102 POL Storage   High   1060 Fit Greely   Ft Greely SMDC P. 102 P							• /	
Fairbanks   H.& H. Contractors, Inc   High   1049   Fairbanks   University Car Care Center (Williams #5026)   High   1059   Fairbanks   Hub Gas Station   High   1050   Fairbanks   University Park Condos Spill   High   1050   Fairbanks   University Park Condos Spill   High   1051   Fairbanks   University Park Condos Spill   High   1052   Fairbanks   University Park Condos Spill   High   1052   Fairbanks   University Park Condos Spill   High   1052   Fairbanks   University Park Condos Spill   High   1054   Fairbanks   University Park Condos Spill   High   1055   Fairbanks   University Park Condos Spill   High   1055   Fairbanks   University Park Condos Spill   High   1055   Fairbanks   University Park Condos Spill   High   1054   Fairbanks   University Park Condos Spill   High   1055   Fairbanks   University Park Condos Spill   High   1065   Fairbanks   University Park Condos Spill   High   1065   Fairbanks   University Park Condos Spill   High   10			***	**				
Fairbanks   Hub Gas Station   High   Interior Fuels Company Tanks   Unranked   Unranke								
Pairbanks   Interior Fuels Company Tanks   Unranked   1051   Fairbanks   UST Tavel Systems, Former   High   1052   Fairbanks   Kavak Building Property   Unranked   1052   Fairbanks   Van Gas (Suburban Propane)   High   1053   Fairbanks   Van Gas (Suburban Propane)   High   1054   Fairbanks   Van Gas (Suburban Propane)   High   1054   Fairbanks   Van Gas (Suburban Propane)   High   1054   Fairbanks   Van Gas (Suburban Propane)   High   1055   Fairbanks   Willner's Texaco Bulk Fuel Plant   High   1055   Fairbanks   Willner's Texaco Bulk Fuel Plant   High   1055   Fairbanks   Willner's Texaco Bulk Fuel Plant   High   1055   Fairbanks   World Wide Movers   High   1055   Fairbanks   World Wide Movers   High   1055   Fairbanks   Morall Property   Unranked   1057   Fairbanks   Morall Property   Unranked   1057   Fairbanks   Megarian Industrial Technology, Inc   High   1058   Ft Greely   Ft Greely Barvis Cr Munitions Burial Area   Unranked   1001   Fairbanks   Miller Salvage, Inc. (MSI)   High   1059   Ft Greely   Ft Greely SMDC Asphalt Disposal   Low   1002   Fairbanks   Murphy Dome AFS - Bulg 1001 UST SS08   Low   1061   Ft Greely   Ft Greely SMDC Bidg, 606 PP   Low   1002   Fairbanks   Murphy Dome AFS - Landfill No. 1   Low   1061   Ft Greely   Ft Greely SMDC Bidg, 606 PP   Low   1064   Ft Greely   Ft Greely SMDC Bidg, 615   High   1064   Ft Greely   Ft Greely SMDC CRITC Modular Bidg)   High   1064   Ft Greely   Ft Greely SMDC CRITC Modular Bidg)   High   1066   Ft Greely   Ft Greely SMDC Doublear Reactor SM1 A Unranked   1007   Fairbanks   Murphy Dome AFS - WAA #3   High   1066   Ft Greely   Ft Greely SMDC P. 102 POL Storage   High   1067   Ft Greely   Ft Greely SMDC P. 102 POL Storage   High   1067   Ft Greely   Ft Greely SMDC P. 102 POL Storage   High   1067   Ft Greely   Ft Greely SMDC P. 130 P. 48 Bidg 626   Low   1070   Fairbanks   North Star Ter			,					
Post								
Pairbanks   Lakeview Road Drum Site   High   1053   Fairbanks   Lakeview Road Drum Site   High   1054   Fairbanks   Lakeview Road Drum Site   High   1055   Fairbanks   Lakeview Road Drum Site   High   1055   Fairbanks   World Wide Movers   High   1055   Fairbanks   World Wide Movers   High   1055   Fairbanks   World Wide Movers   High   1056   Fairbanks   Megarian Industrial Technology, Inc   High   1056   Fairbanks   Megarian Industrial Technology, Inc   High   1056   Fairbanks   Murphy Dome AFS - Bidg, 1001 UST SS08   Low   1060   Fairbanks   Murphy Dome AFS - Bidg, 1001 UST SS08   Low   1060   Fairbanks   Murphy Dome AFS - Bidg, 1001 UST SS08   Low   1060   Fairbanks   Murphy Dome AFS - Landfill No. 2   High   1062   Fairbanks   Murphy Dome AFS - Landfill No. 2   High   1062   Fairbanks   Murphy Dome AFS - WAA #2   Low   1063   Fairbanks   Murphy Dome AFS - WAA #2   Low   1065   Fairbanks   Northsanks   North Star Terminal #2   Low   1065   Fairbanks   North Star Terminal #2   High   1066   Fairbanks   North Star Terminal #2   High   1070   Fairbanks   North Star Terminal Building 23   High   1071   Fairbanks   North Star Terminal, Building 23   High   1072   Fairbanks   Princess Tours   High   1076   Fairbanks   Princess Tours   High   1077   Fairbanks   Princess Tours   High   1078   Fairbanks   P								
Post   Fairbanks   Lakeview Road Drum Site   High   1054   Fairbanks   Willner's Texaco Bulk Fuel Plant   High   1055   Fairbanks   MarSu Trainor Gate Rd. Bus Barn   High   1055   Fairbanks   World Wide Movers   High   1056   Fairbanks   McCall Property   Unranked   1057   Fi Greely   Fi Greely BLDG. 663 TANK #448   Low   1058   Fairbanks   Megarian Industrial Technology, Inc   High   1058   Fi Greely   Fi Greely Bales Range Facility   Unranked   1058   Fi Greely   Fi Greely Jarvis Cr Munitions Burial Area   Unranked   1058   Fi Greely   Fi Greely Jarvis Cr Munitions Burial Area   Unranked   1058   Fi Greely   Fi Greely Jarvis Cr Munitions Burial Area   Unranked   1058   Fi Greely   Fi Greely Jarvis Cr Munitions Burial Area   Unranked   1059   Fi Greely   Fi Greely Jarvis Cr Munitions Burial Area   Unranked   1058   Fi Greely   Fi Greely Jarvis Cr Munitions Burial Area   Unranked   1058   Fi Greely   Fi Greely Jarvis Cr Munitions Burial Area   Unranked   1058   Fi Greely   Fi Greely Jarvis Cr Munitions Burial Area   Unranked   1058   Fi Greely   Fi Greely Jarvis Cr Munitions Burial Area   Unranked   1058   Fi Greely   Fi Greely Jarvis Cr Munitions Burial Area   Unranked   1058   Fi Greely   Fi Greely Jarvis Cr Munitions Burial Area   Unranked   1059   Fi Greely Jarvis Cr Munitions Burial Area   Unranked   1058   Fi Greely   Fi Greely Jarvis Cr Munitions Burial Area   Unranked   1058   Fi Greely   Fi Greely Jarvis Cr Munitions Burial Area   Unranked   1058   Fi Greely   Fi Greely Jarvis Cr Munitions Burial Area   Unranked   1058   Fi Greely   Fi Greely Jarvis Cr Munitions Burial Area   Unranked   1058   Fi Greely   Fi Greely Jarvis Cr Munitions Burial Area   Unranked   1058   Fi Greely   Fi Greely Jarvis Cr Munitions Burial Area   Unranked   1058   Fi Greely   Fi Greely Jarvis Cr Munitions Burial Area   Unranked   1058   Fi Greely Jarvis Cr Munitions Burial Area   Unranked   1058   Fi Greely Jarvis Cr Munitions Burial Area   Unranked   1058   Fi Greely Jarvis Cr Munitions Burial Area   Unranked   1058   Fi Gre							,	
Post   Fairbanks   Lucky Sourdough   Medium   High								
996 Fairbanks Mat-Su Trainor Gate Rd. Bus Barn High 997 Fairbanks McCall Property Unranked 998 Fairbanks Megarian Industrial Technology, Inc 998 Fairbanks Megarian Industrial Technology, Inc 999 Fairbanks Miller Salvage, Inc. (MSI) High 1000 Fairbanks Miller Salvage, Inc. (MSI) High 1001 Fairbanks Murphy Dome AFS - Bldg, 1001 UST SS08 1002 Fairbanks Murphy Dome AFS - Bldg, 1001 UST SS08 1002 Fairbanks Murphy Dome AFS - Fuel Strge&WAA #1 1003 Fairbanks Murphy Dome AFS - Landfill No. 1 1004 Fairbanks Murphy Dome AFS - Landfill No. 2 1005 Fairbanks Murphy Dome AFS - Landfill No. 2 1006 Fairbanks Murphy Dome AFS - WAA #2 1007 Fairbanks Murphy Dome AFS - WAA #3 1008 Fairbanks Murphy Dome AFS - WAA #3 1009 Fairbanks Murphy Dome AFS - WAA #3 1009 Fairbanks NC Machinery Company High 1000 Fairbanks Nike Site Love Unranked 1001 Fairbanks Nordale Elementary School HOT High 1010 Fairbanks Nordale Elementary School HOT High 1011 Fairbanks North Star Terminal #2 1012 Fairbanks North Star Terminal #2 1013 Fairbanks North Star Terminal #2 1014 Fairbanks North Star Terminal #2 1015 Fairbanks Petroleum Sales / UNOCAL 1016 Fairbanks Prubs Industrial 1017 Fairbanks Prubs Industrial 1018 Fairbanks Prubs Industrial 1018 Fairbanks Rabinowitz Courthouse 1019 Fairbanks Rabinowitz Courthouse 1010 Fairbanks Rabinowitz Courthouse 1011 Fairbanks Rabinowitz Courthouse 1012 Fairbanks Rabinowitz Courthouse 1013 Fairbanks Rabinowitz Courthouse 1014 Fairbanks Rabinowitz Courthouse 1015 Fairbanks Rabinowitz Courthouse 1016 Fairbanks Rabinowitz Courthouse 1017 Fairbanks Rabinowitz Courthouse 1018 Fairbanks Rabinowitz Courthouse 1019 Fairbanks Rabinowitz Courthouse 1010 Fairbanks Rabi								
997   Fairbanks   McCall Property   Unranked   1057   Ft Greely   Ft Greely Beales Range Facility   Unranked   1058   Ft Greely   Ft Greely Jarvis Cr Munitions Burial Area   Unranked   1059   Ft Greely   Ft Greely Jarvis Cr Munitions Burial Area   Unranked   1059   Ft Greely   Ft Greely Jarvis Cr Munitions Burial Area   Unranked   1059   Ft Greely   Ft Greely Jarvis Cr Munitions Burial Area   Unranked   1059   Ft Greely   Ft Greely Jarvis Cr Munitions Burial Area   Unranked   1059   Ft Greely   Ft Greely Jarvis Cr Munitions Burial Area   Unranked   1059   Ft Greely Jarvis Cr Munitions Burial Area   Unranked   1059   Ft Greely Jarvis Cr Munitions Burial Area   Unranked   1059   Ft Greely Jarvis Cr Munitions Burial Area   Unranked   1059   Ft Greely Jarvis Cr Munitions Burial Area   Unranked   1059   Ft Greely Jarvis Cr Munitions Burial Area   Unranked   1059   Ft Greely Jarvis Cr Munitions Burial Area   Unranked   1059   Ft Greely Jarvis Cr Munitions Burial Area   Unranked   1059   Ft Greely Jarvis Cr Munitions Burial Area   Unranked   1059   Ft Greely Jarvis Cr Munitions Burial Area   Unranked   1059   Ft Greely Jarvis Cr Munitions Burial Area   Unranked   1059   Ft Greely Jarvis Cr Munitions Burial Area   Unranked   1059   Ft Greely Jarvis Cr Munitions Burial Area   Unranked   1060   Ft Greely Jarvis								
998 Fairbanks Megarian Industrial Technology, Inc High 1059 Fit Greely Fit Greely Jarvis Cr Munitions Burial Area Unranked 999 Fairbanks Miller Salvage, Inc. (MSI) High 1059 Fit Greely Fit Greely SMDC Asphalt Disposal Low 1000 Fairbanks Murphy Dome AFS - Bldg. 1001 UST SS08 Low 1001 Fairbanks Murphy Dome AFS - Bldg. 1001 UST SS08 Low 1002 Fairbanks Murphy Dome AFS - Bldg. 1001 UST SS08 Low 1004 Fairbanks Murphy Dome AFS - Landfill No. 1 Low 1005 Fit Greely Fit Greely SMDC Bldg. 606 PP Low 1004 Fairbanks Murphy Dome AFS - Landfill No. 2 High 1004 Fit Greely Fit Greely SMDC CRTC Modular Bldg) High 1005 Fit Greely Fit Greely SMDC Nuclear Reactor SM1A Unranked 1005 Fairbanks Murphy Dome AFS - WAA #2 Low 1065 Fit Greely Fit Greely SMDC Nuclear Reactor SM1A Unranked 1005 Fairbanks Murphy Dome AFS - WAA #3 High 1006 Fit Greely Fit Greely SMDC P. 102 POL Storage High 1007 Fairbanks NC Machinery Company High 1067 Fit Greely Fit Greely SMDC P. 102 POL Storage High 1009 Fairbanks NC Machinery Steese Hwy UHOT High 1068 Fit Greely Fit Greely SMDC P. 118 UST #399 Low 1010 Fairbanks Nordale Elementary School HOT High 1070 Fit Greely Fit Greely SMDC P. 130 P. 48 Bldg 626 Low 1010 Fairbanks North Star Terminal #2 High 1071 Fit Greely Fit Greely SMDC P. 30 Robin Road Low 1013 Fairbanks North Star Terminal, Building 23 High 1071 Fit Greely Fit Greely SMDC P. 31 Landfill 1 High 1074 Fit Greely Fit Greely SMDC P. 32 Landfill 1 High 1074 Fit Greely Fit Greely SMDC P. 32 Landfill 2 High 1074 Fit Greely Fit Greely SMDC P. 32 Landfill 1 High 1074 Fit Greely Fit Greely SMDC P. 32 Landfill 1 High 1074 Fit Greely Fit Greely SMDC P. 35 Vergreen Rd Low 1018 Fairbanks Princess Tours High 1076 Fit Greely Fit Greely SMDC P. 38 Nefre Training Area) High 1078 Fit Greely Fit Greely SMDC P. 85N (Fire Training Area) High 1078 Fit Greely Fit Greely SMDC P. 85N (Fire Training Area) High 1079 Fit Greely Fit Greely SMDC P. 85N (Fire Training Area) High 1079 Fit Greely Fit Greely SMDC P. 85N (Fire Training Area) High 1079 Fit Greely Fit Greely SMDC P. 8								
Pairbanks   Miller Salvage, Inc. (MSI)   High   1059   Ft Greely   Ft Greely SMDC Asphalt Disposal   Low   1000   Fairbanks   MP 20.3 Eielson Pipeline Rel - Moose Crk   High   1060   Ft Greely   Ft Greely SMDC Bldg 617 Fuel Facility   High   1001   Fairbanks   Murphy Dome AFS - Bldg 1001 UST SS08   Low   1061   Ft Greely   Ft Greely SMDC Bldg 617 Fuel Facility   High   1002   Fairbanks   Murphy Dome AFS - Fuel Strge&WAA #1   High   1062   Ft Greely   Ft Greely SMDC Bldg 615   High   1063   Ft Greely SMDC Bldg 615   High   1064   Ft Greely SMDC Bldg 615   High   1065   Ft Greely SMDC Bldg 615   High   1066   Ft Greely SMDC Bldg 615   High   1067   Ft Greely SMDC Bldg 615   High   1067   Ft Greely SMDC Bldg 615   High   1068   Ft Greely SMDC Bldg 615   High   1069   Ft Greely SMDC Bldg 615   High   1069   Ft Greely SMDC Bldg 615   High   1070   Ft Greely SMDC Bldg 615   High   1071   Ft Greely SMDC Bldg 615   High   1072   Ft Greely SMDC Bldg 615   High   1074   Ft Greely SMDC Bldg 615   High   1074   Ft Greely SMDC Bldg 615   High   1075   Ft Greely SMDC Bldg 615   High   1076   Ft Greely SMDC Bldg 615   High   1076   Ft Greely SMDC Bldg 615   High   1078   Ft Greely SMDC Bldg 615   High   High   1078   Ft Greely SMDC Bldg 61								
1000   Fairbanks   MP 20.3 Eielson Pipeline Rel - Moose Crk   High   1001   Fairbanks   Murphy Dome AFS - Bldg_1001 UST SS08   Low   1001   Fairbanks   Murphy Dome AFS - Bldg_1001 UST SS08   Low   1002   Fairbanks   Murphy Dome AFS - Landfill No. 1   Low   1003   Fairbanks   Murphy Dome AFS - Landfill No. 2   High   1004   Fairbanks   Murphy Dome AFS - Landfill No. 2   High   1005   Fairbanks   Murphy Dome AFS - Landfill No. 2   High   1004   Fairbanks   Murphy Dome AFS - Landfill No. 2   High   1006   Fairbanks   Murphy Dome AFS - WAA #2   Low   1005   Fairbanks   Murphy Dome AFS - WAA #3   High   1006   Fairbanks   NC Machinery Company   High   1007   Fairbanks   NC Machinery Steese Hwy UHOT   High   1008   Fairbanks   Nike Site Love   Unranked   1009   Fairbanks   Nordale Elementary School HOT   High   1011   Fairbanks   Nordale Elementary School HOT   High   1012   Fairbanks   North Star Terminal #2   High   1013   Fairbanks   North Star Terminal #2   High   1014   Fairbanks   North Star, Inc.   Unranked   1015   Fairbanks   Petroleum Sales / UNOCAL   High   1016   Fairbanks   Princess Tours   High   1017   Ft Greely   Ft Greely SMDC P. 32 Landfill 2   High   1016   Fairbanks   Princess Tours   High   1076   Ft Greely   Ft Greely SMDC P. 72 Bldg 320 CRTC Equip   High   1017   Fairbanks   Princess Tours   High   1078   Ft Greely   Ft Greely SMDC P. 75 Evergreen Rd   Low   1018   Fairbanks   Princess Tours   High   1079   Ft Greely   Ft Greely SMDC P. 75 Evergreen Rd   Low   1018   Fairbanks   Rabinowitz Courthouse   Low   1079   Ft Greely   Ft Greely SMDC P. 85N (Fire Training Area)   High   1078   Ft Greely SMDC P. 85N (Fire Training Area)   High   1078   Ft Greely SMDC P. 85N (Fire Training Area)   High   1079   Ft Greely SMDC P. 85N (Fire Training Area)   High   1079   Ft Greely SMDC P. 85N (Fire Training Area)   High   1079   Ft Greely SMDC P. 85N (Fire Training Area)   High   1079   Ft Greely SMDC P. 85N (Fire Training Area)   High   1079   Ft Greely SMDC P. 85N (Fire Training Area)   High   1079   Ft								
1001   Fairbanks   Murphy Dome AFS - Bldg, 1001 UST SS08   Low   1002   Fairbanks   Murphy Dome AFS - Fuel Strge&WAA #1   High   1003   Fairbanks   Murphy Dome AFS - Landfill No. 1   Low   1062   Ft Greely   Ft Greely SMDC Bldg, 615   High   1004   Fairbanks   Murphy Dome AFS - Landfill No. 2   High   1005   Fairbanks   Murphy Dome AFS - WAA #2   Low   1065   Ft Greely   Ft Greely SMDC Nuclear Reactor SM1A   Unranked   1005   Fairbanks   Murphy Dome AFS - WAA #3   High   1066   Ft Greely   Ft Greely SMDC Old Post Former Fuel Line   Low   1006   Fairbanks   NC Machinery Company   High   1067   Ft Greely   Ft Greely SMDC P. 102 POL Storage   High   1067   Ft Greely SMDC P. 102 POL Storage   High   1068   Ft Greely   Ft Greely SMDC P. 102 POL Storage   High   1069   Ft Greely SMDC P. 103 P. 48 Bldg 626   Low   1009   Fairbanks   Nordale Elementary School HOT   High   1011   Fairbanks   North Star Terminal #2   High   1012   Fairbanks   North Star Terminal, Building 23   High   1072   Ft Greely   Ft Greely SMDC P. 30 Robin Road   Low   1014   Fairbanks   North Star, Inc.   Unranked   1073   Ft Greely   Ft Greely SMDC P. 31 Landfill 1   High   1014   Fairbanks   Petroleum Sales / UNOCAL   High   1074   Ft Greely   Ft Greely SMDC P. 72 Bldg 320 CRTC Equip   High   1016   Fairbanks   Princess Tours   High   1078   Ft Greely   Ft Greely SMDC P. 75 Fire Burn Pan   High   1018   Fairbanks   Qwik Lube   High   1079   Ft Greely   Ft Greely SMDC P. 85N (Fire Training Area)   High   1019   Fairbanks   Rabinowitz Courthouse   Low   1079   Ft Greely   Ft Greely SMDC P. 85N (Fire Training Area)   High   1019   Fairbanks   Rabinowitz Courthouse   Low   1079   Ft Greely   Ft Greely SMDC P. 85N (Fire Training Area)   High   1019   Fairbanks   Rabinowitz Courthouse   Low   1079   Ft Greely   Ft Greely SMDC P. 85N (Fire Training Area)   High   1079   Ft Greely SMDC P. 85N (Fire Training Area)   High   1019   Fairbanks   Rabinowitz Courthouse   Low   1079   Ft Greely SMDC P. 85N (Fire Training Area)   High   1079   Ft Greely SMDC P								+
1002   Fairbanks   Murphy Dome AFS-Fuel Strge&WAA #1   High   1062   Ft Greely   Ft Greely SMDC Bldg. 615   High   1003   Fairbanks   Murphy Dome AFS - Landfill No. 1   Low   1063   Ft Greely   Ft Greely SMDC (CRTC Modular Bldg)   High   1004   Fairbanks   Murphy Dome AFS - Landfill No. 2   High   1064   Ft Greely   Ft Greely SMDC Nuclear Reactor SM1A   Unranked   1065   Ft Greely   Ft Greely SMDC Nuclear Reactor SM1A   Unranked   1065   Ft Greely SMDC Nuclear Reactor SM1A   Unranked   1066   Ft Greely SMDC P. 102 POL Storage   High   1068   Ft Greely SMDC P. 102 POL Storage   High   1068   Ft Greely SMDC P. 118 UST #399   Low   1068   Ft Greely SMDC P. 118 UST #399   Low   1068   Ft Greely SMDC P. 130 P. 48 Bldg 626   Low   1069   Ft Greely SMDC P. 130 P. 48 Bldg 626   Low   1069   Ft Greely SMDC P. 130 P. 48 Bldg 626   Low   1069   Ft Greely SMDC P. 130 P. 48 Bldg 626   Low   1069   Ft Greely SMDC P. 130 P. 48 Bldg 626   Low   1069   Ft Greely SMDC P. 130 P. 48 Bldg 626   Low   1070   Ft Greely SMDC P. 30 Robin Road   Low   1071   Ft Greely SMDC P. 31 Landfill   High   1072   Ft Greely SMDC P. 31 Landfill   High   1073   Ft Greely SMDC P. 32 Landfill 2   High   1074   Ft Greely SMDC P. 32 Landfill 2   High   1075   Ft Greely SMDC P. 33 Evergreen Rd   Low   1079   Ft Greely SMDC P. 73 Evergreen Rd   Low   1079   Ft Greely SMDC P. 85N (Fire Training								
1003   Fairbanks   Murphy Dome AFS - Landfill No. 1   Low   1063   Ft Greely   Ft Greely SMDC (CRTC Modular Bldg)   High   1004   Fairbanks   Murphy Dome AFS - Landfill No. 2   High   1064   Ft Greely   Ft Greely SMDC Nuclear Reactor SM1A   Unranked   1005   Fairbanks   Murphy Dome AFS - WAA #2   Low   1065   Ft Greely   Ft Greely SMDC Old Post Former Fuel Line   Low   1006   Fairbanks   Murphy Dome AFS - WAA #3   High   1066   Ft Greely   Ft Greely SMDC P. 102 POL Storage   High   1067   Ft Greely SMDC P. 102 POL Storage   High   1068   Ft Greely SMDC P. 102 POL Storage   High   1068   Ft Greely SMDC P. 102 POL Storage   High   1068   Ft Greely SMDC P. 102 POL Storage   High   1069   Ft Greely SMDC P. 102 POL Storage   High   1069   Ft Greely SMDC P. 102 POL Storage   High   1069   Ft Greely SMDC P. 102 POL Storage   High   1069   Ft Greely SMDC P. 102 POL Storage   High   1069   Ft Greely SMDC P. 102 POL Storage   High   1069   Ft Greely SMDC P. 102 POL Storage   High   1069   Ft Greely SMDC P. 102 POL Storage   High   1069   Ft Greely SMDC P. 102 POL Storage   High   1069   Ft Greely SMDC P. 102 POL Storage   High   1069   Ft Greely SMDC P. 102 POL Storage   High   1069   Ft Greely SMDC P. 102 POL Storage   High   1069   Ft Greely SMDC P. 102 POL Storage   High   1069   Ft Greely SMDC P. 102 POL Storage   High   1079   Ft Greely SMDC P. 102 POL Storage   High   1079   Ft Greely SMDC P. 102 POL Storage   High   1070   Ft Greely   Ft Greely SMDC P. 102 POL Storage   High   1074   Ft Greely SMDC P. 102 POL Storage   High   1074   Ft Greely SMDC P. 102 POL Storage   High   1075   Ft Greely SMDC P. 102 POL Storage   High   1076   Ft Greely SMDC P. 102 POL Storage   High   1076   Ft Greely SMDC P. 102 POL Storage   High   1076   Ft Greely SMDC P. 102 POL Storage   High   1076   Ft Greely SMDC P. 102 POL Storage   High   1076   Ft Greely SMDC P. 102 POL Storage   High   1076   Ft Greely SMDC P. 102 POL Storage   High   1076   Ft Greely SMDC P. 102 POL Storage   High   1076   Ft Greely SMDC P. 102 POL Storage   Hi								
1004FairbanksMurphy Dome AFS - Landfill No. 2High1064Ft GreelyFt Greely SMDC Nuclear Reactor SM1AUnranked1005FairbanksMurphy Dome AFS - WAA #2Low1065Ft GreelyFt Greely SMDC Old Post Former Fuel LineLow1006FairbanksMurphy Dome AFS - WAA #3High1066Ft GreelyFt Greely SMDC P. 102 POL StorageHigh1007FairbanksNC Machinery CompanyHigh1067Ft GreelyFt Greely SMDC P. 118 UST #399Low1008FairbanksNC Machinery Steese Hwy UHOTHigh1068Ft GreelyFt Greely SMDC P. 121 HelicopterLow1009FairbanksNike Site LoveUnranked1069Ft GreelyFt Greely SMDC P. 130 P. 48 Bldg 626Low1010FairbanksNordale Elementary School HOTHigh1070Ft GreelyFt Greely SMDC P. 130 P. 48 Bldg 626 WALow1011FairbanksNorth Star Terminal #2High1071Ft GreelyFt Greely SMDC P. 133 (Fire Training Area)High1012FairbanksNorth Star, Inc.Unranked1072Ft GreelyFt Greely SMDC P. 30 Robin RoadLow1013FairbanksNorthland Hub GrocceryHigh1074Ft GreelyFt Greely SMDC P. 32 Landfill 2High1015FairbanksPetroleum Sales / UNOCALHigh1075Ft GreelyFt Greely SMDC P. 72 Bldg 320 CRTC EquipHigh1016FairbanksPruhs IndustrialHigh1076Ft GreelyFt Greely SMDC P			· · · ·	**				
1005FairbanksMurphy Dome AFS - WAA #2Low1065Ft GreelyFt Greely SMDC Old Post Former Fuel LineLow1006FairbanksMurphy Dome AFS - WAA #3High1066Ft GreelyFt Greely SMDC P. 102 POL StorageHigh1007FairbanksNC Machinery CompanyHigh1067Ft GreelyFt Greely SMDC P. 118 UST #399Low1008FairbanksNC Machinery Steese Hwy UHOTHigh1068Ft GreelyFt Greely SMDC P. 121 HelicopterLow1009FairbanksNike Site LoveUnranked1069Ft GreelyFt Greely SMDC P. 130 P. 48 Bldg 626Low1010FairbanksNordale Elementary School HOTHigh1070Ft GreelyFt Greely SMDC P. 130 P. 48 Bldg 626 WALow1011FairbanksNorth Star Terminal #2High1071Ft GreelyFt Greely SMDC P. 130 P. 48 Bldg 626 WALow1012FairbanksNorth Star Terminal, Building 23High1071Ft GreelyFt Greely SMDC P. 130 Robin RoadLow1013FairbanksNorth Star, Inc.Unranked1072Ft GreelyFt Greely SMDC P. 30 Robin RoadLow1014FairbanksNorthland Hub GroceryHigh1074Ft GreelyFt Greely SMDC P. 31 Landfill 1High1015FairbanksPetroleum Sales / UNOCALHigh1075Ft GreelyFt Greely SMDC P. 72 Bldg 320 CRTC EquipHigh1016FairbanksPruhs IndustrialHigh1075Ft GreelyFt Greely SMDC P. 73 Evergree			i					
1006FairbanksMurphy Dome AFS - WAA #3High1066Ft GreelyFt Greely SMDC P. 102 POL StorageHigh1007FairbanksNC Machinery CompanyHigh1067Ft GreelyFt Greely SMDC P. 118 UST #399Low1008FairbanksNC Machinery Steese Hwy UHOTHigh1068Ft GreelyFt Greely SMDC P. 121 HelicopterLow1009FairbanksNike Site LoveUnranked1069Ft GreelyFt Greely SMDC P. 130 P. 48 Bldg 626Low1010FairbanksNordale Elementary School HOTHigh1070Ft GreelyFt Greely SMDC P. 130 P. 48 Bldg 626Low1011FairbanksNorth Star Terminal #2High1071Ft GreelyFt Greely SMDC P. 130 P. 48 Bldg 626Low1012FairbanksNorth Star Terminal, Building 23High1071Ft GreelyFt Greely SMDC P. 130 P. 48 Bldg 626Low1013FairbanksNorth Star Terminal, Building 23High1072Ft GreelyFt Greely SMDC P. 130 Robin RoadLow1013FairbanksNorth Star, Inc.Unranked1073Ft GreelyFt Greely SMDC P. 30 Robin RoadLow1014FairbanksNorth Industry Inc.High1074Ft GreelyFt Greely SMDC P. 32 Landfill 1High1015FairbanksPetroleum Sales / UNOCALHigh1075Ft GreelyFt Greely SMDC P. 72 Bldg 320 CRTC EquipHigh1016FairbanksPrins IndustrialHigh1076Ft GreelyFt Greely SMDC P. 75 Fire Burn P			• •					
1007FairbanksNC Machinery CompanyHigh1067Ft GreelyFt Greely SMDC P. 118 UST #399Low1008FairbanksNC Machinery Steese Hwy UHOTHigh1068Ft GreelyFt Greely SMDC P. 121 HelicopterLow1009FairbanksNike Site LoveUnranked1069Ft GreelyFt Greely SMDC P. 130 P. 48 Bldg 626Low1010FairbanksNordale Elementary School HOTHigh1070Ft GreelyFt Greely SMDC P. 130 P. 48 Bldg 626Low1011FairbanksNorth Star Terminal #2High1071Ft GreelyFt Greely SMDC P. 133 (Fire Training Area)High1012FairbanksNorth Star Terminal, Building 23High1072Ft GreelyFt Greely SMDC P. 30 Robin RoadLow1013FairbanksNorth Star, Inc.Unranked1073Ft GreelyFt Greely SMDC P. 31 Landfill 1High1014FairbanksNorthland Hub GroceryHigh1074Ft GreelyFt Greely SMDC P. 32 Landfill 2High1015FairbanksPetroleum Sales / UNOCALHigh1075Ft GreelyFt Greely SMDC P. 72 Bldg 320 CRTC EquipHigh1016FairbanksPrincess ToursHigh1076Ft GreelyFt Greely SMDC P. 79 Fire Burn PanHigh1017FairbanksPruhs IndustrialHigh1078Ft GreelyFt Greely SMDC P. 85N (Fire Training Area)High1018FairbanksRabinowitz CourthouseLow1079Ft GreelyFt Greely SMDC P. 85S (Fire Training							,	
1008FairbanksNC Machinery Steese Hwy UHOTHigh1068Ft GreelyFt Greely SMDC P. 121 HelicopterLow1009FairbanksNike Site LoveUnranked1069Ft GreelyFt Greely SMDC P. 130 P. 48 Bldg 626Low1010FairbanksNordale Elementary School HOTHigh1070Ft GreelyFt Greely SMDC P. 130 P. 48 Bldg 626Low1011FairbanksNorth Star Terminal #2High1071Ft GreelyFt Greely SMDC P. 130 P. 48 Bldg 626 WALow1012FairbanksNorth Star Terminal, Building 23High1072Ft GreelyFt Greely SMDC P. 133 (Fire Training Area)High1013FairbanksNorth Star, Inc.Unranked1072Ft GreelyFt Greely SMDC P. 30 Robin RoadLow1014FairbanksNorthland Hub GroceryHigh1074Ft GreelyFt Greely SMDC P. 31 Landfill 1High1015FairbanksPetroleum Sales / UNOCALHigh1075Ft GreelyFt Greely SMDC P. 32 Landfill 2High1016FairbanksPrincess ToursHigh1076Ft GreelyFt Greely SMDC P. 72 Bldg 320 CRTC EquipHigh1017FairbanksPruhs IndustrialHigh1077Ft GreelyFt Greely SMDC P. 79 Fire Burn PanHigh1018FairbanksQwik LubeHigh1078Ft GreelyFt Greely SMDC P. 85N (Fire Training Area)High1019FairbanksRabinowitz CourthouseLow1079Ft GreelyFt Greely SMDC P. 85S (Fire Training Ar								
1009 FairbanksNike Site LoveUnranked1069 Ft GreelyFt Greely SMDC P. 130 P. 48 Bldg 626Low1010 FairbanksNordale Elementary School HOTHigh1070 Ft GreelyFt Greely SMDC P. 130 P. 48 Bldg 626 WALow1011 FairbanksNorth Star Terminal #2High1071 Ft GreelyFt Greely SMDC P. 130 Ft. 48 Bldg 626 WALow1012 FairbanksNorth Star Terminal, Building 23High1072 Ft GreelyFt Greely SMDC P. 130 Ft. 48 Bldg 626 WALow1013 FairbanksNorth Star, Inc.Unranked1072 Ft GreelyFt Greely SMDC P. 30 Robin RoadLow1014 FairbanksNorthland Hub GroceryHigh1074 Ft GreelyFt Greely SMDC P. 31 Landfill 1High1015 FairbanksPetroleum Sales / UNOCALHigh1075 Ft GreelyFt Greely SMDC P. 32 Landfill 2High1016 FairbanksPrincess ToursHigh1076 Ft GreelyFt Greely SMDC P. 72 Bldg 320 CRTC EquipHigh1017 FairbanksPruhs IndustrialHigh1077 Ft GreelyFt Greely SMDC P. 73 Evergreen RdLow1018 FairbanksQwik LubeHigh1078 Ft GreelyFt Greely SMDC P. 85N (Fire Training Area)High1019 FairbanksRabinowitz CourthouseLow1079 Ft GreelyFt Greely SMDC P. 85S (Fire Training Area)High								
1010 FairbanksNordale Elementary School HOTHigh1070 Ft GreelyFt Greely SMDC P. 130 P. 48 Bldg 626 WALow1011 FairbanksNorth Star Terminal #2High1071 Ft GreelyFt Greely SMDC P. 133 (Fire Training Area)High1012 FairbanksNorth Star Terminal, Building 23High1072 Ft GreelyFt Greely SMDC P. 30 Robin RoadLow1013 FairbanksNorth Star, Inc.Unranked1073 Ft GreelyFt Greely SMDC P. 31 Landfill 1High1014 FairbanksNorthland Hub GroceryHigh1074 Ft GreelyFt Greely SMDC P. 32 Landfill 2High1015 FairbanksPetroleum Sales / UNOCALHigh1075 Ft GreelyFt Greely SMDC P. 72 Bldg 320 CRTC EquipHigh1016 FairbanksPrincess ToursHigh1076 Ft GreelyFt Greely SMDC P. 73 Evergreen RdLow1017 FairbanksPruhs IndustrialHigh1077 Ft GreelyFt Greely SMDC P. 79 Fire Burn PanHigh1018 FairbanksQwik LubeHigh1078 Ft GreelyFt Greely SMDC P. 85N (Fire Training Area)High1019 FairbanksRabinowitz CourthouseLow1079 Ft GreelyFt Greely SMDC P. 85S (Fire Training Area)High			,					
1011 FairbanksNorth Star Terminal #2High1071 Ft GreelyFt Greely SMDC P. 133 (Fire Training Area)High1012 FairbanksNorth Star Terminal, Building 23High1072 Ft GreelyFt Greely SMDC P. 30 Robin RoadLow1013 FairbanksNorth Star, Inc.Unranked1073 Ft GreelyFt Greely SMDC P. 31 Landfill 1High1014 FairbanksNorthland Hub GroceryHigh1074 Ft GreelyFt Greely SMDC P. 32 Landfill 2High1015 FairbanksPetroleum Sales / UNOCALHigh1075 Ft GreelyFt Greely SMDC P. 72 Bldg 320 CRTC EquipHigh1016 FairbanksPrincess ToursHigh1076 Ft GreelyFt Greely SMDC P. 73 Evergreen RdLow1017 FairbanksPruhs IndustrialHigh1077 Ft GreelyFt Greely SMDC P. 79 Fire Burn PanHigh1018 FairbanksQwik LubeHigh1078 Ft GreelyFt Greely SMDC P. 85N (Fire Training Area)High1019 FairbanksRabinowitz CourthouseLow1079 Ft GreelyFt Greely SMDC P. 85S (Fire Training Area)High								
1013FairbanksNorth Star, Inc.Unranked1073Ft GreelyFt Greely SMDC P. 31 Landfill 1High1014FairbanksNorthland Hub GroceryHigh1074Ft GreelyFt Greely SMDC P. 32 Landfill 2High1015FairbanksPetroleum Sales / UNOCALHigh1075Ft GreelyFt Greely SMDC P. 72 Bldg 320 CRTC EquipHigh1016FairbanksPrincess ToursHigh1076Ft GreelyFt Greely SMDC P. 73 Evergreen RdLow1017FairbanksPruhs IndustrialHigh1077Ft GreelyFt Greely SMDC P. 79 Fire Burn PanHigh1018FairbanksQwik LubeHigh1078Ft GreelyFt Greely SMDC P. 85N (Fire Training Area)High1019FairbanksRabinowitz CourthouseLow1079Ft GreelyFt Greely SMDC P. 85S (Fire Training Area)High								
1013 FairbanksNorth Star, Inc.Unranked1073 Ft GreelyFt Greely SMDC P. 31 Landfill 1High1014 FairbanksNorthland Hub GroceryHigh1074 Ft GreelyFt Greely SMDC P. 32 Landfill 2High1015 FairbanksPetroleum Sales / UNOCALHigh1075 Ft GreelyFt Greely SMDC P. 72 Bldg 320 CRTC EquipHigh1016 FairbanksPrincess ToursHigh1076 Ft GreelyFt Greely SMDC P. 73 Evergreen RdLow1017 FairbanksPruhs IndustrialHigh1077 Ft GreelyFt Greely SMDC P. 79 Fire Burn PanHigh1018 FairbanksQwik LubeHigh1078 Ft GreelyFt Greely SMDC P. 85N (Fire Training Area)High1019 FairbanksRabinowitz CourthouseLow1079 Ft GreelyFt Greely SMDC P. 85S (Fire Training Area)High								
1014FairbanksNorthland Hub GroceryHigh1074Ft GreelyFt Greely SMDC P. 32 Landfill 2High1015FairbanksPetroleum Sales / UNOCALHigh1075Ft GreelyFt Greely SMDC P. 72 Bldg 320 CRTC EquipHigh1016FairbanksPrincess ToursHigh1076Ft GreelyFt Greely SMDC P. 73 Evergreen RdLow1017FairbanksPruhs IndustrialHigh1077Ft GreelyFt Greely SMDC P. 79 Fire Burn PanHigh1018FairbanksQwik LubeHigh1078Ft GreelyFt Greely SMDC P. 85N (Fire Training Area)High1019FairbanksRabinowitz CourthouseLow1079Ft GreelyFt Greely SMDC P. 85S (Fire Training Area)High					1073	Ft Greely	Ft Greely SMDC P. 31 Landfill 1	
1015FairbanksPetroleum Sales / UNOCALHigh1075Ft GreelyFt Greely SMDC P. 72 Bldg 320 CRTC EquipHigh1016FairbanksPrincess ToursHigh1076Ft GreelyFt Greely SMDC P. 73 Evergreen RdLow1017FairbanksPruhs IndustrialHigh1077Ft GreelyFt Greely SMDC P. 79 Fire Burn PanHigh1018FairbanksQwik LubeHigh1078Ft GreelyFt Greely SMDC P. 85N (Fire Training Area)High1019FairbanksRabinowitz CourthouseLow1079Ft GreelyFt Greely SMDC P. 85S (Fire Training Area)High				_				
1016 FairbanksPrincess ToursHigh1076 Ft GreelyFt Greely SMDC P. 73 Evergreen RdLow1017 FairbanksPruhs IndustrialHigh1077 Ft GreelyFt Greely SMDC P. 79 Fire Burn PanHigh1018 FairbanksQwik LubeHigh1078 Ft GreelyFt Greely SMDC P. 85N (Fire Training Area)High1019 FairbanksRabinowitz CourthouseLow1079 Ft GreelyFt Greely SMDC P. 85S (Fire Training Area)High			•		1075	Ft Greely		
1018 FairbanksQwik LubeHigh1078 Ft GreelyFt Greely SMDC P. 85N (Fire Training Area)High1019 FairbanksRabinowitz CourthouseLow1079 Ft GreelyFt Greely SMDC P. 85S (Fire Training Area)High	1016	Fairbanks	Princess Tours	High	1076	Ft Greely	Ft Greely SMDC P. 73 Evergreen Rd	Low
1018 Fairbanks     Qwik Lube     High     1078 Ft Greely     Ft Greely SMDC P. 85N (Fire Training Area)     High       1019 Fairbanks     Rabinowitz Courthouse     Low     1079 Ft Greely     Ft Greely SMDC P. 85N (Fire Training Area)     High	1017	Fairbanks	Pruhs Industrial	High	1077	Ft Greely	Ft Greely SMDC P. 79 Fire Burn Pan	High
1019 Fairbanks Rabinowitz Courthouse Low 1079 Ft Greely Ft Greely SMDC P. 85S (Fire Training Area) High	1018	Fairbanks	Qwik Lube	High	1078	Ft Greely		High
1020 Fairbanks Residence - 1041 27th Avenue HHOT High 1080 Ft Greely Ft Greely SMDC P. 88 Landfills 4,5 Unranked	1019	Fairbanks	Rabinowitz Courthouse	Low			Ft Greely SMDC P. 85S (Fire Training Area)	High
	1020	Fairbanks	Residence - 1041 27th Avenue HHOT	High	1080	Ft Greely	Ft Greely SMDC P. 88 Landfills 4,5	Unranked

No.	Location	Site Name	Priority	No.	Location	Site Name	Priority
1081	Ft Greely	Ft Greely SMDC P. 89 Refuse Burn	High	1141	Ft Wainwright	Ft Wainwright (2P) Bldg. 3570 (PX Gas)	Medium
	Ft Greely	Ft Greely SMDC P. 92 Bldg. 100 Hangar	Low		Ft Wainwright	Ft Wainwright (2P) Bldg. 4247 Site 6	Unranked
1083	Ft Greely	Ft Greely SMDC P.103 Fmr Bldg 157	Unranked		Ft Wainwright	Ft Wainwright (2P) Bldg. 5001 DRMO	Unranked
	Ft Greely	Ft Greely SMDC Parcel 100 Bldg 160	Low		Ft Wainwright	Ft Wainwright (2P) Bldg. 5110, Site 7	Medium
1085	Ft Greely	Ft Greely SMDC Parcel 101 Bldg 144	Low	1145	Ft Wainwright	Ft Wainwright(2P)Neely Rd POL Condensate	Unranked
	Ft Greely	Ft Greely SMDC Parcel 112 Salvage	High		Ft Wainwright	Ft Wainwright(2P)North Post Site #-050	Medium
	Ft Greely	Ft Greely SMDC Parcel 113 POL	High		Ft Wainwright	Ft Wainwright (2P) Oak Avenue Utilidor	High
	Ft Greely	Ft Greely SMDC Parcel 116 Fmr PP	Low		Ft Wainwright	Ft Wainwright (OU-1) 801 Drum Burial Site	Unranked
	Ft Greely	Ft Greely SMDC Parcel 134 Bldg 101	High		Ft Wainwright	Ft Wainwright (OU-2) FTWW 047 DRMO	Medium
	Ft Greely	Ft Greely SMDC Parcel 135 Bldg 612	Low		Ft Wainwright	Ft Wainwright (OU-2) # 072 Bldg. 1168	Medium
	Ft Greely	Ft Greely SMDC Parcel 55 Bldg 670	Low		Ft Wainwright	Ft Wainwright (OU-3) Birch Hill Tank Farm	Unranked
	Ft Greely	Ft Greely SMDC Parcel 57 Bldg 628	High		Ft Wainwright	Ft Wainwright(OU-3)FBK Eielson Pipe 15.75	Low
	Ft Greely	Ft Greely SMDC Parcel 76 Bldg 352	Low		Ft Wainwright	Ft Wainwright(OU-3)FE Pipeline MP2.7/3.0	Low
	Ft Greely	Ft Greely SMDC Parcel 77 Bldg 340	Unranked		Ft Wainwright	Ft Wainwright (OU-3) #-083 Rail Off-Load	Medium
	Ft Greely	Ft Greely SMDC Parcel 98 Bldg 159	High		Ft Wainwright	Ft Wainwright (OU-4) #011 Coal Stor.Yd	Low
	Ft Greely Ft Greely	Ft Greely SMDC SM1A 21+25 POL Spill Ft Greely SMDC SM1A WW Pipeline	Low Unranked		Ft Wainwright Ft Wainwright	Ft Wainwright (OU-4) #038 Landfill Plume Ft Wainwright (OU-5) Birch Hill TF Lead	Low Unranked
	Ft Greely	Ft Greely SMDC South Tank Farm	High		Ft Wainwright	Ft Wainwright (OU-5) Birch Hill 14 Lead  Ft Wainwright (OU-5) EQFS	Low
	Ft Greely	Ft Greely Texas Condo Office Cmpl	High		Ft Wainwright	Ft Wainwright (OU-5) # -005 Bldg. 1053	Unranked
	Ft Greely	Ft Greely Texas Condo Office Chipi Ft Greely Texas Tower Bldg T-1601	Medium		Ft Wainwright	Ft Wainwright (OU-5) # -003 Bldg. 1033  Ft Wainwright (OU-5) FTWW-068 OB/OD	Unranked
	Ft Richardson	AKARNG Bldg. 57-428 Camp Carroll	Unranked		Ft Wainwright	Ft Wainwright (OU-5) #-094 West QFS	Low
	Ft Richardson	AKARNG Bryant Army Airfield JP-4	Unranked		Ft Wainwright	Ft Wainwright Bassett AR Hospital	Unranked
	Ft Richardson	Ft Rich Army Reserve Center HOT#E5			Ft Wainwright	Ft Wainwright Bldg. 3025	High
	Ft Richardson	Ft Rich Army Reserve Ctr Tk #244 HOT#E7	Low		Ft Wainwright	Ft Wainwright BLM Retardant Area	High
	Ft Richardson	Ft Rich Biathlon Range			Ft Wainwright	Ft Wainwright Meridian Road	High
	Ft Richardson	Ft Rich Bldg. 28008 USTs Formerly 28004			Ft Wainwright	Ft Wainwright Taku Gardens(102 Comm.Site)	High
1107	Ft Richardson	Ft Rich Bldg. 47431 HOT E2 #214	Low		Ft Wainwright	Ft Wainwright Vehicle Wash Rack (Active)	Unranked
1108	Ft Richardson	Ft Rich Bldg. 59000 USTs 80 & 81	Unranked			AKARNG Ft Yukon FSA	High
1109	Ft Richardson	Ft Rich Bldg. 762 USTs 19 & 20	Unranked	1169	Ft Yukon	Ft Yukon LRRS MMRP	Unranked
1110	Ft Richardson	Ft Rich Bldg. 772 UST 130	Unranked	1170	Ft Yukon	Ft Yukon School	High
1111	Ft Richardson	Ft Rich Bldg. 786 UST 26	Unranked	1171	Gakona	Air Force Electric Generator Shed	Unranked
1112	Ft Richardson	Ft Rich Bldg. 987 AST 990 UST 45	Unranked	_	Gakona	NPS Gulkana Airport	Unranked
1113	Ft Richardson	Ft Rich Bldg. 987 UST #173	Unranked		Galena	ADOT&PF SREB - Galena	High
	Ft Richardson	Ft Rich HOT E1 #213	Low		Galena	Campion AFS RRS - Pol Area ST007	High
	Ft Richardson	Ft Rich Landfill UST Soil Piles	Low		Galena	Campion AFS RRS - Sitewide	Unranked
	Ft Richardson	Ft Rich Old Landfill	Unranked		Galena	FAA Galena Sta. Living Quarters	Unranked
	Ft Richardson	Ft Rich OUB Poleline Road	Unranked			Galena AFS - Bldg. 1400 & 1401 USTs	Unranked
	Ft Richardson	Ft Rich OUC Eagle River Flats	Low		Galena	Galena AFS - Bldg. 1872	Unranked
	Ft Richardson	Ft Rich OUD Nike Site & 39225 SFRERA	Unranked		Galena	Galena AFS - Bldgs. 1845/1700	Low
	Ft Richardson	Ft Rich OUE Armored Maint. Area	Unranked		Galena	Galena AFS - CTDSA/CTDSA South	Unranked
	Ft Richardson	Ft Rich OUE Bldg. 35752	Unranked		Galena	Galena AFS - Fire Train. Area FT01	Unranked
	Ft Wainwright	BLM/AK Fire Serv Ft Wainwright Mess Hall	Low		Galena Galena	Galena AFS - JP4 Fillstands	Unranked
	Ft Wainwright Ft Wainwright	Ft Wainwright - Bldg 1002 Sewage Lift Sta	Unranked		Galena	Galena AFS - Million Gal. Hill CG01	Unranked
	Ft Wainwright	Ft Wainwright - Bldg 1172 Ski Lodge Ft Wainwright Bldg 2112 Airfield Refueling	Low Medium		Galena	Galena AFS - Perimeter Dike Drums Galena AFS - POL Fuel Line Leak	Unranked Unranked
	Ft Wainwright	Ft Wainwright Bldg 3421 Motor Pool	Low	_	Galena	Galena AFS - POL Tuel Line Leak Galena AFS - POL Tank Farm ST05	Unranked
	Ft Wainwright	Ft Wainwright - Bldg 3483	Unranked	_	Galena	Galena AFS - Power Plant Tank 49	Unranked
	Ft Wainwright	Ft Wainwright Bldg 3562 PX Gas Sta	Unranked		Galena	Galena AFS - Road Oiling	Unranked
	Ft Wainwright	Ft Wainwright Bldg 3564 Diesel Elect. Gen Pl	Low		Galena	Galena AFS - SE Runway Fuel Spill	Unranked
	Ft Wainwright	Ft Wainwright - BLDG. 5001 AT DRMO	Low		Galena	Galena AFS - Sitewide	Unranked
	Ft Wainwright	Ft Wainwright (2P) Bldg. 1172 Ski Lodge	Unranked			Galena AFS - Waste Accumulatn. Area	Unranked
	Ft Wainwright	Ft Wainwright (2P) Bldg. 1599 FTWW-026	Unranked		Galena	Galena Airport - UST 1499-3	Unranked
	Ft Wainwright	Ft Wainwright (2P) Bldg. 2062 Boat Shop	Unranked			Galena Airport - UST 1551-1	Unranked
	Ft Wainwright	Ft Wainwright (2P) Bldg. 2063 Vet Clinic	Unranked		Galena	Galena Airport - UST 1551-1	Unranked
	Ft Wainwright	Ft Wainwright (2P) Bldg. 2007 FTWW-003	Unranked	_		Galena Airport - UST 1556-2	Unranked
	Ft Wainwright	Ft Wainwright (2P) Bldg. 2077 17 W W-003	Unranked			Galena Airport - UST 1530-2	Unranked
	Ft Wainwright	Ft Wainwright (2P) Bldg. 2250 Quonset Hut	Unranked			Galena Airport - UST 1572	Unranked
	Ft Wainwright	Ft Wainwright (2P) Bldg. 3421 Motor Pool	Unranked			Galena Airport - UST 1700-1	Unranked
	Ft Wainwright	Ft Wainwright (2P) Bldg. 3421 UST 322	Unranked			Galena Airport - UST 1770	Unranked
	Ft Wainwright	Ft Wainwright (2P) Bldg. 3562 PX Gas Sta	Unranked	_		Galena Airport - UST 1837	Unranked
			, ,			1	

No.	Location	Site Name	Priority	No.	Location	Site Name	Priority
1201	Galena	Galena Airport - UST 2541	Unranked		Healy	Healy Creek Former Tank Farm	High
1202	Galena	Galena High School	Unranked	1262	Healy	Healy Power Plant	Low
1203	Galena	Galena Marine Header Release	High	1263	Healy	Healy Small Tracts Subdivision	High
1204	Galena	Kalakaket Creek RRS - Airstrip Warehouse	High	1264	Healy	Mountain View Liquor and Grocery	High
1205	Galena	Kalakaket Creek RRS - Antenna Fuel Sys	Low	1265	Healy	Usibelli Coal Mine	High
1206	Galena	Kalakaket Creek RRS Drum Storage Area 2	Low	1266	Healy	Usibelli Coal Mine Healy Crk V. Maint. Bldg	Low
1207	Galena	Kalakaket Creek RRS- Drum Storage A1 &A3	High	1267	Holy Cross	Holy Cross Oil Co.	High
1208	Galena	Kalakaket Creek RRS - Equipment Building	High	1268	Homer	ADOT&PF Homer Airport Maintenance	High
1209	Galena	Kalakaket Creek RRS - Landfill 1	Low	1269	Homer	ADOT&PF Homer Facility	High
1210	Galena	Kalakaket Creek RRS - Landfill 2	Low		Homer	Kenai Peninsula Borough Homer Maint Sh	Medium
1211	Galena	Kalakaket Creek RRS - Paint Storage Bldg	High	1271	Homer	Oceanview RV Park	High
1212	Galena	Kalakaket Creek RRS - POL Tank 1	High	1272	Homer	Rollins Drum Site	High
	Galena	Kalakaket Creek RRS - POL Tanks 2 and 3	Low	1273		South Peninsula Hospital 2006 Expansion	Low
	Galena	Kalakaket Creek RRS - Remote Drum Cache	Medium	1274		SouthCentral Tesoro - Homer	High
1215	Galena	Kalakaket Creek RRS - Septic Tank Outfall	Medium	1275		Trailside General Store	Low
	Galena	Kalakaket Creek RRS - Sitewide	High		Hoonah	FAA Sisters Island	Medium
	Galena	Kalakaket Creek RRS - Veh Maint Garage	High	1277		Hoonah Radio Relay Station	High
	Galena	Kalakaket Creek RRS - Water Pump House	Medium		Hoonah	L. Kane Hoonah Tank Farm	High
	Galena	Residence - Johnson's House Old Galena	High		Hoonah	Whitestone Camp and Sort Yard	Low
	Gambell	AKARNG Gambell Federal Scout Armory	Low		Hooper Bay	AKARNG Hooper Bay FSA	High
1221	Gambell	IHS Gambell Clinic	Low		Hooper Bay	IHS Hooper Bay	Low
	Girdwood	ARRC Portage	High		Houston	Res - 11433 W Meadowood Drive HHOT	High
	Girdwood	Essential 1 (Shoreside Texaco) Bird Creek	High		Hughes	Hughes School & Community Tank Farm	High
	Girdwood	Girdwood Townsite Streets	Low		Hughes	Indian Mountain LRRS	Unranked
	Girdwood	MOA-AWWU Girdwood WW Treatment Fac	High		Hughes	Indian Mt. LRRS (LUST)	Low
	Girdwood	Portage Chevron Service Station 9-2609	High		Hughes	Indian Mt. LRRS 2004 Spill Arctec	Low
	Girdwood	USFS Peterson Creek Quarry	High	1287		Indian Mt. LRRS Dump Area (SD01)	Unranked
	Glennallen	CVEA Glennallen Power Plant GW	Medium		Hughes	Indian Mt. LRRS Landfill (LF04)	Unranked
	Glennallen	FAA Gulkana	Low		Hughes	Indian Mt. LRRS Landfill (LF05)	Low
	Glennallen	FAA Gulkana Station	Medium		Hughes	Indian Mt. LRRS Landfill (LF06)	Low
	Glennallen	Former Lake Louise Convenience Store	Low	1291		Indian Mt. LRRS Road Oiling (SD07)	Low
	Glennallen	Glennallen Quick Stop	High		Hughes	Indian Mt. LRRS Spill Area (SS11)	High
	Glennallen	Gulkana Air Service	High		Hughes	Indian Mt. LRRS Upper Camp PCB Spill	High
	Glennallen	Hub of Alaska, Inc.	Unranked		Hughes	Indian Mt. LRRS WACS (OT08)	High
	Glennallen	Lake Louise Air Force Rec Camp	Low		Hughes	Indian Mt. LRRS Waste Area (SS02)	Low
	Glennallen Grayling	NPS Gulkana Airport	Unranked		Hughes Hughes	Indian Mt. LRRS Waste Area (SS03)	Low
	Grayling Grayling	Grayling AVEC Powerhouse TF	Low		Hughes	Indian Mt. LRRS Waste Area (SS09) Indian Mt. LRRS Waste Area (SS10)	High
	Grayling Grayling	Grayling BIA School Tank Farm Grayling City Tank Farm	Low High		Hughes	Indian Mt. LRRS Waste Area (SS10)  Indian River Gold Mine Camp	Low High
	Grayling	Grayling City Tank Farm Grayling Iditarod School TF	High		Huslia	Huslia Huntington School ASTs	High
	Grayling	Grayling Native Corporation TF	Low		Huslia	Huslia Water Treatment Plant TF	High
	Grayling	Grayling Native Corporation 17 Grayling Native Store Tank Farm	High		Hydaburg	Hydaburg Cannery Powerhouse	High
	Gustavus	Excursion Inlet Drum Site	Low		Hydaburg	Soda Bay Shop Spill	Unranked
	Gustavus	FAA Gustavus	High		Hyder	Riverside Mine	High
	Gustavus	NPS Glacier Bay - Glacier Bay Lodge	Low		Iliamna	Big Mountain RRS LF005	High
	Gustavus	NPS Glacier Bay Bartlett Cove	Medium			Big Mountain RRS SS009	High
	Haines	ADOTPF - Haines Maintenance Station	Low		Iliamna	Big Mountain RRS SS010	High
	Haines	Delta Western Haines	High		Iliamna	Big Mountain RRS ST001	Low
	Haines	FAA Haines Station	High		Iliamna	FAA Iliamna Station	Unranked
	Haines	Haines Borough School District USTs	Low		Iliamna	FAA Iliamna Station Living Quarters	Unranked
	Haines	Haines Fuel Terminal - Goo Pit	Low		Iliamna	FAA Iliamna Station NDB	Unranked
	Haines	Haines Light & Power Company	High		Iliamna	Iliamna AFB Drum Cache 1	Low
	Haines	Haines POL Terminal	Low		Iliamna	Iliamna-Newhalen Nondalton Electric	High
	Haines	Haines Sawmill	High		Iliamna	Newhalen Bulk Fuel Storage	High
	Haines	Haines Tank Farm	Unranked		Iliamna	USPS Iliamna Post Office	Unranked
	Haines	Haines-Fairbanks Pipeline MP 1.9	Low		Indian	Mile 98.6 Pipeline Leak DUPLICATE SITE	Unranked
	Haines	LAB Flying Service Hangar	High		Juneau	ADOT&PF Juneau Equipment Yard	High
	Haines	Residence - Allen Road Hagwood Spill	High		Juneau	ADOTPF - Regional Complex - Juneau	High
	Haines	USCG Eldred Rock Light Station	Medium		Juneau	A-J Mine	Low
	Healy	GVEA Healy Power Plant	Low		Juneau	AKARNG Juneau AAOF	High

1327 Juneau	No.	Location	Site Name	Priority	No.	Location	Site Name	Priority
1323   Juneau   Alaska Gastineau Miner Tailings   High   1381   Kaktovik   NSB Kaktovik Tank Farm   Low   Low   1325   Juneau   CBJ - Hagevig Fire Training Center   High   1384   Kaktovik   NSB Kaktovik Novageauk Point / PERP   High   1326   Juneau   CBJ - Hagevig Fire Training Center   High   1384   Kaktovik   Novageauk Point / PERP   High   1326   Juneau   CBJ - Hagevig Fire Training Center   High   1385   Kaktovik   Novageauk Point / PERP   High   1379   Juneau   CBJ - Gaster Valley Fire Station   Low   1388   Kaktovik   Novageauk Point / PERP   High   1379   Juneau   CBJ - Gaster Valley Fire Station   Low   1388   Kaktag   Kaltag Sendor Oli Sepp   High   1379   Kaktag   Kaltag Sendor Oli Sepp   High   1379   Kaktag   Kaltag Sendor Oli Sepp   High   1379   Kastad   Kaktag   Kaltag Sendor Oli Sepp   High   1370   Kastad   Kaktag   Kaltag Sendor Oli Sepp   High   1370   Kastad   Kaktag   Kaltag Sendor   Kaltag   Kaltag Sendor   Kaltag Sendor   High   1379   Kantad   Kaltag Sendor	1321	Juneau	Alaska Airlines - Juneau Cargo Building	Low	1381	Kaktovik	Marsh Creek Barrel Dump / DERP	Low
1325   Junean   CBJ - Capital Transif Bus Barn   High   1385   Kaktowik Tank Farm Terminal   Low   1315   Junean   CBJ - Lemon Creek Lift Station   Low   1316   Lateston   CBJ - Lemon Creek Lift Station   High   1326   Katowik   Navagapa Pront / DFER   High   1326   Mactowik   Navagapa Pront / DFER   High   1326   Mactowik   Navagapa Pront / DFER   High   1328   Marian   CBJ - Grain   CBJ - West planta in Lateston   High   1328   Marian   CBJ - West planta in Lateston   High   1328   Marian   CBJ - West planta in Lateston   High   1328   Marian   CBJ - West planta in Lateston   High   1328   Marian   Maria	1322	Juneau	Alaska Airlines - Juneau Cargo Facility	Medium	1382	Kaktovik	NSB Kaktovik KIC Pad	High
1325 Juneau   CBJ - Hangwig Fire Training Center	1323	Juneau	Alaska Gastineau Mine Tailings	High	1383	Kaktovik	NSB Kaktovik Tank Farm	Low
1365   Janeau   Cili   Lemon Creek Lift Station   Low   Lo	1324	Juneau	CBJ - Capital Transit Bus Barn	High	1384	Kaktovik	NSB Kaktovik Tank Farm Terminal	Low
1327 Juneau	1325	Juneau	CBJ - Hagevig Fire Training Center	High			Nuvagapak Point / DERP	High
1282 Juneau		Juneau	CBJ - Lemon Creek Lift Station	Low				Unranked
1329 Juneau   Channel Martina Ine Juneau   High   130 Juneau   Dolta Western Juneau Apropt Fuel Storage   High   131 Juneau   Dolta Western Juneau Apropt Fuel Storage   Low   131 Juneau   Dimond Courthouse UST-Juneau   Low   131 Juneau   ERL Auto   Untranked   132 Juneau   ERL Auto   Untranked   133 Juneau   ERL Auto   Untranked   133 Juneau   ERL Auto   Untranked   133 Juneau   ERL Auto   Untranked   134 Juneau   ERL Auto   Untranked   134 Juneau   ERL Auto   Untranked   134 Juneau   FAA Juneau Stofto   Untranked   134 Juneau   FAA Juneau Stofto   Untranked   134 Juneau   FAA Juneau Stafton   Low   139 Kenai   Arkar Karron Kokenai FSA   Low   1313 Juneau   Godstein Building   Medium   137 Kenai   Arkar Calascom Soldotta Microwave   High   1336 Juneau   Godstein Building   Medium   1377 Kenai   Cannery Loop #3   Medium   1379 Juneau   Green's Construction Drum Site   High   1340 Juneau   Green's Construction Drum Site   High   1340 Juneau   Hobyt Traity Episcopal Church   High   1340 Juneau   Hobyt Traity Episcopal Church   High   1341 Juneau   Hobyt Traity Episcopal Church   High   1341 Juneau   Juneau Ariport Tweling Facility   High   1401 Kenai   Drift River Facility 1968 Pipeline   Low   1342 Juneau   Juneau Ariport Tweling Facility   High   1403 Kenai   Drift River Facility 1968 Pipeline   Low   1344 Juneau   Juneau Community Building   High   1405 Kenai   Drift River Facility 1948 Pipeline   Low   1344 Juneau   Juneau Green's Contract   High   1406 Kenai   Drift River Facility 1948 Pipeline   Low   1344 Juneau   Juneau (Facility 1940 Pipeline   Low   1406 Kenai   Drift River Facility 1949 Pipeline   Low   1344 Juneau   Juneau (Facility 1940 Pipeline   Low   1406 Kenai   Drift River Facility 1949 Pipeline   Low   1344 Juneau   Juneau (Facility 1940 Pipeline   Low   1406 Kenai   Drift River Facility 1949 Pipeline   Low   1406 Kenai   Drift	1327	Juneau		High			Kaltag Former Bulk Storage Co-op TF	High
1333   Juneau   Diemod Courthouse UST-Juneau   Low   1334   Juneau   Est.   Auto   Low	1328	Juneau	CBJ Glacier Valley Fire Station	Low	1388	Kaltag	Kaltag School Oil Seep	High
1331 Juneau   Dimond Courthouse UST-Juneau   Low   1392 Juneau   ERI, Auto   Unranked   1393 Juneau   ERI, Auto   Unranked   1394 Kasilof   Ryden Homestick Hong St. Druns   High   1333 Juneau   FAA_Juneau SFOP   High   1335 Juneau   FAA_Juneau SFOP   High   1335 Juneau   FAA_Juneau Storp   High   1335 Juneau   FAA_Juneau Storp   Low   1395 Kensi   Alsaka Oli Sales Kemil Bulk Plant   High   1335 Juneau   Gas N Go Juneau   Low   1396 Kensi   Ara Ta Alassom Soldotna Microwave   High   1336 Juneau   Gas N Go Juneau   Low   1396 Kensi   Ara Ta Alassom Soldotna Microwave   High   1337 Juneau   Goldstein Building   Medium   1397 Kensi   Carnery Loop #3   Medium   1393 Juneau   Green's Construction Drum Site   High   1339 Juneau   Green's Construction Drum Site   High   1339 Juneau   GSA - Juneau Federal Building-Reg LUST   Medium   1398 Kensi   Carnery Loop #3   Medium   1340 Juneau   Hobart Bay Logaign Camp   High   1400 Juneau   Hobart Bay Logaign Camp   High   1400 Juneau   Hobart Bay Logaign Camp   High   1401 Kensi   Drut's Full Federal   Low   1424 Juneau   Juneau Airport Traveladee UHOT   High   1401 Kensi   Drift River Facility -1968 Pipeline   Low   1424 Juneau   Juneau Airport Traveladee UHOT   High   1401 Kensi   Drift River Facility -1968 Pipeline   Low   1424 Juneau   Juneau Community Building   High   1403 Kensi   Drift River Facility -1968 Pipeline   Low   1424 Juneau   Juneau Community Building   High   1404 Kensi   Drift River Facility -1968 Pipeline   Low   1424 Juneau   Juneau Community Building   High   1405 Kensi   Drift River Facility -1968 Pipeline   Low   1424 Juneau   Juneau Community Building   High   1406 Kensi   Drift River Facility -1968 Pipeline   Low   1424 Juneau   Juneau Cruck Ship Deck   Low   1404 Kensi   Drift River Facility -1968 Pipeline   Low   1404 Juneau   Juneau Cruck Ship Deck   Low   1406 Kensi   Drift River Facility -1968 Pipeline   Low   1406 Kensi   Juneau Kensi Gas Federal Building Kensi   1406 Kensi   Juneau Kensi Gas Federal Building Kensi   1406 Kensi   Juneau Kensi			Channel Marina Inc Juneau	High			AKARNG Kasigluk FSA	High
1333 Juneau	1330	Juneau	Delta Western Juneau Airport Fuel Storage	High	1390	Kasilof		Low
1333 Juneau			Dimond Courthouse UST-Juneau		1391			Low
1334 Juneau				Unranked				High
1335   Juneau				Low				Low
1335   Janeau			FAA - Juneau SFOP	High				
1337   Janeau   Goldstein Building   Medium   1397   Kenai   Cannery Loop #3   Medium   1338   Janeau   Greens Construction Drum Site   High   1398   Kenai   City of Kenai Maintenance Yard   High   1390   Juneau   GSA - Juneau Federal Building-Reg LUST   Medium   1398   Kenai   Dowell Schlumberger - Kenai   Medium   1400   Juneau   Hobart Bay Logging Camp   High   1400   Kenai   Dovell Schlumberger - Kenai   Medium   1401   Juneau   Hobart Bay Logging Camp   High   1400   Kenai   Dovell Schlumberger - Kenai   Medium   1402   Juneau   Juneau Airport Fueling Facility   High   1403   Kenai   Drift River Facility - 1968 Pipeline   Low   1403   Juneau   Juneau Airport Travelodge UHOT   High   1403   Kenai   Drift River Facility - High   1403   Kenai   Drift River Facility - High   1404   Kenai   Drift River Facility - High   1404   Kenai   Drift River Facility - Medium   High   1405   Kenai   Drift River Facility - Medium   High   1407   Kenai   FAA - Kenai (Airport Fuel Service   Medium   Mendenhall WW Treatment Plant   High   1407   Kenai   Kenai (Sas Field Pad 14-6   High   Hi	_			Low				High
1338   Janeau   Green's Construction Drum Site   High   1398   Kenai   City of Kenait Maintenance Yard   High   1390   Intenait   Intenait   1390   Intenait   Intena								
1393   Janeau   GSA - Janeau Federal Building-Reg LUST   Medium   1399   Kenai   Dowell Schlumberger - Kenai   Medium   1400   Lana   Dowell Schlumberger - Kenai   Medium   1400   Lana   Dowell Schrift   Low   1400   Lana   Dowell Schrift   Low   1400   Lana   Dowell Schrift   Low   1401   Lana   Lan							<del>-</del>	
Hohart Bay Logging Camp								
1341   Juneau   Holy Trinity Episcopal Church   High   1401   Kenai   Drift River Facility - 1968 Pipeline   Low   1402   Kenai   Drift River Facility - 1968   Low   1402   Kenai   Drift River Facility - 1968   Low   1403   Kenai   Drift River Facility - 1404   Low   1404   Low   1405   Kenai   Drift River Facility - 1404   Low   1404   Low   1405   Kenai   Drift River Facility - 1405   Low   1406   Kenai   Drift River Facility - 1406   Low   1406   Kenai   Drift River Facility - 1407   Low   1408   Low   1408   Kenai   Drift River Facility - 1407   Low   1408   Low   14			., .,				•	
Juneau   Juneau Airport Fueling Facility   High   1403   Kenai   Drift River Facility-Ballast Tank   Unranked   1343   Juneau Airport Fueling Facility   High   1403   Kenai   Drift River Facility-Augas Tank   Low   1344   Juneau August Community Building   High   1346   Juneau   Juneau Community Building   High   1347   Juneau   Juneau Federal Building   High   1347   Juneau   Juneau Federal Building   High   1407   Kenai   Drum Site - Mile 8-Kenai Spur Hwy.   High   1348   Juneau   Juneau Reok Dump   Low   1408   Kenai   Drum Site - Mile 8-Kenai Spur Hwy.   High   1348   Juneau   Mendenhalt Mall HOTs   High   1407   Kenai   FAA - Kenai ARSR   Unranked   1359   Juneau   Mendenhalt Mall HOTs   High   1410   Kenai   Kenai Gas Field Pad 14-6   High   1350   Juneau   NPS Glacier Bay - Indian Pt Shop (GBJ-B)   Unranked   1351   Juneau   NPS Glacier Bay - Indian Pt Shop (GBJ-B)   Unranked   1352   Juneau   Perseverance Mill   High   1353   Juneau   Perseverance Mill   High   1354   Juneau   Residence - 1048   Ann Coleman Rd HHOT   High   1413   Kenai   Kenai Gas Field Pad 41-7, 1999   High   1355   Juneau   Residence - 1048   Ann Coleman Rd HHOT   High   1414   Kenai   Kenai Gas Field Pad 41-7, 1999   High   1415   Kenai   Kenai Gas Field Pad 41-7, 1999   High   1415   Kenai   Kenai Gas Field Pad 41-7, 1999   High   1415   Kenai   Kenai Gas Field Pad 41-7, 1999   High   1415   Kenai   Kenai Gas Field Pad 41-7, 1999   High   1415   Kenai   Kenai Gas Field Pad 41-7, 1999   High   1415   Kenai   Kenai Gas Field Pad 41-7, 1999   High   1415   Kenai   Kenai Gas Field Pad 41-7, 1999   High   1415   Kenai   Kenai Gas Field Pad 41-7, 1999   High   1416   Kenai   Kenai Gas Field Pad 41-7, 1999   High   1417   Kenai   Kenai Gas Field Pad 41-7, 1999   High   1418   Kenai   Kenai Gas Field Pad 41-7, 1999   High   1418   Kenai   Kenai Gas Field Pad 41-7, 1999   High   1418   Ke	_		2 50 0 1					
Juneau Juneau Airport Fueling Facility   High   1403 Kenai   Drift River Facility -Bum Pit   Unranked   1344 Juneau Juneau Airport Travelodge UHOT   High   1404 Kenai   Drift River Facility -Aygas Tank F-3   Low   1404 Kenai   Drift River Facility -Aygas Tank F-3   Low   1404 Kenai   Drift River Facility -Aygas Tank F-3   Low   1404 Kenai   Drift River Facility -Aygas Tank F-3   Low   1404 Kenai   Drift River Facility -Aygas Tank F-3   Low   1404 Kenai   Drift River Facility -Aygas Tank F-3   Low   1405 Kenai   Drift River Facility -Aygas Tank F-3   Low   1406 Kenai   Drift River Facility -Aygas Tank F-3   Low   1406 Kenai   Drift River Facility -Aygas Tank F-3   Low   1406 Kenai   Drift River Facility -Aygas Tank F-3   Low   1406 Kenai   Drift River Facility -Aygas Tank F-3   Low   1406 Kenai   Drift River Facility -Aygas Tank F-3   Low   1408 Kenai   Drift River Facility -Aygas Tank F-3   Low   1408 Kenai   Drift River Facility -Aygas Tank F-3   Low   1408 Kenai   Drift River Facility -Aygas Tank F-3   Low   1408 Kenai   Drift River Facility -Aygas Tank F-3   Low   1408 Kenai   Drift River Facility -Aygas Tank F-3   Low   1408 Kenai   Drift River Facility -Aygas Tank F-3   Low   1408 Kenai   Drift River Facility -Aygas Tank F-3   Low   1408 Kenai   Drift River Facility -Aygas Tank F-3   Low   1408 Kenai   Drift River Facility -Aygas Tank F-3   Low   1408 Kenai   Drift River Facility -Aygas Tank P-3   Low   1408 Kenai   Drift River Facility -Aygas Tank P-3   Low   1409 Kenai   Kenai Gas Field Pad 14-6   High   1418 Kenai   Kenai Gas Field Pad 14-6   High   1418 Kenai   Kenai Gas Field Pad 14-7, 1986   Unranked   1418 Kenai   Revai Gas Field Pad 14-7, 1986   Unranked   1418 Kenai   Kenai Gas Field Pad 14-7, 1986   Unranked   1418 Kenai   Kenai Gas Field Pad 14-7, 1986   Unranked   1418 Kenai   Kenai Gas Field Pad 14-7, 1986   Unranked   1418 Kenai   Kenai Gas Field Pad 14-7, 1986   Unranked   1418 Kenai   Kenai Gas Field Pad 14-7, 1986   Unranked   1418 Kenai   Kenai Gas Field Pad 14-7, 1986   Unranked   1418			<del> </del>					
1345   Juneau   Juneau Cruse Chip   High   1404   Kenai   Drift River Facility-Avgas Tank F-3   Low   1345   Juneau   Juneau Cruse Ship Dock   Low   1408   Kenai   Duct or Sheetmetal, Inc.   High   1407   Kenai   Duct or Sheetmetal, Inc.   High   1408   Kenai   Duct or Sheetmetal, Inc.   High   1408   Kenai   Managara   Managara								
1345 Juneau   Juneau Community Building   High   1405 Kenai   Drum Site - Mile 8-Kenai Spur Hwy.   High   1346 Juneau   Juneau Cruise Ship Dock   Low   1406 Kenai   Duct or Sheetmetal, Ine.   High   1407 Kenai   Juneau Pock Dump   Low   1408 Kenai   Duct or Sheetmetal, Ine.   High   1408 Juneau   Juneau Rock Dump   Low   1408 Kenai   Kenai Kena								
1345   Juneau   Juneau Cruise Ship Dock   Low   1406   Kenai   Duct or Sheetmetal, Inc.   High   1437   Juneau   Juneau Ged Dump   Low   1407   Kenai   FAA - Kenai ARSR   Unranked   1349   Juneau   Mendenhall Mall HOTS   High   1409   Kenai   Kenai Argort Fuel Service   Medium   1349   Juneau   Mendenhall Wall Treatment Plant   High   1409   Kenai   Kenai Gas Field Pad 14-6   High   1350   Juneau   NPS Glacier Bay- Indian Point (GBJ-A Res)   Unranked   1351   Juneau   NPS Glacier Bay- Indian Pt Shop (GBJ-B)   Unranked   1352   Juneau   NPS Glacier Bay- Indian Pt Shop (GBJ-B)   Unranked   1353   Juneau   NPS Glacier Bay- Indian Pt Shop (GBJ-B)   Unranked   1353   Juneau   Perseverance Mill   High   1354   Juneau   Residence - 10481 Ann Coleman Rd HHOT   High   1355   Juneau   Residence - 10481 Ann Coleman Rd HHOT   High   1355   Juneau   Residence - 2790 Fritz Cove Road UHOT   High   1357   Juneau   Residence - 1317 4th Street HHOT   High   1418   Kenai   Tesoro Cook Inlet Bluff Spill   Low   1358   Juneau   Residence - Misty Lane HHOT   High   1419   Kenai   Tesoro Cook Inlet Bluff Spill   Low   1359   Juneau   Residence - Misty Lane HHOT   High   1419   Kenai   Tesoro Cook Inlet Bluff Spill   Low   1360   Juneau   Shepherd of the Valley Church HOT   High   1419   Kenai   UNOCAL Chemical - Sulfinol Spill   Low   1361   Juneau   Unocal - #5785- Airport Union   Medium   1422   Kenai   UNOCAL Chemical - Sulfinol Spill   Low   1362   Juneau   Unocal - #5785- Airport Union   Medium   1422   Kenai   Waldevod AFS Landfill Area   Medium   1363   Juneau   Unocal - #5785- Airport Union   Medium   1422   Kenai   Waldevod AFS Ride & Fring Ranges   Low   1364   Juneau   Unocal - #5786- Airport Union   High   1420   Kenai   Waldevod AFS Ride & Fring Ranges   Low   1365   Kake   Point McCartney Logging Camp   High   1427   Ketchikan   ADOTPF- Main Shop Ketchikan   Medium   1428   Ketchikan   ADOTPF- Main Shop Ketchikan   Low   1438   Ketchikan   Calder Mine Facility   Unranked   1438   Ketchikan   Calder Mine Facility   Unr							, , , , , , , , , , , , , , , , , , ,	
1347 Juneau   Juneau Rock Dump   Low   1407 Kenai   F.A Kenai ARSR   Unranked   1348 Juneau   Juneau Rock Dump   Low   1409 Kenai   Kenai Ariport Fuel Service   Medium   1349 Juneau   Mendenhall Mall HOTS   High   1410 Kenai   Kenai Gas Field Pad 14-6   High   1350 Juneau   NPS Glacier Bay - Indian Point (GBJ-A Res)   Unranked   1410 Kenai   Kenai Gas Field Pad 14-18   High   1410 Kenai   Kenai Gas Field Pad 14-18   High   1351 Juneau   NPS Glacier Bay - Indian Pt Shop (GBJ-B)   Unranked   1412 Kenai   Kenai Gas Field Pad 41-7, 1986   Unranked   1353 Juneau   Perseverance Mill   High   1413 Kenai   Kenai Gas Field Pad 41-7, 1986   Unranked   1353 Juneau   Rawn Way   High   1414 Kenai   Kenai Gas Field Pad 41-7, 1999   High   1354 Juneau   Rawn Way   High   1414 Kenai   North Road Tesoro   Medium   1355 Juneau   Residence - 10481 Ann Coleman Rd HHOT   High   1415 Kenai   Quonset Hut Apartments   Low   1357 Juneau   Residence - 2790 Fritz Cove Road UHOT   High   1416 Kenai   Tesoro Cook Intel Buff Spill   Low   1358 Juneau   Residence - Misty Lame HHOT   High   1418 Kenai   UNOCAL Chemical - Sulfinol Spill   Low   1359 Juneau   Residence - With Street HOT   High   1418 Kenai   UNOCAL Chemical - Sulfinol Spill   Low   1360 Juneau   Shepherd of the Valley Church HOT   High   1420 Kenai   UNOCAL Chemical Plant - drain   Low   1361 Juneau   Unocal - #5785 - Airport Union   Medium   1362 Juneau   Unocal - #5785 - Airport Union   Medium   1420 Kenai   Wildwood AFS High Frequency Facility   Low   1421 Kenai   Wildwood AFS High Frequency Facility   Low   1424 Kenai   Wildwood AFS High Frequency Facility   Low   1366 Kake   Kake Tribal Logging Truck Shop   High   1428 Kenai   Wildwood AFS High Frequency Facility   Low   1426 Ketchikan   ADOT*P-PDS Ketchikan Shop   Medium   1370 Kaktovik   Barter Island DEW - Otarage   High   1428 Ketchikan   ADOT*P-PDS Ketchikan Shop   Medium   1370 Kaktovik   Barter Island DEW - Otarage   High   1431 Ketchikan   Calder Mine Facility   Unranked   1431 Ketchikan   Calder Mine Facility								
1349 Juneau   Juneau Rock Dump   Low   1408 Kenai   Kenai Airport Fuel Service   Medium   1349 Juneau   Mendenhall Mall HOTS   High   1409 Kenai   Kenai Gas Field Pad 14-6   High   1350 Juneau   Mendenhall Ww Treatment Plant   High   1410 Kenai   Kenai Gas Field Pad 34-31   Low   1351 Juneau   NPS Glacier Bay- Indian Point (GBJ-A Res)   Unranked   1411 Kenai   Kenai Gas Field Pad 34-31   Low   1352 Juneau   NPS Glacier Bay- Indian Pt Shop (GBJ-B)   Unranked   1411 Kenai   Kenai Gas Field Pad 41-18   High   1412 Kenai   Kenai Gas Field Pad 41-17, 1986   Unranked   1353 Juneau   Residence - 10481 Ann Coleman Rd HHOT   High   1414 Kenai   Kenai Gas Field Pad 41-7, 1999   High   1355 Juneau   Rawn Way   High   1414 Kenai   North Road Tesoro   Medium   1355 Juneau   Residence - 1979 Fritz Cove Road UHOT   High   1415 Kenai   North Road Tesoro   Medium   1355 Juneau   Residence - 2790 Fritz Cove Road UHOT   High   1416 Kenai   Tesoro Alaska Refinery   High   1357 Juneau   Residence - 1517 4th Street HHOT   High   1416 Kenai   Tesoro Alaska Refinery   High   1418 Kenai   UNOCAL Ammonia Plant   Low   1359 Juneau   Residence - W7th Street   High   1419 Kenai   UNOCAL Chemical - Sulfinol Spill   Low   1360 Juneau   Shepherd of the Valley Church HOT   High   1419 Kenai   UNOCAL Chemical - Sulfinol Spill   Low   1361 Juneau   Thane Bunker Fuel Tanks   Low   1421 Kenai   UNOCAL Chemical - Sulfinol Spill   Low   1362 Juneau   USFS Duck Creek Administration   High   1422 Kenai   Walder Street Drums   Low   1421 Kenai   Wildwood AFS High Frequency Facility   Low   1422 Kenai   Walder Street Drums   Low   1424 Kenai   Wildwood AFS High Frequency Facility   Low   1424 Kenai   Wildwood AFS High Frequency Facility   Low   1426 Kenai   Wildwood								
1349   Juneau   Mendenhall Mul HOTs   High   1350   Juneau   Mendenhall WW Treatment Plant   High   1350   Juneau   Mendenhall WW Treatment Plant   High   1410   Kenai   Kenai Gas Field Pad 14-6   High   1351   Juneau   NPS Glacier Bay- Indian Point (GBJ-A Res)   Unranked   1411   Kenai   Kenai Gas Field Pad 41-18   High   1352   Juneau   NPS Glacier Bay- Indian Pt Shop (GBJ-B)   Unranked   1412   Kenai   Kenai Gas Field Pad 41-7, 1986   Unranked   1413   Juneau   Residence May   High   1414   Kenai   Kenai Gas Field Pad 41-7, 1986   Unranked   1412   Kenai   Kenai Gas Field Pad 41-7, 1986   Unranked   1413   Kenai   Kenai Gas Field Pad 41-7, 1999   High   1354   Juneau   Residence - 10481   Ann Coleman Rd HHOT   High   1414   Kenai   North Road Tesoro   Medium   1355   Juneau   Residence - 10481   Ann Coleman Rd HHOT   High   1415   Kenai   Quonset Hut Apartments   Low   1360   Juneau   Residence - Misty Lane HHOT   High   1416   Kenai   Tesoro Cook Inlet Bluff Spill   Low   1359   Juneau   Residence - Misty Lane HHOT   High   1418   Kenai   UNOCAL Ammonia Plant   Low   1360   Juneau   Shepherd of the Valley Church HOT   High   1419   Kenai   UNOCAL Chemical Sulfinol Spill   Low   1360   Juneau   Unocal - #5785 - Airport Union   Medium   1362   Juneau   USFS Ducek Creek Administration   High   1420   Kenai   Wildwood AFS Landfill Area   Low   1421   Kenai   Wildwood AFS Landfill Area   Medium   1365   Kake   Kake Power Plant   Unranked   1422   Kenai   Wildwood AFS Rifle & Firing Ranges   Low   1424   Kenai   Wildwood AFS Rifle & Firing Ranges   Low   1425   Kenai   Wildwood AFS Rifle & Firing Ranges   Low   1426   Ketchikan   ADOTRPF DPS Ketchikan   Medium   1360   Kake   Point McCartney Logging Camp   High   1428   Ketchikan   ADOTRPF DPS Ketchikan   Medium   1370   Kaktovik   Barter Island DEW - Dump Area NW   Unranked   1431   Ketchikan   Fire Cove Phoenix Log   Low   1438   Ketchikan   ADOTRPF DPS Ketchikan   Medium   1378   Kaktovik   Barter Island DEW - Dump Area NW   Unranked   1431   Ketchikan   USC								
1350 Juneau   Mendenhall WW Treatment Plant   High   1351 Juneau   NPS Glacier Bay- Indian Point (GBJ-A Res)   Unranked   1351 Juneau   NPS Glacier Bay- Indian Pint (GBJ-A Res)   Unranked   1411 Kenai   Kenai Gas Field Pad 41-18   High   1352 Juneau   Perseverance Mill   High   1412 Kenai   Kenai Gas Field Pad 41-18   High   1353 Juneau   Perseverance Mill   High   1414 Kenai   Kenai Gas Field Pad 41-7, 1986   Unranked   1353 Juneau   Residence - 10481 Ann Coleman Rd HHOT   High   1414 Kenai   North Road Tesoro   Medium   1355 Juneau   Residence - 10481 Ann Coleman Rd HHOT   High   1415 Kenai   Cunser Hut Apartments   Low   1356 Juneau   Residence - 517 4th Street HHOT   High   1416 Kenai   Tesoro Alaska Refinery   High   1357 Juneau   Residence - M7th Street   High   1417 Kenai   Tesoro Cook Inlet Bluff Spill   Low   1359 Juneau   Residence - W7th Street   High   1418 Kenai   UNOCAL Chemical - Sulfinol Spill   Low   1359 Juneau   Residence - W7th Street   High   1410 Kenai   Tesoro Cook Inlet Bluff Spill   Low   1359 Juneau   Residence - W7th Street   High   1418 Kenai   UNOCAL Chemical - Sulfinol Spill   Low   1360 Juneau   Shepherd of the Valley Church HOT   High   1419 Kenai   UNOCAL Chemical - Sulfinol Spill   Low   1360 Juneau   Unocal - #5785 - Airport Union   Medium   1421 Kenai   Waller Street Drums   Low   1362 Juneau   USFS Duck Creek Administration   High   1428 Kenai   Waller Street Drums   Low   1364 Juneau   USFS Juneau Ranger District Warehouse   Low   1424 Kenai   Wildwood AFS Landfill Area   Medium   1366 Kake   Kake Point McCartney Shop   High   1428 Kenai   Wildwood AFS Landfill Area   Medium   1367 Kake   Point McCartney Shop   High   1428 Ketchikan   ADOTPF- Main Shop Ketchikan   Medium   1370 Kaktovik   Barter Island DEW - Dump Area NW   Unranked   1472 Ketchikan   ADOTPF- Main Shop Ketchikan   Medium   1374 Kaktovik   Barter Island DEW - Pol. Tanks   Low   1434 Ketchikan   Seaver Falls Mine   Medium   1376 Kaktovik   Barter Island DEW - Pol. Tanks   Low   1438 Ketchikan   USCG Ketchika								
1352 Juneau NPS Glacier Bay- Indian Point (GBJ-A Res)   Unranked   1412 Kenai   Kenai Gas Field Pad 41-7, 1986   Unranked   1352 Juneau   Perseverance Mill   High   1413 Kenai   Kenai Gas Field Pad 41-7, 1986   Unranked   1415 Juneau   Rawn Way   High   1414 Kenai   North Road Tesoro   Medium   1355 Juneau   Residence - 10481 Ann Coleman Rd HHOT   High   1415 Kenai   Quonset Hut Apartments   Low   Low   1415 Juneau   Residence - 2790 Fritz Cove Road UHOT   High   1416 Kenai   Tesoro Alaska Refinery   High   1357 Juneau   Residence - 2790 Fritz Cove Road UHOT   High   1416 Kenai   Tesoro Cook Inlet Bluff Spill   Low   1358 Juneau   Residence - 1317 4th Street HHOT   High   1417 Kenai   Tesoro Cook Inlet Bluff Spill   Low   1358 Juneau   Residence - With Street   High   1419 Kenai   UNOCAL Ammonia Plant   Low   1359 Juneau   Residence - With Street   High   1419 Kenai   UNOCAL Chemical - Sulfinol Spill   Low   1360 Juneau   Shepherd of the Valley Church HOT   High   1420 Kenai   UNOCAL Chemical Plant - drain   Low   1361 Juneau   Thane Bunker Fuel Tanks   Low   1421 Kenai   Waller Street Drums   Low   1362 Juneau   USFS Duck Creek Administration   High   1423 Kenai   Wards Cove Packing   Medium   1363 Juneau   USFS Duck Creek Administration   High   1424 Kenai   Wildwood AFS High Frequency Facility   Low   1424 Kenai   Wildwood AFS Rifle & Firing Ranges   Low   1425 Kenai   Wildwood AFS Rifle & Firing Ranges   Low   1426 Kenai   Wildwood AFS Rifle & Firing Ranges   Low   1427 Ketchikan   ADOT#PF Diffs Ketchikan   Medium   1367 Kake   Point McCartney Shop   High   1428 Ketchikan   ADOT#PF Diffs Ketchikan   High   1438 Ketchikan   ADOT#PF Main Shop Ketchikan   High   1438 Ketchikan   Baver Falls Mine   High   1438 Ketchikan   Moh Bay Mine   High   1438 Ketchikan   Moh Bay Mine   Medium   1376 Kaktovik   Barter Island DEW - Old Landfill   High   1438 Ketchikan   Moh Bay Mine   Medium   1376 Kaktovik   Barter Island DEW - Old Landfill   High   1438 Ketchikan   USCG Ketchikan   Low   1438 Ketchikan   USCG Ketchikan								
1352 Juneau   NPS Glacier Bay - Indian Pt Shop (GBJ-B)   Unranked   1353 Juneau   Perseverance Mill   High   High   1414 Kenai   Kenai Gas Field Pad 41-7, 1999   High   1415 Juneau   Rawn Way   High   1414 Kenai   North Road Tesoro   Medium   1355 Juneau   Residence - 1048 I Ann Coleman Rd HHOT   High   1415 Kenai   North Road Tesoro   Medium   1356 Juneau   Residence - 2790 Firtz Cove Road UHOT   High   1416 Kenai   North Road Tesoro   Medium   1357 Juneau   Residence - 2790 Firtz Cove Road UHOT   High   1415 Kenai   Quonset Hut Apartments   Low   1358 Juneau   Residence - 510 Firtz Cove Road UHOT   High   1416 Kenai   Tesoro Cook Intel Bluff Spill   Low   1359 Juneau   Residence - Misty Lane HHOT   High   1418 Kenai   UNOCAL Ammonia Plant   Low   1369 Juneau   Residence - With Street   High   1419 Kenai   UNOCAL Chemical Plant - drain   Low   1360 Juneau   Shepherd of the Valley Church HOT   High   1420 Kenai   UNOCAL Chemical Plant - drain   Low   1361 Juneau   Unocal - #5785 - Airport Union   Medium   1422 Kenai   Waller Street Drums   Low   1362 Juneau   USFS Juneau Ranger District Warehouse   Low   1421 Kenai   Wildwood AFS Landfill Area   Medium   1368 Kake   Kake Power Plant   Unranked   1425 Kenai   Wildwood AFS Landfill Area   Medium   1368 Kake   Point McCartney Logging Camp   High   1426 Ketchikan   ADOTREP FDR Stetchikan Shop   Medium   1368 Kake   Point McCartney Logging Camp   High   1427 Ketchikan   ADOTREP FDR Stetchikan Shop   Medium   1370 Kaktovik   Barter Island DEW - Dump Area NW   Unranked   1431 Ketchikan   Calder Mine Facility   Unranked   1432 Ketchikan   ADOTREP FDR Stetchikan   High   1433 Ketchikan   Ketchikan   General Hospital   High   1433 Ketchikan   Ketchikan   Moth Bay Mine   Medium   1374 Kaktovik   Barter Island DEW - Old Landfill   High   1435 Ketchikan   USCG Ketchikan Base   High   1478 Ketchikan   USCG Ketchikan Olders   High   Unranked   1437 Ketchikan   USCG Ketchikan Olders   High   Unranked   1438 Ketchikan   USCG Ketchikan Firing Range   Unranked   1439 Ketchikan								
1353 Juneau   Perseverance Mill   High   1354 Juneau   Rawn Way   High   1354 Juneau   Rawn Way   High   1414 Kenai   North Road Tesoro   Medium   1355 Juneau   Residence - 10481 Ann Coleman Rd HHOT   High   1415 Kenai   Quonset Hut Apartments   Low   1356 Juneau   Residence - 2790 Fritz Cove Road UHOT   High   1415 Kenai   Tesoro Alaska Refinery   High   1357 Juneau   Residence - 517 4th Street HHOT   High   1416 Kenai   Tesoro Cook Inlet Bluff Spill   Low   1358 Juneau   Residence - Misty Lane HHOT   High   1418 Kenai   UNOCAL Chemical - Sulfinol Spill   Low   1359 Juneau   Residence - With Street   High   1418 Kenai   UNOCAL Chemical - Sulfinol Spill   Low   1360 Juneau   Shepherd of the Valley Church HOT   High   1420 Kenai   UNOCAL Chemical - Sulfinol Spill   Low   1361 Juneau   Unocal - #5785 - Airport Union   Medium   1422 Kenai   Waller Street Drums   Low   1424 Kenai   UNOCAL Chemical Plant - drain   Low   1424 Kenai   UNOCAL Chemical Plant - drain   Low   1425 Kenai   UNOCAL Chemical Plant - drain   Low   1426 Kenai   UNOCAL Chemical Plant - drain   Low   1426 Kenai   UNOCAL Chemical Plant - drain   Low   1426 Kenai   Waller Street Drums   Low   1426 Kenai   Waller Street Drums   Low   1426 Kenai   Waller Street Drums   Low   1426 Kenai   Wildwood AFS High Frequency Facility   Low   1427 Ketchikan   ADOTPF DRS Ketchikan   Medium   1428 Ketchikan   ADOTPF DRS Ketchikan   ADOTPF DRS Ketchikan   Medium   1429 Ketchikan   ADOTPF DRS Ketchikan   ADOTPF DRS Ketchikan   Medium   1429 Ketchikan   AT&T Alascom Ketchikan Toll Center   High   1429 Ketchikan   AT&T Alascom Ketchikan Toll Center   High   1429 Ketchikan   ADOTPF DRS Ketchikan   Medium   1429 Ketchikan   Medium   Medium   1429 Ketchikan   Medium   Medium   1420 Ketchikan   Medium   Medium   Medium   Medium   Medium   Me			· · · · · · · · · · · · · · · · · · ·					
1354 Juneau   Rawn Way   High   1355 Juneau   Residence - 10481 Ann Coleman Rd HHOT   High   1356 Juneau   Residence - 2790 Fritz Cove Road UHOT   High   1415 Kenai   Quonset Hut Apartments   Low   1415 Juneau   Residence - 2790 Fritz Cove Road UHOT   High   1416 Kenai   Tesoro Calsaka Refinery   High   1417 Juneau   Residence - 517 4th Street HHOT   High   1418 Kenai   Tesoro Cook Inlet Bluff Spill   Low   1358 Juneau   Residence - Misty Lane HHOT   High   1419 Kenai   UNOCAL Ammonia Plant   Low   1369 Juneau   Residence - W7 th Street   High   1419 Kenai   UNOCAL Ammonia Plant   Low   1360 Juneau   Shepherd of the Valley Church HOT   High   1419 Kenai   UNOCAL Chemical - Sulfinol Spill   Low   1361 Juneau   Thane Bunker Fuel Tanks   Low   1420 Kenai   UNOCAL Chemical Plant - drain   Low   1362 Juneau   Unocal - #5785 - Airport Union   Medium   1420 Kenai   UNOCAL Chemical Plant - drain   Low   1363 Juneau   USFS Duck Creek Administration   High   1420 Kenai   Waller Street Drums   Low   1421 Kenai   Wildwood AFS High Frequency Facility   Low   1364 Juneau   USFS Juneau Ranger District Warehouse   Low   1424 Kenai   Wildwood AFS Landfill Area   Medium   1365 Kake   Kake Power Plant   Unranked   1426 Kenai   Wildwood AFS Rifle & Firing Ranges   Low   1426 Kenai   Wildwood AFS Rifle & Firing Ranges   Low   1427 Ketchikan   ADOT&PF DPS Ketchikan   Medium   1428 Ketchikan   ADOT&PF DPS Ketchikan   Medium   1428 Ketchikan   ADOT&PF DPS Ketchikan   Medium   1428 Ketchikan   AT&T Alascom Ketchikan Toll Center   High   1430 Ketchikan   AT&T Alascom Ketchikan Toll Center   High   1431 Ketchikan   Calder Mine Facility   Unranked   1431 Ketchikan   Ketchikan   Fire Cove Phoenix Log   Low   1431 Ketchikan   Ketchikan   Medium   1431 Ketchi								
1355 Juneau   Residence - 10481 Ann Coleman Rd HHOT   High   1360 Juneau   Residence - 2790 Fritz Cove Road UHOT   High   1416 Kenai   Tesoro Alaska Refinery   High   1418 Kenai   Tesoro Cook Inlet Bluff Spill   Low   1358 Juneau   Residence - Misty Lane HHOT   High   1418 Kenai   UNOCAL Ammonia Plant   Low   1359 Juneau   Residence - W 7th Street   High   1418 Kenai   UNOCAL Chemical - Sulfinol Spill   Low   1360 Juneau   Residence - W 7th Street   High   1419 Kenai   UNOCAL Chemical Plant - drain   Low   1361 Juneau   Thane Bunker Fuel Tanks   Low   1421 Kenai   UNOCAL Chemical Plant - drain   Low   1362 Juneau   Unocal - #5785 - Airport Union   Medium   1363 Juneau   USFS Duck Creek Administration   High   1428 Kenai   Walder Street Drums   Low   1364 Juneau   USFS Juneau Ranger District Warehouse   Low   1365 Kake   Kake Power Plant   Unranked   1425 Kenai   Wildwood AFS High Frequency Facility   Low   1366 Kake   Kake Tribal Logging Truck Shop   High   1426 Ketchikan   ADOT&PF DPS Ketchikan Shop   Medium   1368 Kake   Point McCartney Logging Camp   High   1427 Ketchikan   ADOTFPF Main Shop Ketchikan   Medium   1371 Kaktovik   Barter Island DEW - Dump Area NW   Unranked   1430 Ketchikan   ATAT Alascom Ketchikan Toll Center   High   1372 Kaktovik   Barter Island DEW - Garage   High   1433 Ketchikan   Ketchikan   Retchikan   Medium   1374 Kaktovik   Barter Island DEW - Old Landfill   High   1433 Ketchikan   Petro Menire Facility   Unranked   1375 Kaktovik   Barter Island DEW - Old Landfill   High   1436 Ketchikan   Petro Marine Ketchikan   Low   1376 Kaktovik   Barter Island DEW - White Alice   High   1436 Ketchikan   Petro Marine Ketchikan   High   1437 Ketchikan   Petro Marine Ketchikan   High   1437 Ketchikan   Petro Marine Ketchikan   High   1437 Ketchikan   South Tongass Service Station   High   1437 Ketchikan   South Tongass Service Station   High   1437 Ketchikan   USCG Ketchikan Pring Range   Unranked   1378 Kaktovik   Barter Island DEW - Pol Tanks   Low   1437 Ketchikan   USCG Ketchikan Pring Range							/	
1356 Juneau   Residence - 2790 Fritz Cove Road UHOT   High   1357 Juneau   Residence - 517 4th Street HHOT   High   1417 Kenai   Tesoro Cook Inlet Bluff Spill   Low   1358 Juneau   Residence - Misty Lane HHOT   High   1418 Kenai   UNOCAL Ammonia Plant   Low   1359 Juneau   Residence - W 7th Street   High   1418 Kenai   UNOCAL Chemical - Sulfinol Spill   Low   1360 Juneau   Shepherd of the Valley Church HOT   High   1420 Kenai   UNOCAL Chemical - Sulfinol Spill   Low   1361 Juneau   Thane Bunker Fuel Tanks   Low   1421 Kenai   Wards Cove Packing   Medium   1362 Juneau   Unocal - #5785- Airport Union   Medium   1363 Juneau   USFS Duck Creek Administration   High   1422 Kenai   Wards Cove Packing   Medium   1364 Juneau   USFS Juneau Ranger District Warehouse   Low   1424 Kenai   Wildwood AFS High Frequency Facility   Low   1364 Kake Power Plant   Unranked   1425 Kenai   Wildwood AFS Rifle & Firing Ranges   Low   1366 Kake   Kake Power Plant   Unranked   1425 Kenai   Wildwood AFS Rifle & Firing Ranges   Low   1426 Ketchikan   ADOT&PF DPS Ketchikan Shop   Medium   1367 Kake   Point McCartney Shop   High   1427 Ketchikan   ADOT&PF DPS Ketchikan Shop   Medium   1368 Kake   Point McCartney Shop   High   1429 Ketchikan   AT&T Alascom Ketchikan Toll Center   High   1429 Ketchikan   Barter Island DEW - Dump Area NW   Unranked   1370 Kaktovik   Barter Island DEW - Garage   High   1431 Ketchikan   Fire Cove Phoenix Log   Low   1431 Ketchikan   Ketchikan Police Station   Medium   1374 Kaktovik   Barter Island DEW - Old Landfill   High   1435 Ketchikan   Moth Bay Mine   Medium   1376 Kaktovik   Barter Island DEW - White Alice   High   1436 Ketchikan   Older Moth Bay Mine   Medium   1378 Kaktovik   Barter Island DEW - Polt Tanks   Low   1437 Ketchikan   Older Moth Bay Mine   Medium   1378 Kaktovik   Barter Island DEW - Polt Tanks   Low   1436 Ketchikan   USCG Ketchikan Firing Range   Unranked   1378 Kaktovik   Barter Island DEW - Polt Tanks   Low   1437 Ketchikan   USCG Ketchikan Firing Range   Unranked   1378 Kaktovik   Bar			3					
1357 Juneau   Residence - 517 4th Street HHOT   High   1358 Juneau   Residence - Misty Lane HHOT   High   1418   Kenai   UNOCAL Ammonia Plant   Low   1369 Juneau   Residence - W 7th Street   High   1418   Kenai   UNOCAL Chemical - Sulfinol Spill   Low   1360 Juneau   Shepherd of the Valley Church HOT   High   1419   Kenai   UNOCAL Chemical - Sulfinol Spill   Low   1361 Juneau   Thane Bunker Fuel Tanks   Low   1421   Kenai   UNOCAL Chemical Plant - drain   Low   1362 Juneau   Unocal - #5785 - Airport Union   Medium   1422   Kenai   Wards Cove Packing   Medium   1363 Juneau   USFS Duck Creek Administration   High   1423   Kenai   Wildwood AFS High Frequency Facility   Low   1364 Juneau   USFS Juneau Ranger District Warehouse   Low   1424   Kenai   Wildwood AFS Landfill Area   Medium   1365   Kake   Robert Plant   Unranked   1425   Kenai   Wildwood AFS Rifle & Firing Ranges   Low   1366   Kake   Point McCartney Logging Camp   High   1426   Ketchikan   ADOT&FF DPS Ketchikan Shop   Medium   1368   Kake   Point McCartney Shop   High   1428   Ketchikan   ADOT&FF DPS Ketchikan Shop   Medium   1370   Kaktovik   Barter Island DEW - Dump Area NW   Unranked   1430   Ketchikan   Beaver Falls Mine   High   1431   Ketchikan   Eaver Falls Mine   High   1432   Ketchikan   Ketchikan   Galder Mine Facility   Unranked   1431   Ketchikan   Ketchikan   General Hospital   High   1432   Ketchikan   Ketchikan   Moth Bay Mine   Medium   1374   Kaktovik   Barter Island DEW - Heated Storage   High   1432   Ketchikan   Ketchikan   Moth Bay Mine   Medium   1374   Kaktovik   Barter Island DEW - White Alice   High   1436   Ketchikan   South Tongass Service Station   High   1437   Kaktovik   Barter Island LRRS Hangar   High   1436   Ketchikan   USCG Ketchikan   USCG Ketchikan   High   1437   Ketchikan   USCG Ketchikan   USCG Ketchikan   USCG Ketchikan   Unranked   1439   Ketchikan   USCG Ketchikan   USCG Ketchikan   High   Unranked   1439   Ketchikan   USCG Ketchikan   USCG Ketchikan   USCG Ketchikan   USCG Ketchikan   USCG Ketchikan   USCG							1	
1358 Juneau   Residence - Misty Lane HHOT   High   1359 Juneau   Residence - W 7th Street   High   1418 Kenai   UNOCAL Chemical - Sulfinol Spill   Low   1360 Juneau   Shepherd of the Valley Church HOT   High   1420 Kenai   UNOCAL Chemical Plant - drain   Low   1361 Juneau   Thane Bunker Fuel Tanks   Low   1421 Kenai   Wards Cove Packing   Medium   1363 Juneau   Unocal - #5785 - Airport Union   Medium   1422 Kenai   Wards Cove Packing   Medium   1363 Juneau   USFS Duck Creek Administration   High   1423 Kenai   Wildwood AFS High Frequency Facility   Low   1424 Kenai   Wildwood AFS Landfill Area   Medium   1366 Kake   Kake Power Plant   Unranked   1425 Kenai   Wildwood AFS Rifle & Fring Ranges   Low   1426 Kenai   Wildwood AFS Rifle & Fring Ranges   Low   1366 Kake   Point McCartney Logging Camp   High   1427 Ketchikan   ADOT&PF DPS Ketchikan Shop   Medium   1368 Kake   Point McCartney Shop   High   1428 Ketchikan   ADOTPF- Main Shop Ketchikan   Medium   1369 Kake   Portage Bay LTF and Camp   High   1428 Ketchikan   AT&T Alascom Ketchikan Toll Center   High   1429 Ketchikan   Barter Island DEW - Garage   High   1430 Ketchikan   Galder Mine Facility   Unranked   1371 Kaktovik   Barter Island DEW - Garage   High   1431 Ketchikan   Ketchikan   General Hospital   High   1432 Ketchikan   Ketchikan   Ketchikan   General Hospital   High   1433 Ketchikan   Ketchikan   Moth Bay Mine   Medium   1374 Kaktovik   Barter Island DEW - POL Tanks   Low   1434 Ketchikan   South Tongass Service Station   High   1437 Kaktovik   Barter Island DEW - White Alice   High   1438 Ketchikan   South Tongass Service Station   High   1437 Ketchikan   USCG Ketchikan Gineral Hospital   High   1438 Ketchikan   USCG Ketchikan Gineral Hospital   High   1439 Ketc								
1359 Juneau   Residence - W 7th Street   High   1419 Kenai   UNOCAL Chemical - Sulfinol Spill   Low   1360 Juneau   Shepherd of the Valley Church HOT   High   1420 Kenai   UNOCAL Chemical Plant - drain   Low   1421 Kenai   UNOCAL Chemical Plant - drain   Low   1422 Kenai   UNOCAL Chemical Plant - drain   Low   1422 Kenai   UNOCAL Chemical Plant - drain   Low   1421 Kenai   UNOCAL Chemical Plant - drain   Low   1422 Kenai   UNOCAL Chemical Plant - drain   Low   1422 Kenai   UNOCAL Chemical Plant - drain   Low   1421 Kenai   UNOCAL Chemical Plant - drain   Low   1422 Kenai   UNOCAL Chemical Plant - drain   Low   1424 Kenai   UNOCAL Chemical Plant - drain   Low   1425 Kenai   UNOCAL Chenical Plant - drain   Low								
1360   Juneau   Shepherd of the Valley Church HOT   High   1420   Kenai   UNOCAL Chemical Plant - drain   Low   1361   Juneau   Thane Bunker Fuel Tanks   Low   1421   Kenai   Waller Street Drums   Low   1421   Kenai   Waller Street Drums   Low   1422   Kenai   Waller Street Drums   Low   1423   Manager District Warehouse   Low   1424   Kenai   Wildwood AFS High Frequency Facility   Low   1364   Juneau   USFS Duck Creek Administration   High   1423   Kenai   Wildwood AFS High Frequency Facility   Low   1424   Kenai   Wildwood AFS Landfill Area   Medium   1365   Kake   Kake Power Plant   Unranked   1425   Kenai   Wildwood AFS Landfill Area   Medium   1366   Kake   Kake Power Plant   Unranked   1425   Kenai   Wildwood AFS Rifle & Firing Ranges   Low   1426   Ketchikan   ADOT&PF DPS Ketchikan Shop   Medium   1368   Kake   Point McCartney Logging Camp   High   1426   Ketchikan   ADOT&PF DPS Ketchikan   Medium   1369   Kake   Portage Bay LTF and Camp   High   1429   Ketchikan   AT&T Alascom Ketchikan Toll Center   High   1430   Ketchikan   Beaver Falls Mine   High   1431   Ketchikan   Beaver Falls Mine   High   1431   Ketchikan   Fire Cove Phoenix Log   Low   Low   1376   Kaktovik   Barter Island DEW - Old Landfill   High   1432   Ketchikan   Ketchikan   Moth Bay Mine   Medium   1374   Kaktovik   Barter Island DEW - POL Tanks   Low   1434   Ketchikan   Noth Bay Mine   Medium   1375   Kaktovik   Barter Island DEW - White Alice   High   1435   Ketchikan   Noth Bay Mine   Medium   1376   Kaktovik   Barter Island LRRS Hangar   High   1436   Ketchikan   South Tongass Service Station   High   1437   Ketchikan   South Tongass Service Station   High   1437   Ketchikan   South Tongass Service Station   High   1438   Ketchikan   USCG Ketchikan Base   High   1439   Ketchikan   USCG Ketchikan Officer's Quarters   High   1439   Ketchikan   USCG								
1361 Juneau   Thane Bunker Fuel Tanks								
1362 Juneau	_							
1363 Juneau   USFS Duck Creek Administration   High   1423 Kenai   Wildwood AFS High Frequency Facility   Low   1364 Juneau   USFS Juneau Ranger District Warehouse   Low   1424 Kenai   Wildwood AFS Landfill Area   Medium   1365 Kake   Kake Power Plant   Unranked   1425 Kenai   Wildwood AFS Rifle & Firing Ranges   Low   1426 Ketchikan   ADOT&PF DPS Ketchikan Shop   Medium   1367 Kake   Point McCartney Logging Camp   High   1427 Ketchikan   ADOT&PF DPS Ketchikan Shop   Medium   1368 Kake   Point McCartney Shop   High   1428 Ketchikan   ADOT*PF Main Shop Ketchikan   Medium   1428 Ketchikan   ADOT*PF DPS Ketchikan   Medium   1428 Ketchikan   Metalum   1428 Ketchikan   Medium   1428 Ketchikan   Metalum   Medium   1430 Ketchikan   Metalum   1430 Ketchikan   Metalum   Medium   1430 Ketchikan   Metalum   1430 Ketchikan   Metalu								
1364 Juneau   USFS Juneau Ranger District Warehouse   Low   1424   Kenai   Wildwood AFS Landfill Area   Medium   1365   Kake   Kake Power Plant   Unranked   1425   Kenai   Wildwood AFS Rifle & Firing Ranges   Low   1366   Kake   Kake Tribal Logging Truck Shop   High   1426   Ketchikan   ADOT&PF DPS Ketchikan Shop   Medium   1367   Kake   Point McCartney Logging Camp   High   1427   Ketchikan   ADOTPF- Main Shop Ketchikan   Medium   1368   Kake   Point McCartney Shop   High   1428   Ketchikan   AT&T Alascom Ketchikan Toll Center   High   1429   Ketchikan   Beaver Falls Mine   High   1429   Ketchikan   Beaver Falls Mine   High   1429   Ketchikan   Beaver Falls Mine   High   1429   Ketchikan   Calder Mine Facility   Unranked   1370   Kaktovik   Barter Island DEW - Dump Area NW   Unranked   1430   Ketchikan   Fire Cove Phoenix Log   Low   1372   Kaktovik   Barter Island DEW - Heated Storage   High   1431   Ketchikan   Ketchikan General Hospital   High   1373   Kaktovik   Barter Island DEW - Old Landfill   High   1432   Ketchikan   Ketchikan Police Station   Medium   1374   Kaktovik   Barter Island DEW - POL Tanks   Low   1434   Ketchikan   Moth Bay Mine   Medium   1375   Kaktovik   Barter Island DEW - White Alice   High   1435   Ketchikan   Noth Bay Mine   Medium   1376   Kaktovik   Barter Island LRRS Hangar   High   1436   Ketchikan   USCG Ketchikan Base   High   1378   Kaktovik   Barter Island LRRS Refueling Area   Low   1437   Ketchikan   USCG Ketchikan Firing Range   Unranked   1379   Kaktovik   Collinson Point / DERP   Medium   1439   Ketchikan   USCG Ketchikan Officer's Quarters   High   1439   Ketchikan   USCG Ketchikan Officer's Quarters	_		·					
1365 Kake   Kake Power Plant   Unranked   1425 Kenai   Wildwood AFS Rifle & Firing Ranges   Low   1366 Kake   Kake Tribal Logging Truck Shop   High   1426 Ketchikan   ADOT&PF DPS Ketchikan Shop   Medium   1367 Kake   Point McCartney Logging Camp   High   1427 Ketchikan   ADOTPF- Main Shop Ketchikan   Medium   1368 Kake   Point McCartney Shop   High   1428 Ketchikan   AT&T Alascom Ketchikan Toll Center   High   1369 Kake   Portage Bay LTF and Camp   High   1429 Ketchikan   Beaver Falls Mine   High   1370 Kaktovik   Barter Island DEW - Dump Area NW   Unranked   1430 Ketchikan   Calder Mine Facility   Unranked   1371 Kaktovik   Barter Island DEW - Garage   High   1431 Ketchikan   Fire Cove Phoenix Log   Low   1372 Kaktovik   Barter Island DEW - Old Landfill   High   1433 Ketchikan   Ketchikan General Hospital   High   1437 Kaktovik   Barter Island DEW - POL Tanks   Low   1434 Ketchikan   Moth Bay Mine   Medium   1375 Kaktovik   Barter Island DEW - White Alice   High   1435 Ketchikan   Petro Marine Ketchikan   Medium   Medium   1376 Kaktovik   Barter Island LRRS Hangar   High   1436 Ketchikan   South Tongass Service Station   High   1378 Kaktovik   Barter Island LRRS Refueling Area   Low   1437 Ketchikan   USCG Ketchikan Firing Range   Unranked   1379 Kaktovik   Collinson Point / DERP   Medium   1439 Ketchikan   USCG Ketchikan Officer's Quarters   High   1430 Ketchikan   USCG Ketchikan Officer's Quarters   High   1439 Ketchikan   USCG Ketchikan Officer's Quarters   High   1430 Ketchi								
1366   Kake   Kake Tribal Logging Truck Shop   High   1426   Ketchikan   ADOT&PF DPS Ketchikan Shop   Medium   1367   Kake   Point McCartney Logging Camp   High   1427   Ketchikan   ADOTPF-Main Shop Ketchikan   Medium   1368   Kake   Point McCartney Shop   High   1428   Ketchikan   AT&T Alascom Ketchikan Toll Center   High   1369   Kake   Portage Bay LTF and Camp   High   1429   Ketchikan   Beaver Falls Mine   High   1430   Ketchikan   Beaver Falls Mine   High   1431   Ketchikan   Calder Mine Facility   Unranked   1371   Kaktovik   Barter Island DEW - Garage   High   1431   Ketchikan   Fire Cove Phoenix Log   Low   1372   Kaktovik   Barter Island DEW - Heated Storage   High   1432   Ketchikan   Ketchikan General Hospital   High   1433   Ketchikan   Ketchikan Police Station   Medium   1374   Kaktovik   Barter Island DEW - POL Tanks   Low   1434   Ketchikan   Moth Bay Mine   Medium   1375   Kaktovik   Barter Island DEW - White Alice   High   1435   Ketchikan   Petro Marine Ketchikan   Low   1376   Kaktovik   Barter Island LRRS Hangar   High   1436   Ketchikan   South Tongass Service Station   High   1437   Kaktovik   Barter Island LRRS Refueling Area   Low   1438   Ketchikan   USCG Ketchikan Firing Range   Unranked   1379   Kaktovik   Collinson Point / DERP   Medium   1439   Ketchikan   USCG Ketchikan Officer's Quarters   High   USCG Ketchikan Officer's Quarters   High   USCG Ketchikan Officer's Quarter								
1367   Kake   Point McCartney Logging Camp   High   1427   Ketchikan   ADOTPF-Main Shop Ketchikan   Medium   1368   Kake   Point McCartney Shop   High   1428   Ketchikan   AT&T Alascom Ketchikan Toll Center   High   1369   Kake   Portage Bay LTF and Camp   High   1429   Ketchikan   Beaver Falls Mine   High   1430   Ketchikan   Calder Mine Facility   Unranked   1371   Kaktovik   Barter Island DEW - Dump Area NW   Unranked   1431   Ketchikan   Calder Mine Facility   Unranked   1371   Kaktovik   Barter Island DEW - Heated Storage   High   1432   Ketchikan   Ketchikan   Fire Cove Phoenix Log   Low   L								
1368   Kake   Point McCartney Shop   High   1428   Ketchikan   AT&T Alascom Ketchikan Toll Center   High   1439   Kake   Portage Bay LTF and Camp   High   1429   Ketchikan   Beaver Falls Mine   High   1430   Kaktovik   Barter Island DEW - Dump Area NW   Unranked   1430   Ketchikan   Calder Mine Facility   Unranked   1431   Ketchikan   Fire Cove Phoenix Log   Low   1431   Kaktovik   Barter Island DEW - Heated Storage   High   1432   Ketchikan   Ketchikan General Hospital   High   1433   Kaktovik   Barter Island DEW - Old Landfill   High   1433   Ketchikan   Ketchikan Police Station   Medium   1374   Kaktovik   Barter Island DEW - POL Tanks   Low   1434   Ketchikan   Moth Bay Mine   Medium   1375   Kaktovik   Barter Island DEW - White Alice   High   1435   Ketchikan   Petro Marine Ketchikan   Low   1376   Kaktovik   Barter Island LRRS Hangar   High   1436   Ketchikan   South Tongass Service Station   High   1377   Kaktovik   Barter Island LRRS Refueling Area   Low   1438   Ketchikan   USCG Ketchikan Firing Range   Unranked   1379   Kaktovik   Collinson Point / DERP   Medium   1439   Ketchikan   USCG Ketchikan Officer's Quarters   High   USCG Ketchikan   USCG Ketchi								
1370KaktovikBarter Island DEW - Dump Area NWUnranked1371KaktovikBarter Island DEW - GarageHigh1431KetchikanFire Cove Phoenix LogLow1372KaktovikBarter Island DEW - Heated StorageHigh1432KetchikanKetchikan General HospitalHigh1373KaktovikBarter Island DEW - Old LandfillHigh1433KetchikanKetchikan Police StationMedium1374KaktovikBarter Island DEW - POL TanksLow1434KetchikanMoth Bay MineMedium1375KaktovikBarter Island DEW - White AliceHigh1435KetchikanPetro Marine KetchikanLow1376KaktovikBarter Island LRRS HangarHigh1436KetchikanSouth Tongass Service StationHigh1377KaktovikBarter Island LRRS Refueling AreaLow1437KetchikanUSCG Ketchikan BaseHigh1378KaktovikBrownlow Point / DERPLow1438KetchikanUSCG Ketchikan Officer's QuartersHigh1379KaktovikCollinson Point / DERPMedium1439KetchikanUSCG Ketchikan Officer's QuartersHigh			3 66 6 1					
1370KaktovikBarter Island DEW - Dump Area NWUnranked1371KaktovikBarter Island DEW - GarageHigh1431KetchikanFire Cove Phoenix LogLow1372KaktovikBarter Island DEW - Heated StorageHigh1432KetchikanKetchikan General HospitalHigh1373KaktovikBarter Island DEW - Old LandfillHigh1433KetchikanKetchikan Police StationMedium1374KaktovikBarter Island DEW - POL TanksLow1434KetchikanMoth Bay MineMedium1375KaktovikBarter Island DEW - White AliceHigh1435KetchikanPetro Marine KetchikanLow1376KaktovikBarter Island LRRS HangarHigh1436KetchikanSouth Tongass Service StationHigh1377KaktovikBarter Island LRRS Refueling AreaLow1437KetchikanUSCG Ketchikan BaseHigh1378KaktovikBrownlow Point / DERPLow1438KetchikanUSCG Ketchikan Officer's QuartersHigh1379KaktovikCollinson Point / DERPMedium1439KetchikanUSCG Ketchikan Officer's QuartersHigh	1369	Kake	Portage Bay LTF and Camp	High	1429	Ketchikan	Beaver Falls Mine	High
1371KaktovikBarter Island DEW - GarageHigh1431KetchikanFire Cove Phoenix LogLow1372KaktovikBarter Island DEW - Heated StorageHigh1432KetchikanKetchikan General HospitalHigh1373KaktovikBarter Island DEW - Old LandfillHigh1433KetchikanKetchikan Police StationMedium1374KaktovikBarter Island DEW - POL TanksLow1434KetchikanMoth Bay MineMedium1375KaktovikBarter Island DEW - White AliceHigh1435KetchikanPetro Marine KetchikanLow1376KaktovikBarter Island LRRS HangarHigh1436KetchikanSouth Tongass Service StationHigh1377KaktovikBarter Island LRRS Refueling AreaLow1437KetchikanUSCG Ketchikan BaseHigh1378KaktovikBrownlow Point / DERPLow1438KetchikanUSCG Ketchikan Firing RangeUnranked1379KaktovikCollinson Point / DERPMedium1439KetchikanUSCG Ketchikan Officer's QuartersHigh			Barter Island DEW - Dump Area NW	Unranked	1430	Ketchikan	Calder Mine Facility	Unranked
1373KaktovikBarter Island DEW - Old LandfillHigh1433KetchikanKetchikan Police StationMedium1374KaktovikBarter Island DEW - POL TanksLow1434KetchikanMoth Bay MineMedium1375KaktovikBarter Island DEW - White AliceHigh1435KetchikanPetro Marine KetchikanLow1376KaktovikBarter Island LRRS HangarHigh1436KetchikanSouth Tongass Service StationHigh1377KaktovikBarter Island LRRS Refueling AreaLow1437KetchikanUSCG Ketchikan BaseHigh1378KaktovikBrownlow Point / DERPLow1438KetchikanUSCG Ketchikan Firing RangeUnranked1379KaktovikCollinson Point / DERPMedium1439KetchikanUSCG Ketchikan Officer's QuartersHigh	1371	Kaktovik	Barter Island DEW - Garage	High	1431	Ketchikan	Fire Cove Phoenix Log	Low
1373KaktovikBarter Island DEW - Old LandfillHigh1433KetchikanKetchikan Police StationMedium1374KaktovikBarter Island DEW - POL TanksLow1434KetchikanMoth Bay MineMedium1375KaktovikBarter Island DEW - White AliceHigh1435KetchikanPetro Marine KetchikanLow1376KaktovikBarter Island LRRS HangarHigh1436KetchikanSouth Tongass Service StationHigh1377KaktovikBarter Island LRRS Refueling AreaLow1437KetchikanUSCG Ketchikan BaseHigh1378KaktovikBrownlow Point / DERPLow1438KetchikanUSCG Ketchikan Firing RangeUnranked1379KaktovikCollinson Point / DERPMedium1439KetchikanUSCG Ketchikan Officer's QuartersHigh	1372	Kaktovik	Barter Island DEW - Heated Storage	High	1432	Ketchikan	Ketchikan General Hospital	High
1375KaktovikBarter Island DEW - White AliceHigh1435KetchikanPetro Marine KetchikanLow1376KaktovikBarter Island LRRS HangarHigh1436KetchikanSouth Tongass Service StationHigh1377KaktovikBarter Island LRRS Refueling AreaLow1437KetchikanUSCG Ketchikan BaseHigh1378KaktovikBrownlow Point / DERPLow1438KetchikanUSCG Ketchikan Firing RangeUnranked1379KaktovikCollinson Point / DERPMedium1439KetchikanUSCG Ketchikan Officer's QuartersHigh	1373	Kaktovik		High				Medium
1376KaktovikBarter Island LRRS HangarHigh1436KetchikanSouth Tongass Service StationHigh1377KaktovikBarter Island LRRS Refueling AreaLow1437KetchikanUSCG Ketchikan BaseHigh1378KaktovikBrownlow Point / DERPLow1438KetchikanUSCG Ketchikan Firing RangeUnranked1379KaktovikCollinson Point / DERPMedium1439KetchikanUSCG Ketchikan Officer's QuartersHigh			Barter Island DEW - POL Tanks	Low				Medium
1376KaktovikBarter Island LRRS HangarHigh1436KetchikanSouth Tongass Service StationHigh1377KaktovikBarter Island LRRS Refueling AreaLow1437KetchikanUSCG Ketchikan BaseHigh1378KaktovikBrownlow Point / DERPLow1438KetchikanUSCG Ketchikan Firing RangeUnranked1379KaktovikCollinson Point / DERPMedium1439KetchikanUSCG Ketchikan Officer's QuartersHigh	1375	Kaktovik	Barter Island DEW - White Alice	High	1435	Ketchikan		Low
1378 KaktovikBrownlow Point / DERPLow1438 KetchikanUSCG Ketchikan Firing RangeUnranked1379 KaktovikCollinson Point / DERPMedium1439 KetchikanUSCG Ketchikan Officer's QuartersHigh				High				High
1378 Kaktovik     Brownlow Point / DERP     Low     1438 Ketchikan     USCG Ketchikan Firing Range     Unranked       1379 Kaktovik     Collinson Point / DERP     Medium     1439 Ketchikan     USCG Ketchikan Officer's Quarters     High	1377	Kaktovik	Barter Island LRRS Refueling Area	Low	1437	Ketchikan	USCG Ketchikan Base	High
	1378	Kaktovik	Brownlow Point / DERP	Low			USCG Ketchikan Firing Range	Unranked
1380   Kaktovik   Lake Peters Camp/DERP/Franklin Mts.   Low   1440   Ketchikan   USCG Lincoln Island Light Station   Medium				Medium			`	
	1380	Kaktovik	Lake Peters Camp/DERP/Franklin Mts.	Low	1440	Ketchikan	USCG Lincoln Island Light Station	Medium

Ketchikan 1441 1442 Ketchikan 1443 Ketchikan 1444 Ketchikan 1445 Ketchikan 1446 Ketchikan 1447 Ketchikan 1448 Ketchikan 1449 Ketchikan	USCG Point Higgins Firing Range  USCG Point Higgins Radio Station  USCG Shoal Cove Loran C Station	High	<b>No.</b> 1501	King Salmon	King Salmon AS Lake Camp Veh. Maint SS04	Priority Low
1442 Ketchikan 1443 Ketchikan 1444 Ketchikan 1445 Ketchikan 1446 Ketchikan 1447 Ketchikan 1448 Ketchikan			1501			2011
1443 Ketchikan 1444 Ketchikan 1445 Ketchikan 1446 Ketchikan 1447 Ketchikan 1448 Ketchikan			1301			
1444 Ketchikan 1445 Ketchikan 1446 Ketchikan 1447 Ketchikan 1448 Ketchikan	USCG Shoal Cove Loran C Station	Medium		King Salmon	King Salmon AS Lake Camp Wetld SS06	Medium
1445 Ketchikan 1446 Ketchikan 1447 Ketchikan 1448 Ketchikan		Low		King Salmon	King Salmon AS OT027 GW Zone 1	Low
1446 Ketchikan 1447 Ketchikan 1448 Ketchikan	USCG Tree Point Light Station	Medium		King Salmon	King Salmon AS OT028 GW Zone 2	High
1447 Ketchikan 1448 Ketchikan	USFS Fire Cove Quarry	High		King Salmon	King Salmon AS OT029 GW Zone 3	Low
1448 Ketchikan	USFS Mahoney Zinc Mine	High		King Salmon	King Salmon AS OT030 GW Zone 4	High
	USFS Sealevel Mine	High		King Salmon	King Salmon AS OT031 GW Zone 5	High
	USFS Shoal Cove Log Transfer Fac.	Low		King Salmon	King Salmon AS OT032 GW Zone 6	Unranked
	Water Street Right-of-Way	Unranked		King Salmon	King Salmon AS OT033 GW Zone 7	Medium
1450 Ketchikan	Yellow-Sourdough Taxi	Low High		King Salmon King Salmon	King Salmon Combat Alert Cell	Low Unranked
1451 Kiana 1452 Kiana	City of Kiana Former Tank Farm Kiana AVEC Former Tank Farm	High		King Salmon King Salmon	King Salmon MWR Marina (Bldg. 400)  Kukak Bay Refueling Site - Katmai	Low
1453 Kiana	Kiana Elementary School (Tank Farm)	High		King Salmon	MarkAir - King Salmon	Medium
1454 Kiana	Kiana High School (Tank Farm)	High		King Salmon	NPS Brooks Camp	Medium
1455 Kiana	Kiana Trading Post (Retail Fuel Tanks)	High		King Salmon	NPS Katmai National Park - Brooks Camp	Low
1456 King Cove	Caton Island	Low		King Salmon	NPS Katmai National Park HQ	Low
1457 King Salmo		Low		King Salmon	NPS Katmai National Park Pfaff Claim	Medium
1458 King Salmo		Low		King Salmon	Orphan Drums	Unranked
1459 King Salmo		Unranked		King Salmon	Trident Seafoods - King Salmon	High
1460 King Salmo		Medium		King Salmon	USFWS Becharof NWR Is Bay Barrel Cache	Low
1461 King Salmo	n FAA - King Salmon	Low		King Salmon	USFWS Becharof NWR King Salmon Fac	High
1462 King Salmo	n FAA King Salmon	Low		King Salmon	USFWS Becharof NWR King Salmon Fac	Low
1463 King Salmo	n FAA King Salmon Warehouse	Low	1523	Kipnuk	AKARNG Kipnuk FSA	High
1464 King Salmo		High		Kivalina	AKARNG Kivalina FSA	Low
1465 King Salmo		Medium		Kivalina	Red Dog Mine	High
1466 King Salmo		Low		Klawock	Crab Creek Drum Site	Low
1467 King Salmo		Low		Klawock	Klawock Delta Fuel	High
1468 King Salmo		Low		Klawock	Klawock Fuels Tank Farm	Low
1469 King Salmo		Low		Klawock	Klawock Heenya Cannery Tank Farm	Low
1470 King Salmo		Medium Low		Klawock Klawock	Klawock Sawmill Phoenix Truck Shop	Unranked High
1471 King Salmo		Low		Klawock	Shaan-Seet (KIDCO) Sort Yard	Low
1472 King Salmo		Low		Kobuk	ADOT&PF SREB - Kobuk	Unranked
1474 King Salmo		Medium		Kobuk	City of Kobuk Former Fuel Tank Farm	Low
1475 King Salmo		Low		Kodiak	ADOT&PF Kodiak Airport Apron Drums	Medium
1476 King Salmo		Low		Kodiak	AT&T Alascom Kodiak Earth Station 1	Low
1477 King Salmo		Medium		Kodiak	Bang Residence	High
1478 King Salmo		Medium		Kodiak	Bayside Gas	High
1479 King Salmo		Low	1539	Kodiak	Danger Bay Log Camp	High
1480 King Salmo		Low	1540	Kodiak	FAA - Woody Island Navigational Facility	Low
1481 King Salmo		Medium		Kodiak	FAA Kodiak Airport	Unranked
1482 King Salmo		Low		Kodiak	FAA Kodiak Tower	Unranked
1483 King Salmo		Medium		Kodiak	FAA Woody Island	Low
1484 King Salmo		High		Kodiak	Ft Abercrombie	Low
1485 King Salmo		Low		Kodiak	Ken Hatfield Residence	Low
1486 King Salmo		Low		Kodiak	Kodiak - Bell's Flats	Low
1487 King Salmo	· · ·	Low		Kodiak	Kodiak - Bruhn Point Landfill Kodiak - Burma Road FUDS/MMRP	Low
1488 King Salmo		Low		Kodiak Kodiak		High
1490 King Salmo		High High		Kodiak	Kodiak - Buskin Beach Kodiak - Buskin Beach Asphalt DA	Medium Low
1491 King Salmo		Low		Kodiak	Kodiak - Long Island (Ft. Tidball)	Low
1492 King Salmo	8	Low		Kodiak	Kodiak Council on Alcoholism	Low
1493 King Salmo		High		Kodiak	Kodiak Fire Department Facility	High
1494 King Salmo		Low		Kodiak	Kodiak High School HHOT	Unranked
1495 King Salmo	ž į	Unranked		Kodiak	Kodiak Island Borough Building	High
1496 King Salmo		Unranked		Kodiak	Last Chance Gas	High
1497 King Salmo		Low		Kodiak	Residence - Zentner Street HHOT	High
1498 King Salmo		Medium		Kodiak	Union Tire and Brake-Kodiak	High
		Medium		Kodiak	USCG - Navy Landfill/Red Lk. Site 2	Unranked
1499 King Salmo				Kodiak	USCG Airport Staging Area	Medium

No.	Location	Site Name	Priority	No.	Location	Site Name	Priority
1561	Kodiak	USCG Aviation Hill Bldg 01, Area F	Low	1621	Koyuk	Granite Mountain AFS AOC13	High
1562	Kodiak	USCG Aviation Hill Bldg 02, Area G	Low	1622	Koyuk	Granite Mountain AFS AOC15	High
1563	Kodiak	USCG Aviation Hill Bldg 03, Area D	Low	1623	Koyuk	Granite Mountain AFS DP009	Medium
1564	Kodiak	USCG Aviation Hill Bldg 15, Area A	Low	1624	Koyuk	Granite Mountain AFS DP010	Medium
1565	Kodiak	USCG Aviation Hill Bldg 17, Area M	Low	1625	Koyuk	Granite Mountain AFS LF02	Medium
1566	Kodiak	USCG Aviation Hill Bldg 18, Area L	Low	1626	Koyuk	Granite Mountain AFS OT01	High
	Kodiak	USCG Aviation Hill Bldg 19, Area K	Low		Koyuk	Granite Mountain AFS SS003	Medium
1568	Kodiak	USCG Aviation Hill Bldg 20, Area E	Low		Koyuk	Granite Mountain AFS SS004	Medium
	Kodiak	USCG Aviation Hill Bldg 21, AreaB&C	Low		Koyuk	Granite Mountain AFS SS005	Medium
1570	Kodiak	USCG Aviation Hill Bldg 85, Area H	Low		Koyuk	Granite Mountain AFS SS006	Medium
	Kodiak	USCG Aviation Hill Bldg 86, Area I	Low		Koyuk	Granite Mountain AFS SS007	Medium
	Kodiak	USCG Aviation Hill Bldg 87, Area J	Low		Koyuk	Granite Mountain AFS WP008	Low
	Kodiak	USCG Building 24 Steam Plant	Unranked		Koyuk	Koyuk Fuel Farm	High
	Kodiak	USCG Drury Gulch, Site 18	Unranked		Koyukuk	ADOT&PF SREB - Koyukuk	Low
	Kodiak	USCG Kodiak Bunker 150	Low		Koyukuk	City of Koyukuk Generator Day Tank	High
	Kodiak	USCG Kodiak Fire Tr Z28-29 Site 5	Unranked		Koyukuk	Koyukuk Elementary School	Low
	Kodiak	USCG Kodiak Narrow Cape Loran Station	Medium		Kwethluk	AKARNG Kwethluk FSA	High
	Kodiak	USCG Kodiak Pumphouse OWS/ ID N11T	Low		Kwigillingok	AKARNG Kwigillingok FSA	High
	Kodiak	USCG Kodiak Site #4, Army Diesel UST"S	Unranked		Kwigillingok	Former BIA School (Kwigillingok)	Medium
	Kodiak	USCG Kodiak Site #9, AvGas Tank Farm	Low		Kwigillingok	Kwigillingok Kwig Incorporated	High
	Kodiak	USCG Kodiak Site 03 Laundry	Unranked	1641		Kwigillingok Pipeline Spill	High
	Kodiak	USCG Kodiak Site 06B Nyman Penin FF	Medium	1642		FAA Lake Minchumina	Unranked
	Kodiak	USCG Kodiak Site 07A Barrel Stor. 1	Unranked	1643		FAA Lake Minchumina Drums	Unranked
	Kodiak	USCG Kodiak Site 09 Avgas Tank Farm	Low		Lake Minchumina Manley Hot Spgs	FAA Lake Minchumina Landspread	Unranked
	Kodiak Kodiak	USCG Kodiak Site 10 Air Station	Unranked Unranked		Manley Hot Spgs	Manley Hot Springs Asbestos Bus Manley Hot Springs Gravel Pit	High
	Kodiak	USCG Kodiak Site 11 Paint Storage USCG Kodiak Site 12 Drum Disposal	Unranked		Manley Hot Spgs	Manley Hot Springs Graver Pit  Manley Hot Springs Resort	High High
	Kodiak	USCG Kodiak Site 12 Dittili Disposal	Low		Marshall	Marshall Fish Process Plant	Low
	Kodiak	USCG Kodiak Site 23 Old Power Plant	High		Marshall	Marshall Hunter Store	Low
	Kodiak	USCG Kodiak Site 25 Old Tower Flain	Unranked		Marshall	Marshall Tank Farm	Low
	Kodiak	USCG Kodiak Site 33 Empty Container	Unranked		McGrath	ADOT&PF McGrath Airport	Low
	Kodiak	USCG Kodiak Site 36 Firing Range	Low		McGrath	ADOTPF - McGrath Airport Maint Station	Unranked
	Kodiak	USCG Kodiak Upper Government Hill	Low		McGrath	City of McGrath Water Treat. Plant	Medium
	Kodiak	USCG MA6 DOT Building A-711	Medium		McGrath	FAA - McGrath Air Sp Bldg 406 UST F	Unranked
1595	Kodiak	USCG-Kodiak Site #6A, Mogas Tanks	Unranked	1655	McGrath	FAA - McGrath Bldg 305	Unranked
1596	Kodiak	Woody Island Naval Reserve	Low		McGrath	FAA Farewell Station	High
	Kongiganak	Kongiganak School Tank Farm #1	Low		McGrath	FAA McGrath Building 200	Unranked
	Kongiganak	Kongiganak School Tank Farm #2	High	1658	McGrath	FAA McGrath Building 604	Unranked
	Kotlik	AKARNG Kotlik FSA	High		McGrath	FAA McGrath Former Tank Farm	Unranked
	Kotlik	Kotlik Electric Tank Farm	Low		McGrath	FAA McGrath FSS, Bldg. 406, UST F	Unranked
	Kotzebue	BLM Fire Service Dahl Creek	High		McGrath	FAA McGrath FSS, Former Bldg. 400	Unranked
	Kotzebue	Cape Krusenstern / DERP	Low		McGrath	FAA McGrath Hobby Shop Building 304	Unranked
	Kotzebue	Chevron Kotzebue Bulk Plant	High		McGrath	FAA McGrath Non-Directional Beacon	Unranked
	Kotzebue	City of Kotzebue	High		McGrath	FAA McGrath Old Powerhouse	Unranked
	Kotzebue	FAA Kotzebue Airport	Unranked		McGrath	FAA McGrath RCAG Site	Unranked
	Kotzebue	Hanson Trading Company UHOT	High		McGrath	FAA McGrath WS House Pipeline	Unranked
	Kotzebue	Kotzebue Airport - ADOTPF Maint Sta	Unranked		McGrath	GTE / B J's Fuel	High
	Kotzebue	Kotzebue Airport - Alaska Airlines	High		McGrath	Tatalina LRRS LF004 Landfill 2	Low
	Kotzebue	Kotzebue Airport - Crowley Marine Svcs Kotzebue Airport - MarkAir	Low		McGrath	Tatalina LRRS SS002 Spill/Leak 8	Unranked
	Kotzebue Kotzebue	Kotzebue Airport - WarkAii  Kotzebue Airport - Northwestern Aviation	High		McGrath McGrath	Tatalina LRRS SS003 Spill/Leaks 1-4 Tatalina LRRS SS008 WAA #4	Unranked Unranked
	Kotzebue	Kotzebue Airport - Northwestern Aviation  Kotzebue Airport Sewage Lagoon Drum	High High		McGrath	Tatalina LRRS SS008 WAA #4 Tatalina LRRS SS011 WAA#1	Medium
	Kotzebue	Kotzebue LRRS AOC 2 POL Line	Low		Metlakatla	USFS Ross-Adams Mine	High
	Kotzebue	Kotzebue Municipal Dump	Low		Minto	ADOT&PF Minto Airport Veh. Junkyard	High
	Kotzebue	Nullagvik Hotel - Kotzebue	Low		Minto	Alyeska PS 06 Fueling Area	High
	Kotzebue	Ray Vestal Estate Property	Low		Minto	Alyeska PS 06 Jet Shed	High
	Kotzebue	Residence - 1004 Otter Street	High		Minto	Alyeska PS 06 Leach Field /Fuel Is.	Medium
	Kotzebue	Residence - 112 South 2nd Avenue HHOT	High		Minto	Minto (AVEC) Facility	High
	Koyuk	Bear Creek Mining Claim	Unranked		Minto	Minto School	High
	Koyuk	Granite Mountain AFS	Unranked	1680	Moose Pass	ARRC Upper Trail Lake	Low
_		· · · · · · · · · · · · · · · · · · ·				•	

No.	Location	Site Name	Priority	No.	Location	Site Name	Priority
		Crown Point Lodge	Low		Nome	Nome City Dump	Unranked
	Moose Pass	Residence - 35061 Seward Highway HHOT	High		Nome	Nome Elementary School HOT	High
	Mtn Village	AKARNG Mountain Village FSA	High		Nome	Nome Field Site "R" /DERP/ Site 3 O	Unranked
	Mtn Village	Mountain Village Elementary School	High		Nome	Nome Prison Site "A" / DERP/ Site 4	Low
	Naknek	Bristol Bay Borough - Camai Clinic	Low	1745		Nome Tank Site "E" / DERP/ Site 6	High
1686		Delta Western Tank Farm - Naknek	High	1746	Nome	Novagold Barrel Dump	High
		Peninsula Automotive-Naknek	High		Nome	Q TRUCKING	High
	Napakiak	AKARNG Napakiak FSA	High		North Pole	ACOE - Chena Lakes Nike Site	Unranked
	Napaskiak	AKARNG Napaskiak FSA	High		North Pole	Chena Lakes Nike Site	Unranked
	Nenana	FAA Nenana Julius "H"	Medium		North Pole	Chevron - Badger Service	High
1691	Nenana	FAA Nenana Station (North)	Medium		North Pole	Cornwall Property HOT	High
		FAA Nenana Station (South)	High		North Pole	Doyon Properties Tax Lot 1524	High
		Nenana Truck Stop, Former	High		North Pole	Environmental Systems, Inc.	High
	Newtok	AKARNG Newtok FSA	Low		North Pole	Flint Hills Resources Refinery	Medium
	Nightmute	AKARNG Nightmute FSA	Low		North Pole	GVEA North Pole Power Plant	High
	Nikiski	Arness Septage	High		North Pole	Henson Subdivision (former Kiser's)	High
		Beaver Creek Lact Unit	Medium		North Pole	Holder Property	Unranked
	Nikiski	Chevron ASRC Pipeline	Medium		North Pole	Joy Drive Meth Lab	High
	Nikiski	Chevron USA Refinery-Nikiski	Medium		North Pole	K & K Recycling, Inc.	High
	Nikiski	Kenai Pipeline Co.	Medium		North Pole	Moose Creek General Store	High
	Nikiski	Kenai Pipeline Oily Water Sewer Sys	Medium		North Pole	Petro Star Refinery	High
	Nikiski	Marathon East Forelands Flare Pit	High		North Pole	Residence - 1554 Persinger Drive HHOT	High
	Nikiski	Middle Ground Shoals Onshore Fac.	Medium		North Pole	Residence - 2092 Jackson Street HHOT	High
	Nikiski	Phillips Petroleum LNG Plant-2002	High		North Pole	Residence - 2837 Horseshoe Way HHOT	High
	Nikiski	Rig Tenders Dock	Medium		North Pole	Residence - 3359 Lineman Avenue Drums	High
	Nikiski	Sleepers Trailer Court	Low		North Pole	Residence - 578 Canoro Road	High
	Nikiski	TBE Machine	Medium		North Pole	Res- 904 Les Rogers Turnaround HHOT	High
	Nikiski	Tesoro KPL Bernice Creek Plume	Medium		North Pole	Residence - Circle Loop Road HHOT	Low
	Nikiski	Tesoro KPL Facility - 1999	Medium		North Pole	Residence - Erin Drive HHOT	High
	Nikiski	Tesoro KPL Middle Ground Shoal Fac	Medium	1771	North Pole	Residence - Manley Street HHOT	High
	Nikiski Nikiski	UNOCAL Chemical Diesel Spill	Low			Riverview Quick Stop	High
	Nikolski	UNOCAL/Agrium Ammonia Urea Plant Nikolski AST Farms	Medium Medium	1772	North Pole North Pole	Sani-Klean Service Station, (SKS Texaco) Sourdough Fuel Beaverbrook Mall	Medium High
	Nikolski	Nikolski Powerhouse Drum Site	High		North Pole	Tesoro - Northstore #112	Medium
	Nikolski	Nikolski RRS AOC 07 (ST017)	Medium		North Pole	Tundra Tours Bus Barn	High
	Nikolski	Nikolski RRS AOC 08	Medium		North Pole	Vicki Lane Buried Drums	High
	Nikolski	Nikolski RRS AOC 09 aka TU019	Low	1777		Walsky Property	High
	Nikolski	Nikolski RRS OT-001 White Alice	Low		North Pole	Williams North Pole Refinery HAGO L	Unranked
	Nikolski	Nikolski RRS OT-010	Medium		North Pole	Williams North Pole Refinery RR	Unranked
	Nikolski	Nikolski RRS SS-002 Spill/Leak No.2	Low		North Pole	Williams Refinery Crude Unit 2	Unranked
	Nikolski	Nikolski RRS SS-003 Spill/Leak No.3	High		Northway	ADOT&PF Northway Airport Lease Lots	High
		Nikolski RRS SS-004 Spill/Leak No.4	High		Northway	ADOT&PF Northway Lakeview Maint.	High
	Nikolski	Nikolski RRS SS-005 Spill/Leak No.5	Low		Northway	Beaver Creek Repeater Site	High
	Nikolski	Nikolski RRS SS-006 Spill/Leak No.6	High		Northway	CANOL Pump Station J	High
	Nikolski	Nikolski RRS WP-007 Waste Disposal	High		Northway	FAA - Northway General	Low
	Ninilchik	Chinook Service Station	High		Northway	FAA Northway (A) NDBeacon Bldg 402	Medium
	Ninilchik	Klukwan Forest Products	Low		Northway	FAA Northway (A) Transmit. Bldg 401	Low
	Noatak	AKARNG Noatak FSA	High		Northway	FAA Northway (B) 52-A-1 Bldg. 601	Medium
	Nome	Alaska Gold Company New Gold House	High		Northway	FAA Northway (D) Con. Pad Bldg. 202	Low
	Nome	Alaska Gold Snake River Property	High		Northway	FAA Northway (Housing Apt Bldg 110)	Low
	Nome	Anvil Mt. White Alice Site	High	1791	Northway	FAA Northway General	Medium
	Nome	Big Hurrah Gold Mine	High		Northway	FAA Northway Greenhouse Bldg 303	Low
	Nome	BLM Feather River Airstrip	Low		Northway	FAA Northway Utility Bldg 600 Tank	High
	Nome	Davidson's Landing / DERP/ Site 8	Low		Northway	FAA Northway(B)52-A-17 Bball Court	High
	Nome	East Front Street Contamination - Nome	High		Northway	FAA Northway(B) 52-A-2-5 Tank Farm	High
	Nome	East Nome Harbor Upgrade	High	1796	Northway	Frank Residence	High
	Nome	FAA Nome Station	Unranked		Northway	Northway ACS/ DERP	High
	Nome	Former West Nome Tank Farm	High		Northway	Northway Staging Field OU2, Areas 40&43	Low
	Nome	MarkAir - Nome	Medium		Northway	Northway Staging Field OU4, Area 8	Low
	Nome	Nome ADOT&PF Yard Site "J" / DERP/5	Low		Northway	Northway Staging Field OU5, Area 15	Low
		· · · · · · · · · · · · · · · · · · ·				•	

No.	Location	Site Name	Priority	No.	Location	Site Name	Priority
1801	Northway	Northway Staging Field OU6, Area 35	Low	1861	Palmer	Maud Road Heating Oil Tank	Medium
1802	Northway	Northway Staging Field OU7, Area 04	Low		Palmer	MEA Herning Substation	Unranked
	Northway	Northway Staging Field OU7, Area 24	Medium		Palmer	Mom and Pop's Grocery	High
	Northway	Northway Staging Field OU7, Area 25	Low		Palmer	Old Matanuska Townsite	High
	Northway	Northway Staging Field OU7, Area 26	Low		Palmer	Palmer Army Reserve	Low
	Northway	Northway Staging Field OU7, Area 48	Medium		Palmer	Palmer Tesoro	High
	Northway	USFWS Seaton Roadhouse	High		Palmer	Pioneer Service Station	High
	Nuiqsut	BLM Cape Halkett Drill Site	Unranked		Palmer	Residence - Holcomb Property HHO UST	High
	Nuiqsut	BLM East Teshekpuk Drill Site	Low		Palmer	Residence - Von Gunten HOT	Low
	Nuiqsut	Camp Lonely AOC Bulk Fuel Tank Storage	Medium		Palmer	UAF Point Mackenzie Research Farm	Medium
	Nuiqsut	Camp Lonely AOC Vohiola Maint Shan	Low		Paxson Paxson	Alyeska OMS 35-1.2	High
	Nuiqsut Nuiqsut	Camp Lonely AOC Vehicle Maint Shop	Medium	1872	Paxson	Alyeska PS 10 Booster Pump Bldg.	Low
	Nuiqsut	Camp Lonely Landfill Kogru River / FUDS	Medium High		Paxson	Alyeska PS 10 Tank 200 Alyeska PS 10 Tank 209	Low Medium
	Nuiqsut	Lonely AFS Dewline - AOC 1,2,&3	Low		Paxson	Alyeska PS 10 Tank 209  Alyeska PS 10 Turbine Fuel Offload	High
	Nuiqsut	Lonely AFS Dewline - AGC 1,2,&3  Lonely AFS Dewline - Diesel Spills SS05	Low		Paxson	BLM Maclaren Glacier Mine Dump Site	Unranked
	Nuiqsut	Lonely AFS Dewline - Diesel Tank SS10	Low		Pedro Bay	NPS Chinitna Bay AST	Low
	Nuigsut	Lonely AFS Dewline - Drum Storage SS02	Low		Pedro Bay	Pedro Bay Dena'ina School	High
	Nuigsut	Lonely AFS Dewline - Garage SS09	High		Pelican	USFS Apex and El Nido Mines	High
	Nuigsut	Lonely AFS Dewline - Hangar Pad SS13	High		Perryville	Ivanof Bay Village Generator Bldg	High
	Nuiqsut	Lonely AFS Dewline - Landfill LF007	Medium		Petersburg	AML - Lynden Transport - Petersburg	Low
	Nuigsut	Lonely AFS Dewline - Module Train SS12	Medium	1882		AT&T Alascom Duncan Canal Repeater	Unranked
	Nuiqsut	Lonely AFS Dewline- NABeach Dsl SS03	Low		Petersburg	Duncan Canal White Alice Site	High
	Nuiqsut	Lonely AFS Dewline - POL Storage SS04	Low		Petersburg	FAA Duncan Canal	High
	Nuiqsut	Umiat Airstrip Complex (FUDS)	High		Petersburg	FAA Frederick Point NDB Facility	High
	Nuiqsut	Umiat Former Air Force Station	Unranked		Petersburg	Mitkof Sales & Service	High
1827	Nuiqsut	Umiat Lake (FUDS)	Low	1887	Petersburg	Petersburg AFS Tank Farm	Low
	Nuiqsut	Umiat Landfill and Seasonal Slough	High		Petersburg	Petersburg Motors Spill	High
	Nuiqsut	Umiat Main Gravel Pad (FUDS)	High	1889	Petersburg	Petro Marine Petersburg	Low
1830	Nuiqsut	Umiat Test Well No. 01 (FUDS)	Medium	1890	Pilot Point	Boat Repair Yard (Ugashik)	High
	Nuiqsut	Umiat Test Well No. 03 (FUDS)	Low		Pilot Point	Alaska Packers Assn. Cannery (Pilot Pt)	High
1832	Nuiqsut	Umiat Test Well No. 04 (FUDS)	Low		Pilot Point	Ugashik River Lodge	Low
	Nuiqsut	Umiat Test Well No. 06 (FUDS)	Low		Platinum	Cape Newenham LRRS - Air Force	Unranked
	Nuiqsut	Umiat Test Well No. 07 (FUDS)	High		Platinum	Cape Newenham LRRS POI-1	Low
	Nuiqsut	Umiat Test Well No. 08 (FUDS)	Low		Platinum	Cape Newenham LRRS SS08	Low
	Nuiqsut	Umiat Test Well No. 09 (FUDS)	High		Platinum	Platinum Mine and Camp	High
	Nuiqsut	Umiat Test Well No. 10 (FUDS)	Low		Point Hope	Cape Lisburne LRRS	Unranked
	Nuiqsut	Umiat Test Well No. 11 (FUDS)	Low		Point Hope	Cape Lisburne LRRS (All Sites)	Unranked
	Nuiqsut	Umiat Test Wells Nos. 2 & 5 (FUDS)	Low		Point Hope	Cape Lisburne LRRS (LUST)	Low
	Nulato	Andrew Demoski School	Low		Point Hope	Cape Lisburne LRRS Landfill	High
	Nulato Nulato	City of Nulato	High		Point Hope Point Hope	Cape Lisburne LRRS LC Transformer Cape Lisburne LRRS Spill/Leak No. 1	High
	Nulato	Nulato Fuel Line Spill Residence - Block 2 Lot 4 Nulato HHOT	High High		Point Hope Point Hope	Cape Lisburne LRRS Spill/Leak No. 1  Cape Lisburne LRRS Spill/Leak No. 2	Low Low
	Nunapitchuk	AKARNG Nunapitchuk FSA	High		Point Hope	Cape Thompson Landfill	Low
	Old Harbor	Old Harbor Former AVEC	Low		Point Hope	NSB Point Hope DMS Bldg. Holding Tank	Low
	Old Harbor	Old Harbor Fuel Company	Low		Point Hope	NSB Point Hope Drum Storage Area	Low
	Palmer	ADOTPF - Cascade Facility	High		Point Hope	USPS Point Hope Post Office	Unranked
	Palmer	ADOTTF - Cascade Facility  ADOTPF - Goose Bay MaintFacility	Low		Point Lay	NSB Point Lay Cully School Site	High
	Palmer	ADOTPF - Palmer Maintenance Facility	High		Point Lay	NSB Pt Lay Tank Farm/Pt Lay Power Plant	High
	Palmer	AmeriGas Petrolane	High		Point Lay	Point Lay Dewline LIZ-2 Landfill	High
	Palmer	Arctic Structures LLC	Unranked		Port Alexander	Pelican Seafoods - Port Alexander	High
	Palmer	B-Js Services Tank #3	High		Port Graham	Port Graham Elementary / High School	Medium
	Palmer	Briggs Property	Low		Port Graham	Port Graham Village Corp. Diesel Sp	Unranked
	Palmer	COP- Palmer Public Works Equipment Yard	Low		Port Heiden	Port Heiden - Ft Morrow FUDS	High
	Palmer	Dale's Auto	High		Port Heiden	Port Heiden OT01 Composite Fac.	Unranked
	Palmer	Fishers Wholesale Tanks-Palmer	Unranked		Port Heiden	Port Heiden SS04 Septic Tank	Low
	Palmer	Four Corners Country Store	High		Port Heiden	Port Heiden SS05 POL Tankfarm	Low
	Palmer	Independence Mine Camp and Mill	High	1918	Port Heiden	Port Heiden SS06 POL Pipeline	Unranked
1030							
	Palmer	Matanuska Maid	Low	1919	Port Heiden	Port Heiden WP02 Black Lagoon	Unranked

No.	Location	Site Name	Priority	No.	Location	Site Name	Priority
	Port Lions	Afognak Island Coastal Defense Site	Low	1981	Saint George	TPA 01 STG Former Diesel Tank Farm	Medium
	Port Lions	Cook Inlet Processing - Uganik	High		Saint George	TPA 02 STG Former Drum Storage Area	Unranked
1923	Port Lions	Kizhuyak Bay Stockpile	Low	1983	Saint George	TPA 11 STG Cottage "C" UST	Unranked
1924	Port Lions	Port Bailey Cannery	High	1984	Saint George	TPA 25 STG Port Fuel Supply Line	Unranked
1925	Port Lions	Sheep Island Boat Maint. Facility	High	1985		AKARNG Saint Mary's FSA	High
1926	Prudhoe Bay	Alyeska Happy Valley Camp West	Medium		Saint Marys	FAA St. Marys Consolidated Bldg.	Medium
1927	Prudhoe Bay	Alyeska PS 01 West Pad Area	High	1987	Saint Marys	MarkAir - Saint Marys Airport	High
1928	Prudhoe Bay	Alyeska PS 03 Camp Generator Spill	High	1988		Saint Michael Former Airstrip	High
	Prudhoe Bay	BPX Abel State 1	Low		Saint Paul	Municipal Garage UST header pipes	Unranked
1930	Prudhoe Bay	BPX Building U-21	Low		Saint Paul	St. Paul NMFS Complex UST No. 2	Unranked
	Prudhoe Bay	BPX Central Gas Facility Therminol Spill	Low	1991	Saint Paul	St. Paul Clinic UST SP-1	Low
	Prudhoe Bay	BPX Crude Oil Topping Unit North	Medium	1992		St. Paul TDX ATCO Mancamp	Low
	Prudhoe Bay	BPX Drill Site 9 Well 11	High	1993		St. Paul Weather Service Stn.	Low
	Prudhoe Bay	BPX Drill Site Maint Pad - Shop (ARCO)	High	1994		TPA 01 STP Oil Drum Dump Site FUDS	Medium
	Prudhoe Bay	BPX Endicott SM 605 Spill	Low	1995		USCG St. Paul Loran Station	Unranked
	Prudhoe Bay	BPX FS 3 Natural Gas Liquids Release	High		Salcha	Nike Site JIG	Unranked
	Prudhoe Bay	BPX Kuparuk State #1	Low	1997		Chernabura Island Naval Station	Low
	Prudhoe Bay	BPX MCC Old Fuel Dock	High		Savoonga	AKARNG Savoonga FSA	High
	Prudhoe Bay	BPX Milne Point A Pad	Low	1999		Savoonga Native Store Tank Farm	Low
	Prudhoe Bay	BPX Milne Point B Pad	Low		Savoonga	St Law NEC Facility Wide	Medium
	Prudhoe Bay	BPX North Prudhoe Bay State #1	Low	2001	Savoonga	St Law NEC Site 01 Burn Area	Low
	Prudhoe Bay	BPX Red Barn Storage Pad	Low		Savoonga	St Law NEC Site 02 Airport	Low
	Prudhoe Bay	BPX South Hangar Pad	Low	2003	O	St Law NEC Site 03 Fuel line, Pumph	High
	Prudhoe Bay	BPX T Pad	Low	2004		St Law NEC Site 04 Fish Camp	Low
	Prudhoe Bay	BPX Tuboscope, Inc. Lease Tract	High		Savoonga	St Law NEC Site 05 Cargo Beach	Low
	Prudhoe Bay	BPX Veh Collision F&G Pad Roads	Low		Savoonga	St Law NEC Site 06 Cargo B Rd Drums	Low
	Prudhoe Bay Prudhoe Bay	BPX Well Pad H Spill BPX Well Pad W Spill	Low		Savoonga Savoonga	St Law NEC Site 07 Cargo Beach LF St Law NEC Site 08 POL spill	Low
	Prudhoe Bay		Low Low	2009		St Law NEC Site 08 FOL spill St Law NEC Site 09 Housing & OPs LF	Low Low
	Prudhoe Bay	BPX/AMOCO Foggy Island Bay State #1 BPX/ARCO Hangar Disposal Site	Low		Savoonga	St Law NEC Site 09 Housing & OPS LF St Law NEC Site 10 Buried Drums	Low
	Prudhoe Bay	Bullen Point SRRS	Low	2010		St Law NEC Site 10 Burled Druins St Law NEC Site 11 Fuel Storage	Medium
	Prudhoe Bay	ConocoPhillips DS 2A Diesel Spill	Low		Savoonga	St Law NEC Site 13-27 Headquarters	Medium
	Prudhoe Bay	ConocoPhillips Kuparuk 1E Pig Pit	Medium		Savoonga	St Law NEC Site 21 Wastewater Sys	Low
	Prudhoe Bay	ConocoPhillips West Sak River State B-10	Low		Savoonga	St Law NEC Site 22 Water Wells	Low
	Prudhoe Bay	ExxonMobil Bullen Point Support Pad	Low		Savoonga	St Law NEC Site 23 Power line corr.	Low
	Prudhoe Bay	Frontier Base Camp	Low	2016	Savoonga	St Law NEC Site 24 Receiver Bldg	Low
	Prudhoe Bay	North Staines River No. 1 Gravel Pad	High		Savoonga	St Law NEC Site 25 Direction Finder	Low
	Prudhoe Bay	Oliktok DEW Diesel Area SS07	Low		Savoonga	St Law NEC Site 27 Diesel Fuel Pump	Medium
	Prudhoe Bay	Oliktok DEW Diesel Spill SS05	Low	2019		St Law NEC Site 28 Drainage Basin	High
1960	Prudhoe Bay	Oliktok DEW Diesel Tanks SS09	Low	2020	Savoonga	St Law NEC Site 29 Suki River	High
1961	Prudhoe Bay	Oliktok DEW Dock Storage ST03	Low	2021	Savoonga	St Law NEC Site 30 Background	Low
	Prudhoe Bay	Oliktok DEW Garage SS010	High	2022	Savoonga	St Law NEC Site 31 White Alice	Low
1963	Prudhoe Bay	Oliktok DEW Gas Storage ST008	Low	2023	Savoonga	St Law NEC Site 32-4 Tram, Mt Top	Low
1964	Prudhoe Bay	Oliktok DEW Main Tank Farm	High	2024	Scammon Bay	AKARNG Scammon Bay FSA	High
1965	Prudhoe Bay	Oliktok DEW Module Train ST06	Medium		Scammon Bay	Cape Romanzof DP011 Towek Mtn Debris	Low
	Prudhoe Bay	Oliktok DEW Old Dump LF02	High		Scammon Bay	Cape Romanzof LF003 Landfill #2	Low
	Prudhoe Bay	Oliktok DEW Old Landfill LF01	High		Scammon Bay	Cape Romanzof LF004 Landfill #3	Low
	Prudhoe Bay	Oliktok DEW POL Storage ST004	Low		Scammon Bay	Cape Romanzof SS007 Spill/Leak 1 & 2	Low
	Prudhoe Bay	Oliktok DEW Tanker Diesel Spill	High		Scammon Bay	Cape Romanzof SS008 Waste Accum. A3	Low
	Prudhoe Bay	Point McIntyre / DERP	Low	2030	Scammon Bay	Cape Romanzof SS010 Wells 2 & 3	Low
	Prudhoe Bay	Surfcote Pad	Low		Scammon Bay	Cape Romanzof SS013 Fuel Spill	Unranked
	Quinhagak	Quinhagak Tank Farm - LKSD	High		Scammon Bay	Cape Romanzof SS014 (Drum Storage)	Unranked
	Rampart	Rampart School	High		Scammon Bay	Cape Romanzof SS015 & USTs	Unranked
	Red Devil	BLM Red Devil Mine Site	High		Scammon Bay	Cape Romanzof SS016_017 (Tramway)	High
	Red Devil	Red Devil Corporation Tank Farm	High		Scammon Bay	Cape Romanzof ST009 Spill# 3	Unranked
	Saint George	Cottage D (St. George)	High		Selawik	ADOT&PF SREB - Selawik	Low
	Saint George	Electrical & Plumbing Shop (St. George)	Medium		Selawik	AKARNG Selawik FSA	High
	Saint George	Old Coal House (St. George)	Medium		Selawik	FAA Selawik Facility	High
	Saint George	Old Machine Shop (St. George)	High		Selawik	Selawik IRA Fuel Project	High
1980	Saint George	Old Power Plant / Cottage G (St. George)	High	2040	Selawik	Selawik Tank Farm Gravel Pad	High

No.	Location	Site Name	Priority	No.	Location	Site Name	Priority
2041		Hopkins Construction Company	High		Skagway	White Pass Coach Cleaning Shop	Low
2042		AKARNG Seward Armory	High		Skwentna	FAA Puntilla Lake Station	High
2043	Seward	ARRC - Seward	High		Skwentna	FAA Skwentna Station - Dump No. 1	High
2044	Seward	ARRC Henderlong Building Seward	Low		Skwentna	FAA Skwentna Station - NDB	High
2045	Seward	ARRC Seward Rail Yard	Low	2105		FAA Skwentna Station - SBRA	Low
2046	Seward	Barwell Island Base End Station	Low	2106	Slana	NPS Nabesna Mine Tailings	High
2047		Benny Benson Lagoon	Low	2107	Sleetmute	Sleetmute School Spill	Low
2048	Seward	Caines Head - Ft McGilvray	Unranked	2108	Soldotna	Al Bishop Wrecking Yard	Low
2049	Seward	City of Seward Ft Raymond Substa	High	2109	Soldotna	Alaska RoadBuilders	Low
2050	Seward	Ft Rich Seward Military Resort	Unranked	2110	Soldotna	Buck Gattenby's Salvage Yard	Low
2051	Seward	Nash Road Burn Site	Unranked	2111	Soldotna	Carpenter Residence	Low
2052	Seward	Seward Bulk Fuel TF - 1964 Earthquake	Unranked	2112	Soldotna	Coastal Drilling	High
2053	Seward	Seward Ship's Drydock	High	2113	Soldotna	Laidlaw-MP 19.5 Kalifornsky Beach Rd	Low
2054	Seward	USFS Kenai Lake Work Center Camp	Low	2114	Soldotna	Petro Express -Soldotna (Soldotna Tesoro)	Low
		USFS Kenai Lake Work Center Trailer	High		Soldotna	Rabbit Run Drum Site	Low
2056	Seward	USFS Seward District Office	Unranked	2116	Soldotna	River Terrace Mobile Home Park Laun	High
	Seward	Wesleyan Care Center	High	2117	Soldotna	Saltz General Contractors	High
2058	Shageluk	Shageluk Tank Farm	Low	2118	Soldotna	Soldotna Texaco-Tesoro Northstore #207	Low
2059	Shaktoolik	BLM Ungalik Airstrip Drum Spill Site	Medium	2119	Soldotna	SS & T Tesoro	High
2060	Sheldon Point	Numan Iqua Trading Post	Unranked		Soldotna	UAA Kenai Fire Training Site (MAPTS)	Medium
	Sheldon Point	Sheldon Point Electric	Low		Soldotna	Unocal Bulk Plant Fac. 0745	Unranked
2062	Sheldon Point	Sheldon Point Washeteria	High	2122	Stebbins	AKARNG Stebbins FSA	High
2063	Shungnak	ADOT&PF SREB - Shungnak	Low		Stebbins	City of Stebbins Water Treat. Plant	High
2064	Shungnak	AKARNG Shungnak FSA	High	2124	Stebbins	Stebbins Landfill Drums	High
2065	Shungnak	Shungnak Store	Low	2125	Sterling	Chumley's Urethane	High
	Sitka	ADFG Hidden Falls Hatchery	Low		Sterling	Foster Abandoned Drums	High
2067	Sitka	ADOT&PF Sitka Airport Access Road	High	2127	Sterling	Swanson River Compressor Plant	Low
2068	Sitka	ADOT&PF Sitka Airport S&C Building	Unranked		Sterling	Swanson River Electric Shop	High
2069	Sitka	ADOTPF - Hidden Falls Hatchery	Unranked		Sterling	Swanson River Field Pad 331-27	Low
2070		Baranof Elementary School UST	High		Sterling	Swanson River Field Pad 43-Treatment Fac.	Medium
2071	Sitka	Beardslee Right-of-Way	High		Sterling	Swanson River Oil Field Pl 10 Metering Bldg	High
2072	Sitka	Charcoal Island HOT USTs	Low		Sterling	Swanson River P&S Yard	Medium
		Clam Island Harbor Defense Site	Low		Sterling	Swanson River Tank Setting 1-27	Medium
2074	Sitka	FAA Biorka Island RCAG	Low		Sterling	Swanson River Tank Setting 1-33	Medium
	Sitka	FAA Biorka Island Station	Low		Sterling	Swanson River Tank Setting 1-4	High
2076	Sitka	FAA Biorka Island Station LQ	High		Sterling	Swanson River Tank Setting 1-9	Medium
2077		Galankin Island Former Defense Site	High		Sterling	Swanson River Tank Setting 2-15	Medium
		Kimshan Cove Mine	High		Sterling	Swanson River Tank Setting 3-4	Medium
	Sitka	Klag Bay Mine	High		Sterling	Swanson River Tank Setting 3-9	Medium
	Sitka	Mount Edgecumbe High School	High		Sterling	Swanson River Tank Setting 4-22	Medium
2081	Sitka	Prewitt Funeral Home	Low		Sterling	ZipMart Store - Sterling	High
	Sitka	Residence - Moller Drive Sitka	Unranked		Stevens Village	Stevens Village Tank Farm	Low
	Sitka	Sitka High School LUST	Low		Stony River	Sparrevohn LRRS DP08 Dump Areas	Low
	Sitka	Sitka Naval Operating Base	High		Stony River	Sparrevohn LRRS LF01 Landfill 1	Low
	Sitka	Sitka Tank Farm			Stony River	Sparrevohn LRRS OT04 White Alice Site	Unranked
	Sitka	Sitka Waste to Energy Facility	Medium		Stony River	Sparrevohn LRRS SD02 Rd/Runway Oiling	Low
	Sitka	Starrigavan Bay Sediments			Stony River	Sparrevohn LRRS SD03 Transmitter Pad	Unranked
	Sitka	USCG Air Station - Sitka	Low		Stony River	Sparrevohn LRRS SS07 WAA Spill/Leak 3	Unranked
	Sitka	USCG Japonski Island Base	Low		Stony River	Sparrevohn LRRS ST05 Spill/Leak No. 1	Unranked
	Sitka	USFEMA - KIFW Radio Station, Sitka	Low		Stony River	Sparrevohn LRRS ST06 Spill/Leak No. 2	Unranked
		Alaska Liquor Store HOT	High		Stony River	Stony River Airport Relocation Area	High
	Skagway	Chevron - Hoovers	High		Sutton	Chickaloon General Store	Low
	Skagway	Petro Marine Skagway Truck Rack	Low		Sutton	Chickaloon Village Family Housing HHOT	High
	Skagway	Services Unlimited	High		Sutton	Sutton Hilltop	Unranked
	Skagway	Skagway (Nahku) Ore Terminal	High		Talkeetna	ARRC (Sunshine Section House HOT)	High
	Skagway	Skagway Diesel Spill Well #2	Low		Talkeetna	Birch Creek Ranch	High
	Skagway	Skagway State Street Mystery	Low		Talkeetna	H & H Lakeview Lounge & Restaurant	Unranked
	Skagway	Skagway Wharf Tanks Area	Unranked		Talkeetna	Hales Tesoro	High
	Skagway	White Pass & Yukon Railroad Yard	High		Talkeetna	Residence - 22133 South C Street HHOT	High
2100	Skagway	White Pass 6-Mile Spill	Low	2160	Tanacross	Tanacross Airfield Drum landfill	High

No.	Location	Site Name	Priority	No.	Location	Site Name	Priority
		ADOT&PF Tanana Maintenance Shop	High		Tyonek	Central Alaska Utilities Site	Low
2162	Tanana	Bear Creek RRS Barrel Storage Area SS006	Low		Tyonek	Cook Inlet Pipe Line -Granite Point	Medium
2163	Tanana	Bear Creek RRS Borrow Pit Area SS007	Medium	2223	Tyonek	Kodiak Lumber Mill - Tyonek	High
2164	Tanana	Bear Creek RRS Equipment Bldg SS004	Low	2224	Tyonek	Marathon Granite Pt. Product. Fac.	Low
2165	Tanana	Bear Creek RRS Fuel Storage Area SS003	Low	2225	Tyonek	Trading Bay Facility	High
2166	Tanana	Bear Creek RRS Landfill LF001	Low	2226	Tyonek	Tyonek North Forelands Facility	High
		Bear Creek RRS Vehicle Maint Shop SS002	Low	2227		Tyonek Staging Area	Low
2168	Tanana	Bear Creek RRS Yukon River POL SS008	Low	2228	Tyonek	Tyonek Timber Camp	High
2169	Tanana	BLM Alaska Fire Service Tanana Station	Unranked	2229	Tyonek	UNOCAL Granite Point	Medium
2170	Tanana	BLM Tanana Lot 3 Former Tank Farm	High	2230	Tyonek	West Forelands Junction	Low
2171	Tanana	BLM/AK Fire Serv Hsng Complex Tanana	Unranked	2231	Unalakleet	ADOT&PF Unalakleet	Medium
		FAA Tanana FABLM/AK Fire Serv.F.S.	Unranked	2232		FAA Unalakleet - AWOS_DF	High
	Tanana	FAA Tanana Station	High		Unalakleet	FAA Unalakleet - CT	Low
	Tanana	IHS Tanana - Bldg. 303	High		Unalakleet	FAA Unalakleet - SBRAZ	High
	Tanana	IHS Tanana Health Center	High		Unalakleet	FAA Unalakleet - VORTAC	Medium
	Tanana	Tanana City Drinking Water Well	High		Unalakleet	North River RRS Area A	High
		Tanana Power Company	High		Unalakleet	North River RRS Area B	High
	Tanana	Tanana School	High		Unalakleet	North River RRS Area C	High
	Tatitlek	Tatitlek Community & Tribal Buildings	High		Unalakleet	North River RRS OT01	High
	Teller	American River FUDS	High		Unalakleet	Unalakleet Air. Warning - Comms. Bldg.	Low
	Tenakee Spr.	Tenakee Springs Tank Farm	High	2241		Unalakleet Air. Warning - Drum Dump	Low
	Tetlin	Tetlin Utilities Tank Farm	High		Unalakleet	Unalakleet Air. Warning - Generator Hill	Low
	Thorne Bay	Thorne Bay DuRette Shop	Low		Unalakleet	Unalakleet Air. Warning - Main Radar Site	High
	Thorne Bay	USFS Nichen Cove	Low		Unalakleet	Unalakleet Aircraft Warning Site - USTs	Low
	Thorne Bay	USFS Salt Chuck Mine	High		Unalakleet	Unalakleet Native Corporation Gas Spill	High
	Thorne Bay	USFS Thorne Bay Landfill	Low		Unalaska	ADOT&PF Unalaska S. Channel Bridge	Low
	Thorne Bay	USFS Thorne Bay Warehouse	High		Unalaska	Alaska Commercial - Margaret Bay	Unranked
	Togiak	Togiak Fisheries, Inc.	Unranked		Unalaska	Alaska Commercial CoMargaret Bay	Low
	Togiak	Togiak School	High		Unalaska	AT&T Alascom Unalaska Earth Station	Medium
2190		ADFG - Tok Office	High		Unalaska	Cape Prominence AWS	High
	Tok	ADNR Tok River Wayside Campground	Low	2251		Delta Western Bulk Plant - Dutch H.	Unranked
		AT&T Alascom Tok Terminal Station	High	2252		Dutch Hbr-Airport Torpedo Building	High
2193		BLM Tanacross Administrative Buildings	High		Unalaska	Dutch Hbr-Aqua Fuel System #1	High
		BLM Tanacross Airfield	High	2254		Dutch Hbr-General's Hill UST 1	High
	Tok	Camper City Super Service	High	2255		Dutch Hbr-General's Hill UST 2	High
		Chevron - Youngs Service	High		Unalaska	Dutch Hbr-General's Hill UST 3	High
		FDIC 40-Mile Roadhouse, Tetlin Jct.	High	2257		Dutch Hbr-General's Hill UST 4	High
		Former Northstar PCA Truckstop & Café	Low		Unalaska	Dutch Hbr-General's Hill UST 5	High
		McCully Truck RO MP32.1 Taylor Hwy	Medium		Unalaska	Dutch Hbr-Humpy Cove Dispensary UST	High
		Tok Tesoro Tok Tesoro	High		Unalaska Unalaska	Dutch Hbr-Humpy Cove Latrine 1 UST	Medium
	Tok Tok	U.S. Army Tok Fuel Terminal	High Medium		Unalaska	Dutch Hbr-Humpy Cove Latrine 3 UST Dutch Hbr-Humpy Cove Mess Hall UST	High High
	Toksook Bay	AKARNG Toksook Bay FSA	High		Unalaska	Dutch Hbr-Humpy Cove Power Plant UST	High
		ADOTPF - Chulitna Maintenance	High		Unalaska	Dutch Hbr-Mt. Ballyhoo 01	High
	Trapper Creek	Goose Creek Community Center	High		Unalaska	Dutch Hbr-Port Levashef Dump	High
	Tuntutuliak	AKARNG Tuntutuliak FSA	High		Unalaska	Dutch Hbr-Power Plant	Unranked
	Tuntutuliak	Tuntutuliak Electric Plant	High		Unalaska	Dutch Hbr-Pre WW II Tank Farm	Unranked
	Tuntutuliak	Tuntutuliak Washeteria	High		Unalaska	Dutch Hbr-Pyramid Valley USTs 1	High
	Tununak	AKARNG Tununak FSA	High		Unalaska	Dutch Hbr-Rocky Point Lower Tank	High
	Tununak	Tununak BIA School Tank Farm	High		Unalaska	Dutch Hbr-Rocky Point Tank Hill	High
		Tununak TRC Store Diesel Tank Farm	High	2271		Dutch Hbr-Rocky Point Tanks 17-18	High
	Tyonek	Beluga River 212-35	Medium	2272		Dutch Hbr-Rocky Point Thermal Treat	High
	Tyonek	Beluga River 221-23	Medium		Unalaska	Dutch Hbr-Strawberry Hill Landfill	Unranked
	Tyonek	Beluga River 224-13 Contactor	Low		Unalaska	Dutch Hbr-Tar Pond A Rocky Point	Unranked
	Tyonek	Beluga River 224-13 Contactor  Beluga River 224-13 Well Site	Low		Unalaska	Dutch Hbr-Tar Pond B Rocky Point	Low
	Tyonek	Beluga River 232-4	Low		Unalaska	Dutch Hbr-Tar Ponds C-D Rocky Point	Unranked
	Tyonek	Beluga River Abandoned Diesel Tank Farm	Low		Unalaska	Dutch Hbr-Unalaska Vly UST 2060	High
	Tyonek	Beluga River Field	Low		Unalaska	Dutch Hbr-Unalaska Vly UST 2664	High
	Tyonek	Beluga River Pump Area Assessment	Medium		Unalaska	Dutch Hbr-Unalaska Vly UST 2667	High
	Shemya Island	Eareckson AS - Tank 3051/#8, ST044	Low		Unalaska	Dutch Hbr-Unalaska Vly UST 2679	High
						1101 C.I.M.Morius (1) CO1 2017	

No.	Location	Site Name	Priority	No.	Location	Site Name	Priority
2281	Unalaska	Dutch Hbr-Unalaska Vly UST 2766	High	2341	Wasilla	B&J Rainbow Center	Unranked
2282	Unalaska	Dutch Hbr-Unalaska Vly UST 2768	Low		Wasilla	Children's House	High
2283	Unalaska	Dutch Hbr-Unalaska Vly UST 2860	Low	2343	Wasilla	Dodge Electire / Fall Equipment Co.	Unranked
2284	Unalaska	Dutch Hbr-Unalaska Vly UST 2965	High	2344	Wasilla	Former Wet Willy's Car Wash	Low
2285	Unalaska	Dutch Hbr-Unalaska Vly UST 3065	High		Wasilla	FUDS Susitna Gunnery Range	Unranked
2286	Unalaska	Dutch Hbr-Unalaska Vly UST 3075	High		Wasilla	G & G Food Mart	Low
2287	Unalaska	Dutch Hbr-Unalaska Vly UST 3260	Medium		Wasilla	H & H Construction (Wikes Service Sta)	High
2288	Unalaska	Dutch Hbr-Unalaska Vly UST 3265	Low		Wasilla	Knik Texaco Service	High
	Unalaska	Dutch Hbr-Unalaska Vly UST 3465	Low		Wasilla	Meadow Creek Subdivision	High
	Unalaska	Dutch Hbr-Unalaska Vly UST 3475	Low		Wasilla	Meadow Lakes Road Dump Site	Low
	Unalaska	Dutch Hbr-Unalaska Vly UST 3665	Unranked		Wasilla	Overland Business Park, L23, Blk3	Unranked
	Unalaska	Dutch Hbr-Unalaska Vly UST 3675	Low		Wasilla	Point Mackenzie Rehabilitation Center	High
	Unalaska	Dutch Hbr-Unalaska Vly USTs 2667 AB	High		Wasilla	Shadow Mountain Subdivision, L 3, B 3	High
	Unalaska	Dutch Hbr-Unalaska Vly USTs 2762 AB	High		Wasilla	Tesoro - Northstore #52	High
	Unalaska	Dutch Hbr-Warehouse WWII B 551	High		Wasilla	Tesoro - Northstore #53	High
	Unalaska	Ft Mears USTs, Amaknak Island	Low		Wasilla	Tesoro Northstore #12 - 2007	Unranked
	Unalaska	MarkAir - Dutch Harbor	High		Wasilla	Texaco - 1.5 Mile Knik Rd	High
	Unalaska	Tonys Service Center	Unranked		Wasilla	Tundra Tours - Wasilla Bus Barn	Unranked
	Unalaska	Ugadaga Bay WWII Fire Control Sta.	Low		Wasilla	Valley Motors Wasilla	Unranked
	Unalaska	Unalaska Public Works Building	Low		Wasilla	Wasilla Refuse Inc. Shop	High
	Valdez	ADOT&PF Thompson Pass Maint. Stn.	High		White Mountain	White Mountain BIA School- rum Storage	Low
	Valdez	Alyeska SERVS Terminal	Low		Whittier	ADOTPF - Whittier SBH Dry Dock #1	High
	Valdez	Alyeska VMT Ballast Tank 94	Low		Whittier	ARRC Old Creosote Plant	Low
	Valdez	Alyeska VMT Catch Basin #2, Crude	Low		Whittier	ARRC Whittier Rail Yard	Low
	Valdez	Alyeska VMT Crude Tank 14 Containm.	Low		Whittier	Begich Towers	High
	Valdez	Alyeska VMT Crude Tank 15 Containm.	Low		Whittier	Defense Energy Support Pt-Whittier	Unranked
	Valdez	Alyeska VMT Crude Tank 3 Sump	Low		Whittier	Port of Whittier	Medium
	Valdez	Alyeska VMT E. Meter Bldg. ValveL11	Low		Whittier	USFS Culross Mine	High
	Valdez	Alyeska VMT Recovered Crude Tank 80	Low		Whittier Whittier	USFS Granite Mine	High
	Valdez Valdez	Alyeska VMT Tank 7 Oily Water Sump	Medium	2370		USFS Mineral King Mine	Low High
	Valdez	Alyeska VMT U Site	Low	2372		USFS Whittier Fire Hall/Admin Bldg.	
	Valdez	Chevron/Tesoro/Petro Star Tank Farm PWS Community College	High Medium		Whittier	Whittier Incinerator & Impound Yard Whittier Inn at Whittier	Low Unranked
	Valdez	Rainbow Service Station	High		Whittier	Whittier Powerplant, UST and Utilitdor	Medium
	Valdez	Sea Hawk Seafoods - Valdez	High		Whittier	Whittier School Tanks	Low
	Valdez	Solomon Gulch Hatchery	Unranked		Willow	ADOT&PF Willow Maintenance Station	High
	Valdez	USCG Marine Safety Office - Valdez	Low	2377		ADOTPF - Willow Maintenance Station	High
	Valdez	USCG Potato Point Radar Facility	Low		Willow	Big Su Lodge	High
	Valdez	USCG Valdez Hanagita and Anchor UST	Low		Willow	Deshka River Lodge	Unranked
	Valdez	USCG Valdez Housing	Unranked		Willow	Former Willow Cache Realty	High
	Valdez	Valdez City of Robe River Well House	Medium		Willow	Residence - Willow HHOT	High
	Valdez	Valdez Tesoro	Medium		Willow	Willow Creek Mill Site	High
	Wainwright	AKARNG Wainwright FSA	High		Willow	Willow Smelter Resource Recycling	Unranked
	Wainwright	NSB Wainwright Alak School (tank farm)	Low		Wrangell	AHFC Properties - Etolin Heights	Low
	Wainwright	NSB Wainwright Old BIA Tank Farm	Medium		Wrangell	Delta Western Wrangell	Low
	Wainwright	NSB Wainwright Tank Farm	Low		Wrangell	FAA - Level Island	High
	Wainwright	NSB Wainwright Washeteria	Low		Wrangell	FAA Level Island	High
	Wainwright	Wainwright DEW Line/LIZ-3	Unranked		Wrangell	FAA Level Island Drum Storage	High
	Wainwright	Wainwright DEW Line/LIZ-3/Fuel Spills	Medium	2389	Wrangell	FAA Level Island Shop	High
2330	Wainwright	Wainwright DEW Line/LIZ-3/Garage	Low		Wrangell	Fennimore Service Center	High
	Wainwright	Wainwright DEW Line/LIZ-3/Landfill	Low	2391	Wrangell	USFS Anita Bay	Low
	Wales	AKARNG Wales Federal Scout Armory	High		Wrangell	USFS Roosevelt Harbor	Unranked
	Wales	Tin City Air Force Station - LRRS	Unranked		Wrangell	Wrangell City Shop	Low
	Wales	Tin City LRRS	Unranked		Wrangell	Wrangell Institute	High
	Wales	Tin City LRRS - UST	Low		Wrangell	Wrangell Junkyard	Medium
	Ward Cove	USCG Guard Island Light Station	Medium		Wrangell	Wrangell Oil Bulk Fuel Facility	Low
	Ward Cove	Ward Cove Pulp Mill Waste Oil Tanks	High		Yakutat	FAA Yakutat Bldg. 607	High
	Wasilla	Allied Automotive Mechanics	Unranked		Yakutat	FAA Yakutat Building 101	Medium
	Wasilla	AMOCO Drilling Mud Site	Unranked			FAA Yakutat Building 102	Low
2340	Wasilla	Arnold Hartman Residence	Unranked	2400	Yakutat	Icy Bay West Log Camps	Low

No.	Location	Site Name	Priority	No.	Location	Site Name	Priority
2401	Yakutat	Icy Bay West Uplands Fuel Depot	Low	2410	Yakutat	Yakutat AFB Point Carrew Garrison OU	Medium
2402	Yakutat	NOAA Yakutat Office	Low	2411	Yakutat	Yakutat AFB P Powerhouse & T Gas Sys	Low
2403	Yakutat	Yakutat AFB Air Corp Warehouse Group 2	Medium	2412	Yakutat	Yakutat AFB Qtrmaster Loop Drum Dumps	Medium
2404	Yakutat	Yakutat AFB Air Corps Tank Farm	High	2413	Yakutat	Yakutat AFB Seaplane Base Slough	Medium
2405	Yakutat	Yakutat AFB Air Warning Filter Center	Low	2414	Yakutat	Yakutat AFB Solid Waste Disposal Dump	Medium
2406	Yakutat	Yakutat AFB Air Warning System Station	High	2415	Yakutat	Yakutat Airport Borrow Pit A	Medium
2407	Yakutat	Yakutat AFB Army Dock & Piping	Medium	2416	Yakutat	Yakutat Airport Runway 20 RSA	High
2408	Yakutat	Yakutat AFB Firing Range	Medium	2417	Yakutat	Yakutat Ocean Cape Radio Relay Sta.	High
2409	Yakutat	Yakutat AFB NW Airport Drum Dump	Low				

<sup>\*\*</sup>The reported numbers may vary slightly from those previously provided if database queries are run on different dates.

Table J

No.	Location	Site Name	No.	Location	Site Name
1	Adak	Adak SA 87 Old Zeto Point Wizard T10517A	58	Adak	Adak ASR-8 Facility UST 42007-B
2	Adak	Adak SA 87 Old Zeto Pt Wiz St 10588	59	Adak	Adak Bering Chapel UST 42090-A
3	Adak	Adak NSGA New Transportation Bldg 10590	60	Adak	Adak CDAA Complex UST 10580 & UST 10654
4	Adak	Adak SA 87 Old Zeto Point Wizard Sta. T10592	61	Adak	Adak Clam Road Truck Fill Stand
5	Adak	Adak Boy Scout Camp UST BS-2	62	Adak	Adak Cold Storage Facility AST T-1440
6	Adak	Adak Girl Scout Camp UST GS-1	63	Adak	Adak Elementary School UST 42017-A
7	Adak	Adak Telephone Substation Building T-100	64	Adak	Adak Housing Outfall Area Sandy Cove
8	Adak	Adak Old Fuel Truck Shop UST T10520A	65	Adak	Adak Kuluk Housing UST HST-6C
9	Adak	Adak Old Fuel Truck Shop UST T10520B	66	Adak	Adak Kuluk Recreation Center UST 30034
10	Adak	Adak SWMU 56 Public Works Trans. UO UST	67	Adak	Adak Line Crew Bldg 2776 USTs 2776B & 2776C
11	Adak	Adak SA 81 NSGA Gun Turret Hill UST	68	Adak	Adak LORSTA UST V149A, V149B, & V149C
12	Adak	Adak SA 87 Old Zeto Point Wizard Station	69	Adak	Adak MAUW Compound UST 24032-B
13	Adak	Adak SWMU 12 Quatermasters Rd Debris UST26	70	Adak	Adak McDonalds UST
14	Adak	Adak POL Lines UST 09	71	Adak	Adak Medical Center UST 27088
15	Adak	Adak Navy Exchange Bldg 30033	72	Adak	Adak Mt Moffett Power Plant 5 Used Oil AST
16	Adak	Adak SWMU 07 Andrew Bay Drum Disp 2	73	Adak	Adak Mt Moffett Power Plant 5 Used Oil Pit
17	Adak	Adak SWMU 27 Lake Leone Drums	74	Adak	Adak Mt Moffett Tower Mogas/Used Oil AST
18	Adak	Adak SWMU 34 Steam Plant 4 Used Oil	75	Adak	Adak Navy Exchange Building UST 30026
19	Adak	Adak SWMU 44 AIMD Used Oil Storage	76	Adak	Adak Navy Exchange Building UST 30033
20	Adak	Adak SWMU 44 AIMD Used Oil Stolage  Adak SWMU 45 Sewage Treatment Plant	77	Adak	Adak NSGA New Transportation Building 10644
21	Adak	Adak SWMU 57 Refueling Dock O/W AST	78	Adak	Adak NSGA Filling Station Mogas/JP5
22	Adak	Adak SWMU 64 Tank Farm D	79	Adak	Adak Officer Hill Amulet Housing UST 31049A
23	Adak		80	Adak	
24		Adak SWMU 71 NSGA Fueling Facility	81	Adak	Adak Officer Hill Amulet Housing 31050A
	Adak	Adak SWMU 72 NSGA Transp. Bldg 10354			Adak Officer Hill Amulet Housing 31051A
25	Adak	Adak SWMU 74 Old Batch Facility	82 83	Adak	Adak Officer Hill Amulet Housing 31053A
26 27	Adak	Adak SA 83 Former Chief's Club Station	84	Adak	Adak Pantograph Pad UST RT-1
	Adak	Adak SA 84 Sand Shed		Adak	Adak Pumphouse 5 Area
28	Adak	Adak SA 85 New Baler Building	85	Adak	Adak Quarters A UST 42200
29	Adak	Adak SA 89 Tank Farm C	86	Adak	Adak ROICC-5 ROICC Contractors Area
30	Adak	Adak SA 75 Asphalt Storage Area	87	Adak	Adak ROICC-6 ROICC Contractors Area
31	Adak	Adak SA 91 Airplane Crash Sites	88	Adak	Adak ROICC-1 ROICC Warehouse UST
32	Adak	Adak SWMU 70 Davis Road Asphalt Drums	89	Adak	Adak ROICC-4 ROICC Warehouse UST
33	Adak	Adak TFB to TFC Pipeline UST 29	90	Adak	Adak SA 96 NORPAC Hill Debris Site
34	Adak	Adak TFC to NSGA Pipeline UST 30	91	Adak	Adak SA 97 Generator Debris Site
	Adak	Adak TFB to Fuel Dock Pipeline UST 31		Adak	Adak Sewage Lift Station 10 T42483A
36	Adak	Adak SA 97 Generator Debris UST 33	93	Adak	Adak Sewage Lift Station 11 T42484A
37	Adak	Adak SWMU 01 Andrew Lake OB/OD and Range	94	Adak	Adak Shack O-52 UST O-52
38	Adak	Adak SWMU 08 Andrew Lake Landfill	95	Adak	Adak Shack O-69 UST-B
39	Adak	Adak SA 94 Chemical Weapons Disposal	96	Adak	Adak Telephone Exchange Building T10324A
40	Adak	Adak SWMU 03 Clam Lagoon Landfill	97	Adak	Adak TFB to TFC Pipeline - Area A
41	Adak	Adak SWMU 05 North Davis Road Landfill	98	Adak	Adak TFB to TFC Pipeline - Area B
42	Adak	Adak SWMU 21B Lower Quarry White Alice	99	Adak	Adak TFB to TFC Pipeline - Area C
43	Adak	Adak SWMU 68 New Pesticides Storage	100	Adak	Adak TFB to TFC Pipeline - Area D
44	Adak	Adak SWMU 09 Black Powder Club	101	Adak	Adak TFB to TFC Pipeline - Area F
45	Adak	Adak SWMU 12 Quartermasters Road Debris	102	Adak	Adak TFB to TFC Pipeline - Area G
46	Adak	Adak SWMU 21C White Alice E. Disposal Area	103	Adak	Adak TFB to TFC Pipeline - Area E
47	Adak	Adak SWMU 22 AvGas Drum Storage	104	Adak	Adak TFC to NSGA Pipeline - Area E
48	Adak	Adak SWMU 41 GSE Used Oil Storage	105	Adak	Adak TFC to NSGA Pipeline - Area A
49	Adak	Adak SWMU 26 Mitt Lake Drum Disposal	106	Adak	Adak TFC to NSGA Pipeline - Area B
50	Adak	Adak SWMU 28 Lake Betty Drums	107	Adak	Adak TFC to NSGA Pipeline - Area C
51	Adak	Adak SWMU 51 NSGA Waste Storage 10354	108	Adak	Adak TFC to NSGA Pipeline - Area D
52	Adak	Adak SWMU 69 Ski Lodge Waste Pile	109	Adak	Adak USGS/NOAA Building USTs A, C & D
53	Adak	Adak SA 95 Transformer Spill	110	Adak	Adak SA-05 Black Powder Sportsman's Club
54	Adak	Adak NSGA New Transportation Building 10591	111	Adak	Adak Unnatural Mounds
55	Adak	Adak Tango Pad Spill Area	112	Adak	Adak Andrew Lake
56	Adak	Adak Armory, UST 10311-A	113	Adak	Adak Clam Lagoon
57	Adak	Adak Artillery Battalion UST ART-1 & ART-2	114	Adak	Adak SWMU 67 White Alice Radar Site

		Chi. N	3.7		Ordered Alphabetically by Location
No.	Location	Site Name	No.	Location	Site Name
115	Adak	Adak SWMU 13 Metals Landfill	172	Adak	Adak NORPAC Hill Seep Area
116	Adak	Adak Boy Scout Camp UST BS-1	173	Adak	Adak Officer Hill Amulet Housing UST 31047A
117	Adak	Adak NMCB Tank ID T1416A	174	Adak	Adak Officer Hill Amulet Housing UST 31049A
118	Adak	Adak SWMU 56 Public Works Transp. Dept UST	175	Adak	Adak Officer Hill Amulet Housing UST 31052A
119	Adak	Adak Yakutat Hanger UST T2039A	176	Adak	Adak Quarters A UST 42200
120	Adak	Adak SWMU 57 Fuels Facility Refueling Dock	177	Adak	Adak ROICC-5 ROICC Contractors Area
121	Adak	Adak SWMU 35 GSE Used Oil UST T27044A	178	Adak	Adak ROICC-7 ROICC Contractors Area
122	Adak	Adak Navy Exchange Bldg UST 30027A	179	Adak	Adak ROICC-8 ROICC Contractors Area
123	Adak	Adak SA 88 NSGA P-70 Energy Generator USTs	180	Adak	Adak ROICC-2 ROICC Warehouse UST
124	Adak	Adak SWMU 24 Hazardous Waste Container Fac.	181	Adak	Adak ROICC-3 ROICC Warehouse UST
125	Adak	Adak Tanker Shed UST 42494	182	Adak	Adak Runway 5-23 Avgas Valve Pit
126	Adak	Adak SWMU 23 Heart Lake Drum Disposal Area	183	Adak	Adak South Avgas Pipeline / N. Sweeper Creek
127	Adak	Adak SWMU 35 GSE Used Oil UST T27044A	184	Adak	Adak SA 78 Old Transportation Building
128	Adak	Adak SWMU 58 Heating Plant 6	185	Adak	Adak Yakutat Hangar USTs T2039B & C
129	Adak	Adak SA 73 Heating Plant 6	186	Adak	Adak RR-04 Andrew Lake Range Remainder
130	Adak	Adak SA 76 Old Line Shed Building	187	Adak	Adak BI-01 Bay of Islands Firing Point
131	Adak	Adak SA 86 Happy Valley Child Care	188	Adak	Adak BI-02 Bay of Islands Range Safety Fan
132	Adak	Adak TFB to Fuel Dock Pipeline UST 31	189	Adak	Adak BC-01 B/Campers Cove Impact Area 01
133	Adak	Adak SA 96 NORPAC Hill Debris	190	Adak	Adak BC-02 B/Campers Cove Impact Area 02
134	Adak	Adak Amulet Housing Well AMW-709	191	Adak	Adak BC-04 B/Campers Cve Range Safety Fan
135	Adak	Adak Housing Area (Arctic Acres)	192	Adak	Adak BC-05 B/Campers Cove Impact Area 05
136	Adak	Adak SA 85 New Baler Building UST T42602-B	193	Adak	Adak BC-06 B/Campers Cove Impact Area 06
137	Adak	Adak SA 92 Waste Ordnance Pile Finn Field	194	Adak	Adak BC-07 B/Campers Cove Firing Point
138	Adak	Adak SWMU 11 Palisades Landfill	195	Adak	Adak BC-08 B/Campers Cove Range Safety Fan
139	Adak	Adak SWMU 25 Roberts Landfill	196	Adak	Adak BC-09A B/Campers Cove Impact Area
140	Adak	Adak SWMU 29 Finger Bay Landfill	197	Adak	Adak BC-09B B/Campers Cove Impact Area
141	Adak	Adak SWMU 18/19 White Alice Landfill	198	Adak	Adak CWS-01 Chemical Warfare Warehouses
142	Adak	Adak SWMU 54 NMCB Battery Storage	199	Adak	Adak C1-02 Combat Range 1 Area 02
143	Adak	Adak SWMU 02 Causeway Minefield	200	Adak	Adak C1-03 Combat Range 1 Area 03
144	Adak	Adak SWMU 04 South Davis Road Landfill	201	Adak	Adak C2-01A Combat Range 2 Area 01A
145	Adak	Adak SWMU 10 Old Baler	202	Adak	Adak C2-01B Combat Range 2 Area 01B
146	Adak	Adak SWMU 14 Old Pesticide Storage	203	Adak	Adak C2-02 Combat Range 2 Area 02
147	Adak	Adak SWMU 15 Future Jobs/DRMO	204	Adak	Adak C3-01 Combat Range 3 Area 01
148	Adak	Adak SWMU 16 Fire Training Center	205	Adak	Adak C3-02 Combat Range 3 Area 02
149	Adak	Adak SWMU 20 White Alice/Trout Crk Disposal	206	Adak	Adak C3-03 Combat Range 3 Area 03
150	Adak	Adak SWMU 21A White Alice Upper Quarry	207	Adak	Adak C3-04 Combat Range 3 Area 04
151	Adak	Adak SWMU 24 Hazardous Waste Container Fac.	208	Adak	Adak C6-01 Combat Range 6 Area 01
152	Adak	Adak SWMU 52 LORSTA Transmitter USTs	209	Adak	Adak C8-01 Combat Range 8 Area 01
153	Adak	Adak SWMU 53 LORAN Paint/Workshop	210	Adak	Adak C8-02 Combat Range 8 Area 02
154	Adak	Adak SWMU 55 Public Works Waste Storage	211	Adak	Adak C8-03 Combat Range 8 Area 03
155	Adak	Adak SWMU 59 LORAN Boiler & Barrack	212	Adak	Adak C8-04 Combat Range 8 Area 04
156	Adak	Adak SWMU 65 Contractor's Camp Fire/Demo	213	Adak	Adak C8-05 Combat Range 8 Area 05
	Adak	Adak SA 77 Fuel Division Drum Storage	214	Adak	Adak DL-01 Davis Lake Ordnance Warehouse
158	Adak	Adak SWMU 43 AIMD Battery Storage	215	Adak	Adak FBAP-01 Finger Bay Ammo Pier 1
159	Adak	Adak GCI Compound UST GCI-1	216	Adak	Adak FBAP-02 Finger Bay Ammo Pier 2
160	Adak	Adak Administration Building UST 30004A	217	Adak	Adak FBDS-01 Finger Bay Dynamite Storage
161	Adak	Adak Amulet Housing Well AMW-706	218	Adak	Adak FB-01 Finger Bay Mortar Firing Point
162	Adak	Adak Amulet Housing Well AMW-709	219	Adak	Adak FB-02 Finger Bay Mortar Range Safety Fan
163	Adak	Adak Contractors Camp Burn Pad	220	Adak	Adak FB-03 Finger Bay Mortar Impact Area
164	Adak	Adak Contractors/Navy Pad UST T1706	221	Adak	Adak FB-04 Finger Bay Projectile Firing Point
165	Adak	Adak Tank Farm D Drum Disposal Area	222	Adak	Adak FB-05 F. Bay Projectile Range Satety Fan
166	Adak	Adak Finger Bay Quonset Hut UST FBQH-1	223	Adak	Adak FB-06 F. Bay 20mm Projectile Impact Area
167	Adak	Adak MAUW Compound UST 24000-A	224	Adak	Adak FB-07 Finger Bay Abandoned Mortars Site
168	Adak	Adak Mt. Moffett Power Plant USTs 10574-10577	225	Adak	Adak FB-08 Finger Bay Flare Disposal Site
169	Adak	Adak NAVFAC Compound USTs 20052 & 20053	226	Adak	Adak FB-09 Finger Bay Rifle Grenade Site
170	Adak	Adak New Roberts Housing UST HST-7C	227	Adak	Adak GUN-01 20mm Gun Emplacements
171	Adak	Adak NMCB Building T-1416 Expanded Area	228	Adak	Adak GUN-02 37mm Gun Emplacements

No.	Location	Site Name	No.	Location	Site Name
229	Adak	Adak GUN-03 40mm Gun Emplacements	286	Adak	Adak MM-07 Mt. Moffett M-46 Fuze Site
230	Adak	Adak HH-01 Hammer Head Cove Range Remainder	287	Adak	Adak MM-08 Mt. Moffett Frag Area 4
231	Adak	Adak HH-02 Hammer Head Cove Impact Area	288	Adak	Adak MM-09 Mt. Moffett Frag Area 5
232	Adak	Adak HL-01 Haven Lake Ordnance Area 01	289	Adak	Adak MM-10C Mt. Moffett 37mm Zone 2
233	Adak	Adak HL-02 Haven Lake Ordnance Area 02	290	Adak	Adak MM-11 Mt. Moffett NW Sector
234	Adak	Adak HL-03 Haven Lake Ordnance Area 03	291	Adak	Adak MM-12 Mt. Moffett Range Fan 1
235	Adak	Adak DM-01 Lake DeMarie Impact Area 01	292	Adak	Adak MM-13 Mt. Moffett Range Fan 2
236	Adak	Adak DM-02 Lake DeMarie Impact Area 02	293	Adak	Adak MM-14 Mt. Moffett Firing Point
237	Adak	Adak DM-03 Lake DeMarie Firing Point	294	Adak	Adak MM-15 Mt. Moffett Range Fan 3
238	Adak	Adak DM-04 Lake DeMarie Range Fan	295	Adak	Adak MM-16 Mt. Moffett Range Fan 4
239	Adak	Adak DM-05 Lake DeMarie Firing Point	296	Adak	Adak MM-17 Mt. Moffett Firing Point
240	Adak	Adak DM-06 Lake DeMarie Impact Area	297	Adak	Adak MM-18 Mt. Moffett Range Fan 5
241	Adak	Adak LJ-02 Lake Jean Ammo Complex	298	Adak	Adak MM-19 Mt. Moffett Range Fan 6
242	Adak	Adak LJ-03 Lake Jean Ammo Complex	299	Adak	Adak MM-20 Mt. Moffett Firing Point
243	Adak	Adak LJ-04 Lake Jean Ammo Complex	300	Adak	Adak MM-21 Mt. Moffett Range Fan 7
244	Adak	Adak LJ-05 Lake Jean Ammo Complex	301	Adak	Adak MM-22 Mt. Moffett 75mm Catridge Cases
245	Adak	Adak MC-01 MAUW Complex	302	Adak	Adak NM-02 NAF Magazine CAD Site
246	Adak	Adak MF-01 Andrew Lake East Minefield	303	Adak	Adak NM-03 NAF Magazine Single CAD Site
247	Adak	Adak MF-02 Andrew Lake Seawall Minefield	304	Adak	Adak NM-04 NAF Magzne Single Hand Grenade
248	Adak	Adak MF-03 Andrew Lake West Minefield	305	Adak	Adak NM-05 NAF Magazine Remainder Area
249	Adak	Adak MF-04 Candlestick East Minefield	306	Adak	Adak NSGA-01 NSGA Magazine Complex
250	Adak	Adak MF-05 Candlestick West Minefield	307	Adak	Adak SB-01 Scabbard Bay 90mm Impact Area
251	Adak	Adak MF-06 Clam Lagoon Spit Minefield	308	Adak	Adak SB-02 Scabbard Bay Range Fan 1
252	Adak	Adak MF-07 Finger Bay North Road Minefield	309	Adak	Adak SB-03 Scabbard Bay Range Fan 2
253	Adak	Adak MF-08 Finger Bay NW Minefield	310	Adak	Adak SB-04 Scabbard Bay Range Fan 3
254	Adak	Adak MF-09 Finger Bay SE Minefield	311	Adak	Adak SB-05 Scabbard Bay Impact Area
255	Adak	Adak MF-10 Finger Bay SW Minefield	312	Adak	Adak SA-02 Andrew Lake Pistol Range
256	Adak	Adak MF-11 Husky Pass Minefield	313	Adak	Adak SA-03 Andrew Lake Seawall Pistol Range
257	Adak	Adak MF-12 Kuluk Bay Minefield	314	Adak	Adak SA-04 Andrew Lake Seawall Rifle Range
258	Adak	Adak MF-13 Kuluk Bay South Minefield	315	Adak	Adak SA-06 Finger Bay Pistol Range
259	Adak	Adak MF-14 Lake Bonnie Rose Minefield	316	Adak	Adak SA-07 Finger Bay Rifle Range
260	Adak	Adak MF-15 NAVFAC Minefield	317	Adak	Adak SA-08 Finger Bay Submachne Gun Range
261	Adak	Adak MF-16 Palisades Minefield	318	Adak	Adak SA-09 Lake DeMarie Rifle Range
262	Adak	Adak MF-17 Shagak Bay NE Minefield	319	Adak	Adak SA-10 Mitt Lake Sportsmans Pistol Range
263	Adak	Adak MF-18 Shagak Bay NW Minefield	320	Adak	Adak SA-11 Mitt Lake Sportsmans Rifle Range
264	Adak	Adak MF-19 Shagak Bay SE Minefield	321	Adak	Adak SA-13 NSGA Pistol & Rifle Range
265	Adak	Adak MF-20 Shagak Bay SW Minefield	322	Adak	Adak SA-12 NAF Trap and Skeet Range
266	Adak	Adak MF-22 Sweeper Cove North Minefield	323	Adak	Adak SA-14 Nurses Creek Rifle Range
267	Adak	Adak MF-23 Sweeper Cove NW Minefield	324	Adak	Adak SA-15 Radar Hill Sportsmans Range
268	Adak	Adak MF-26 Sweeper Cove South Minefield	325	Adak	Adak SA 92 Waste Ordnance Pile Finn Field Ord
269	Adak	Adak MF-25 Sweeper Cove SW Minefield	326	Adak	Adak UA-01 Flare Disposal Site
270	Adak	Adak MF-24 Sweeper Cove West Minefield	327	Adak	Adak UA-02 Incendiary Bomblet Site
271	Adak	Adak MF-21 SWMU 02 Minefield	328	Adak	Adak UA-03 Priority I and II Area Remainders
272	Adak	Adak MF-27 Yakatat Minefield	329	Adak	Adak UA-04 Urban Area
273	Adak	Adak MF-28 Zeto Point Minefield	330	Adak	Adak AP-01 WWII Ammo Pier Swpr C. Shoreline
274	Adak	Adak ML-01 Mitt Lake 60mm Impact Area	331	Adak	Adak AP-02WWII Ammo Pier Swpr C.Underwater
275	Adak	Adak ML-02 Mitt Lake Impact Area	332	Adak	Adak RW-01 WWII Runways
276	Adak	Adak ML-03 Mitt Lake Mortar Fuze Casing Site	333	Adak	Adak RW-02 WWII Runways
277	Adak	Adak ML-04 Mitt Lake Single 20mm Site	334	Adak	Adak TBS-01 WWII Temporary Bomb Storage
278	Adak	Adak ML-05 Mitt Lake Bivouac Area Lone 20mm	335	Adak	Adak ZP-01 Zeto Point Impact Area
279	Adak	Adak ML-06 Mitt Lake Maneuver Area	336	Adak	Adak Kuluk Bay
280	Adak	Adak ML-07 Mitt Lake Range Fan	337	Adak	Adak South Sweeper Creek
281	Adak	Adak MM-01 Mt. Moffett 155mm Impact Area	338	Adak	Adak Sweeper Cove
282	Adak	Adak MM-02 Mt. Moffett SW Sector	339	Adak	Adak SWMU 02 Causeway Landfill
283	Adak	Adak MM-03 Mt. Moffett Frag Area 1	340	Adak	Adak Old Fuel Truck Shop UST T10520A
284	Adak	Adak MM-05 Mt. Moffett Frag Area 2	341	Adak	Adak Old Fuel Truck Shop UST T10520B
285	Adak	Adak MM-06 Mt. Moffett Frag Area 3	342	Adak	Adak SA 87 Old Zeto Point Wizard Sta.T10592

					Ordered Alphabetically by Location
No.	Location	Site Name	No.	Location	Site Name
343	Adak	Adak NSGA New Transportation Building 10590	400	Anaktuvuk Pass	BLM Alyeska Galbraith Camp
344	Adak	Adak SA 87 Old Zeto Point Wizard Station	401	Anaktuvuk Pass	Alyeska PS 04 Mainline Turbine Sump
345	Adak	Adak SWMU 35 GSE Used Oil UST T27044A	402	Anaktuvuk Pass	Alyeska Galbraith Airport Diesel
346	Adak	Adak Telephone Substation Building T-100	403	Anchor Point	Anchor Point Salt Contamination
347	Adak	Adak Girl Scout Camp UST GS-1	404	Anchor Point	Anchor Renewable Farms
348	Adak	Adak Boy Scout Camp UST BS-2	405	Anchor Point	S.J. Chapman Subdivision
349	Adak	Adak SA 81 NSGA Gun Turret Hill UST	406	Anchor Point	Teri Ann's Restaurant
350	Adak	Adak SA 88 NSGA P-70 Energy Generator USTs	407	Anchor Point	Anchor Point Texaco
351	Adak	Adak SWMU 56 Public Works Trans.Dept UST	408	Anchor Point	Anchor River Tesoro
352	Adak	Adak SA 82 NSGA P80/P81 Buildings	409	Anchorage	Alaska Electroplating & Bumper Rpr.
353	Adak	Adak SA 80 Steam Plant 4	410	Anchorage	Chugach Submarine Pirelli Cable #10
354	Adak	Adak Yakutat Hanger UST T2039A	411	Anchorage	Greatland Auto Service
355	Adak	Adak SWMU 52 LORSTA Transmitter USTs	412	Anchorage	Rogers & Babler Inc.
356	Adak	Adak ANT 1-4 Antenna Field USTs	413	Anchorage	Chugach Electric University Substn.
357	Adak	Adak NMCB Building T-1416 Expanded Area	414	Anchorage	Chugach Electric Operation Yard
358	Adak	Adak Boy Scout Camp UST BS-1	415	Anchorage	Eastside Automotive
359	Adak	Adak SA 80 Steam Plant 4	416	Anchorage	Dynair Services Inc.
360	Adak	Adak Tanker Shed UST 42494	417	Anchorage	Stephen Residence
361	Akutan	Empress Hilton Barge	418	Anchorage	Vern Dunham's Asphalt Maint/Siefker
362	Alakanuk	Alakanuk Power Plant	419	Anchorage	
363	Allakaket	Allakaket Airport Apron	420	Anchorage	Hirsch Porsche/Audi Repair Liquid Air Inc.
364	Amchitka	Eareckson Air Station ST32	421	Anchorage	Northern Air Cargo Incorporated
365	Amchitka		422	Anchorage	Alaska Vehicle Accessories
366	Amchitka	Eareckson Air Station ST33 Eareckson Air Station ST34	423	Anchorage	Residence - 16861 Nickleen Drive
			424		
367	Amchitka	Eareckson Air Station ST37		Anchorage	Liberty Circle Condominium
368	Amchitka	Eareckson Air Station ST38	425	Anchorage	Weaver Brothers
369	Amchitka	Eareckson Air Station ST40	426	Anchorage	AHFC Properties - 11th Avenue HHOT
370	Amchitka	Eareckson Air Station ST41	427	Anchorage	ARRC Ship Creek HOT
371	Amchitka	Eareckson Air Station ST42	428	Anchorage	ADOT&PF Right-of-Way
372 373	Amchitka	Eareckson Air Station ST43	429	Anchorage	AHFC Properties - East 64th Avenue
374	Amchitka	Eareckson Air Station ST08	430	Anchorage	Former Asphalt Yard
375	Amchitka	Eareckson Air Station SS13	431	Anchorage	Former Machine Shop
376	Amchitka	Eareckson Air Station OT30	433	Anchorage	ASD Whaley Center Addition
377	Amchitka	Eareckson Air Station SS47	434	Anchorage	Five F Inc.
	Amchitka	Eareckson Air Station OT19		Anchorage	K & D Auto Service
378	Amchitka	Eareckson Air Station LF16	435	Anchorage	F.S. Air Service
379	Amchitka	Eareckson Air Station SS22	436	Anchorage	MarkAir - Anchorage 2
380	Amchitka	Eareckson Air Station SS04	437	Anchorage	FAA Anchorage Merrill Tower
381	Amchitka	Eareckson Air Station SS17	438	Anchorage	AHFC Properties - Porter Street HOT
382	Amchitka	Eareckson Air Station SS31	439	Anchorage	Sig Wold Transfer & Storage
383	Amchitka	Eareckson Air Station ST36	440	Anchorage	AMFAC Warehouse
384	Amchitka	Eareckson Air Station LF27	441	Anchorage	Mufflers Alaska
385	Amchitka	Eareckson Air Station SS11	442	Anchorage	Alaska Hydraulics
386	Amchitka	Semisopochnoi Island	443	Anchorage	Tudor Center Vacant Land Tract C-2
387	Amchitka	Eareckson Air Station ST45	444	Anchorage	Industrial Lots
388	Amchitka	Eareckson Air Station OT21	445	Anchorage	East End of Runway 6, AIA
389	Amchitka	Eareckson Air Station SS06	446	Anchorage	AIA West End Runway 6 R 6 L
390	Amchitka	Eareckson Air Station SS20	447	Anchorage	Best Mini Storage
391	Amchitka	Eareckson Air Station OT49	448	Anchorage	FAA Anchorage Turnagain Loc. RW6-L
392	amchitka	Eareckson AS - Tank ID 753-4/#60	449	Anchorage	FAA Anchorage Surveillance Radar
393	amchitka	Eareckson AS - Tank 702-1/#77	450	Anchorage	FAA Anchorage Old FSS Merrill Field
394	Anaktuvuk Pass	Anaktuvuk Pass Power Plant	451	Anchorage	Pool Arctic Alaska - North C
395	Anaktuvuk Pass	Alyeska PS 04 Fuel Island Area	452	Anchorage	Columbus Distributing - E. 1st Ave.
396	Anaktuvuk Pass	Alyeska Galbraith Airport Generator	453	Anchorage	Golden North Van Lines
397	Anaktuvuk Pass	Chevron Tigkukpuk #1	454	Anchorage	Wilbur's Inc.
398	Anaktuvuk Pass	FAA Umiat - NDB Beacon	455	Anchorage	AIA North Airpark Block 20 Lot 4
399	Anaktuvuk Pass	AT&T Alascom TAPS Repeater Slope	456	Anchorage	MOA Heritage Land Bank Parcel 3-007

No.	Location	Site Name	No.		Site Name
457	Anchorage	Parcel Spill, Potter Marsh Area	514	Anchorage	Former "A" St. Alignment Center
458	Anchorage	Former United Lumber Supply	515	Anchorage	Princess Tours Former Bus Barn Fac.
459	Anchorage	Red Ram Motor Lodge	516	Anchorage	Container Specialties of Alaska
460	Anchorage	Geosearch	517	Anchorage	Alaska Club Partners
461	Anchorage	Residence - Old Seward Highway	518	Anchorage	AKARNG Kulis ANG AST No. 1
462	Anchorage	Magnum Marine of AK Murray Subd.	519	Anchorage	Marriott Hotel
463	Anchorage	Emma Ronholdt	520	Anchorage	Residence - Parrott
464	Anchorage	Automatic Welding & Supply	521	Anchorage	Woods Motel/Grizzly Inn
465	Anchorage	C Street Auto Drum Dump - Spyglass	522	Anchorage	Machine Shop Drum Storage Area
466	Anchorage	Avis Rent-A-Car	523	Anchorage	Rock Partners - East 1st Avenue
467	Anchorage	AIA Walker Pre-Flight Area	524	Anchorage	Anchorage Police Department
468	Anchorage	Point Woronzof Remote Trans. / Rec.	525	Anchorage	Western Utility Supply Company
469	Anchorage	Williams Sublease Port of Anchorag	526	Anchorage	Asay Trucking
470	Anchorage	Miley Drive Residence	527	Anchorage	Merrill Field Heating Oil Tank
471	Anchorage	ADOT&PF Abbott Road Realignment	528	Anchorage	7th Avenue and C Street Parking Lot
472	Anchorage	Cinnabar Loop Drums	529	Anchorage	Fuller O'Brien Warehouse
473	Anchorage	Mutual of New York	530	Anchorage	AKARNG CSMS Main Yard
474	Anchorage	BPX Transfer Yard	531	Anchorage	Grand Auto Store #217
475	Anchorage	Brett Mason Residence	532	Anchorage	Muldoon Elementary School
476	Anchorage	Former Icicle Seafood Unreg. UST	533	Anchorage	Lathrop Tanks
477	Anchorage	Former Auto Shop	534	Anchorage	Mt. McKinley Fence Company
478	Anchorage	ASD Campbell Elementary School	535	Anchorage	MOA New LNG Fueling Facility
479	Anchorage	Gambell and E 94th Avenue Fill Site	536	Anchorage	Willard Law Building UST
480	Anchorage	MOA Road Construction & Improvement	537	Anchorage	Johnson's Tire Service
481	Anchorage	Saunders Properties 36th & Denali	538	Anchorage	ASD East High School Bunker C Tank
482	Anchorage	Vandemere Trailer Park HHO	539	Anchorage	Post Road Surface Stain
483	Anchorage	FAA Anchorage Center Spill	540	Anchorage	Wharton Mobile Home Park
484	Anchorage	Little Rabbit Cr. Drums Orphan Site	541	Anchorage	Firestone Shop
485	Anchorage	Former Spruce Park Auto Body	542	Anchorage	Lake Otis Gravel Pit
486	Anchorage	Residence - 6-Plex UST	543	Anchorage	Kincaid Estates (Former Sand Lake Gravel Pit)
487	Anchorage	Grace Drilling Co., Former	544	Anchorage	Carl's Excavating
488	Anchorage	ADOT&PF North Air Park Lease Area	545	Anchorage	Rasmussen's Asphalt Maintenance
489			546	Anchorage	Southcentral Foundation
490	Anchorage Anchorage	AIA - Sand Lake Road Soil Stockpile	547	Anchorage	
491	Anchorage	AIA North Airpark Block 27 Lot 5 Martech USA, Inc.	548		Interstate Brands Corporation
492		· · · · · · · · · · · · · · · · · · ·	549	Anchorage	Williams Express # 5010 HOT
492	Anchorage	Former Auto Repair Shop	550	Anchorage	LaHonda Mobile Home Park  NPS Anchorage HQ Building
493	Anchorage	Ugly Brothers Salvage Yard		Anchorage	
	Anchorage	Safehaven Inc. HOT	551	Anchorage	AH Partnership
495	Anchorage	Key Bank Property	552	Anchorage	Alaska Construction & Engineering
496	Anchorage	ACS O'Malley Subdivision	553	Anchorage	Kareen Residence
497	Anchorage	Denali Towers	554	Anchorage	APU Maintenance Facility
498	Anchorage	Former Anchorage Auto Electric	555 556	Anchorage	Columbus Distributing - King Street
499	Anchorage	Boomerang, Inc. / Rockford Corp.		Anchorage	Silverado Subdivision HOT
500	Anchorage	Estate of Donald Storm	557	Anchorage	Ship Creek Constructors
501	Anchorage	Grand Auto Store #222	558	Anchorage	Lore Road Park & Store Inc.
502	Anchorage	ACS Rabbit Creek Wire Facility	559	Anchorage	Creekside Lot 17
503	Anchorage	Alaska Skycraft Company	560	Anchorage	APU Class V Injection Well
504	Anchorage	FAA Anchorage Logistics Complex	561	Anchorage	Former AAA Storage
505	Anchorage	Former Residence	562	Anchorage	Brookside Manor Mobile Home Park HOTs
506	Anchorage	Kubick Bankruptcy Trustee	563	Anchorage	Harmon Excavating, Inc.
507	Anchorage	Brown's Point Cottage #1 - Heat Oil	564	Anchorage	Nordic Ski Club Maintenance Shop ASTs
508	Anchorage	Brown's Point Cottage #2 - Heat Oil	565	Anchorage	Tract A, King Street Industrial Park Subdivision
509	Anchorage	Alaska Petroleum Contractors	566	Anchorage	Inlet Petroleum, Inc.
510	Anchorage	Tudor Road Dimond Z	567	Anchorage	Alaska Brick Property
511	Anchorage	Sahlberg Equipment, Inc.	568	Anchorage	Took A Look Sales HOT
512	Anchorage	Halliburton Energy Services -Anch.	569	Anchorage	Residence - 2606 W 29th Avenue HHOT
513	Anchorage	Budget Car and Truck Rental HOT	570	Anchorage	Residence - 6825 Waterfall Drive HHOT

No.	Location	Site Name	No.	Location	Site Name
571	Anchorage	Alaska Power Admin E. Northern Lights Substa.	628	Anchorage	Sheraton Anchorage Hotel
572	Anchorage	Residence - 2604 West 33rd Avenue HHOT	629	Anchorage	UAA Science Building 2000 gallon diesel tank
573	Anchorage	Residence - 819 Nelchina Street HHOT	630	Anchorage	AWWU Pump Station #30
574	Anchorage	Martin Arms Apartments	631	Anchorage	F.S. Air Service
575	Anchorage	Former Hanna Dimond Car Wash	632	Anchorage	Nye Frontier Toyota, Inc.
576	Anchorage	Daily International	633	Anchorage	Federal Communications Commission
577	Anchorage	Dan's Aircraft Repair	634	Anchorage	FCC, 1990 tank pull
578	Anchorage	Chugach Electric Operations Yard	635	Anchorage	Former Discount Tire
579	Anchorage	MOA - Sullivan Arena	636	Anchorage	AT&T Alascom Anchorage Multi-Purpose Bldg
580	Anchorage	Alaska Airlines - Air Cargo Hanger, 1000 gal	637	Anchorage	Department of Public Safety
581	Anchorage	ASD Denali Elementary School	638	Anchorage	56th Avenue Partnership / Locher
582	Anchorage	ARRC Corp Redevelopment	639	Anchorage	ADOT&PF - 20,000 gal generator tank
583	Anchorage	CIRI HQ Building	640	Anchorage	Alyeska Bldg 1815 S. Bragaw, 3000 gl diesel tank
584	Anchorage	Former Big Reds Flying Service	641	Anchorage	Texaco - Sand Lake
585	Anchorage	Lake Hood Tie Down 123	642	Anchorage	Courtneys Service Station
586	Anchorage	Moa - Fire Station #6	643	Anchorage	Eastside Automotive
587	Anchorage	AIA DOT/PF Tank #3	644	Anchorage	UAA - Energy Module Building #2
588	Anchorage	American North Site	645	Anchorage	Hacor Flight Kitchen
589	Anchorage	KULIS ANG Tank 45-4	646	Anchorage	Greatland Auto Service
590	Anchorage	University Center Mall	647	Anchorage	Quick Tow
591	Anchorage	LeFever Property Lot 3, Block 27A	648	Anchorage	Alaska Pacific University - APU
592	Anchorage	Thrifty Car Rental, 1000 gallon used oil tank	649	Anchorage	Georges Market
593	Anchorage	Spring Hill Elementary	650	Anchorage	MOA SWS CTS 500 gal ow sep tank
594	Anchorage	Northwest Airlines	651	Anchorage	Cole's Laundry
595	Anchorage	Municipal Light and Power	652	Anchorage	UAA Short & Allied Health Bldg 500 Gl diesel tk
596	Anchorage	Municipality Light and Power Plant II, Unit 5 tank	653	Anchorage	Anchorage Toll Center
597	Anchorage	AWWU Point Woronzof	654	Anchorage	Harvester School
598	Anchorage	ASD King Career Center	655	Anchorage	B & L 4th Avenue Service
599	Anchorage	ASD Student Nutrition	656	Anchorage	Providence Hospital (formerly)
600	Anchorage	ARRC 800 Delaney St Site	657	Anchorage	Jacks Market Park Place Partnership
601	Anchorage	ARRC 786 Delaney St	658	Anchorage	Texaco - #24 Y & B
602	Anchorage	Chevron #0148, 2003 contamination	659	Anchorage	Galco Store/Spenard Builders Supply
603		Anchorage Water and WWr Utility Pump Sta. 20	660		Hegedus & Sons Firestone
604	Anchorage Anchorage		661	Anchorage Anchorage	Robo Carwash
605		Municipal Light and Power Plant II, Unit 7 tank  Bartlett High School	662		Firestone Store #08F1 Auto Service Former Store
606	Anchorage		663	Anchorage	
607	Anchorage	Alaska Bush Carrier	<b></b>	Anchorage	Columbus Distributing
	Anchorage	Northwood Elementary School	664	Anchorage	DFS, POA Tank 20-631
608	Anchorage	Lake Hood Tie down 186	665	Anchorage	Former Chevron - #6378
609	Anchorage	Chevron #20-6580	666	Anchorage	Tope Equipment Rental
610	Anchorage	Ahrocko Duilding 1815 S. Prograv 1500 gollen tonk	667	Anchorage	Fraley Service & Rental Yard
611	Anchorage	Alyeska Building 1815 S. Bragaw 1500 gallon tank	668	Anchorage	Tesoro - Tommys Convenience store
612	Anchorage	Enstar Natural Gas Bldg 1000 gl diesel UST	669	Anchorage	Consolidated Freightways
613	Anchorage	Ketchum Air Service Tanks 1,2,3	670	Anchorage	Alaska Helicopters, Inc.
614	Anchorage	Denali Elementary School Tank #3	671	Anchorage	Alaska Terminals Maintenance
615	Anchorage	Double J Leasing former Performance Center	672	Anchorage	Coastal Tire
616	Anchorage	Take Flight Alaska	673	Anchorage	AAA Plumbing
617	Anchorage	DESCO - 4305 Greenland Drive	674	Anchorage	Alaska USA Federal Credit Union
618	Anchorage	Take Flight Alaska, 10,000 gl 100LL Avgas tank	675	Anchorage	House of Harley
619	Anchorage	Pepsi Cola Whse-Truck Maint. Shop Oil Tks	676	Anchorage	Carlile Trucking
620	Anchorage	Viking Freight	677	Anchorage	FAA - Point Woronzof Remote Trans/Rec
621	Anchorage	D.J. Alaska Rental	678	Anchorage	POA - Administration Building
622	Anchorage	UAA Aviation Technology Center	679	Anchorage	EERO Volkswagen
623	Anchorage	Alaska Club	680	Anchorage	Kulis ANG -
624	Anchorage	USKH Bldg 1000 gl and 1500 gl Gasoline USTs	681	Anchorage	AKARNG Armory - Anchorage
625	Anchorage	MOA - Anchorage Police Department	682	Anchorage	UAA - Hartlieb Building
626	Anchorage	MOA - AWWU Well #14	683	Anchorage	Hanaman Warehouse
627	Anchorage	Standard Steel Yard, Tank #1	684	Anchorage	Bernard Vockner Fueling tank

No.	Location	Site Name	No.	Location	Site Name
685	Anchorage	B & H Properties Warehouse	742	Anchorage	Lake Hood Tie Down 415
686	Anchorage	Enstar Natural Gas Company Building	743	Anchorage	Lake Hood Tie Down 82
687	Anchorage	MOA - Fire Station # 1	744	Anchorage	MOA Firestation N0 9
688	Anchorage	Cokers Machine Shop	745	Anchorage	Alyeska Air Service
689	Anchorage	Teachers Retirement	746	Anchorage	Lake Hood Tie Down 129
690	Anchorage	Sears Roebuck & Company	747	Anchorage	Lake Hood Tie Down 416
691	Anchorage	Elstad tie-down and refueling area Lake Hood 818	748	Anchorage	Chevron #9171 (Former)
692	Anchorage	Aeromap/Air Photo Station	749	Anchorage	Northstore Ventures - (7-11) #59
693	Anchorage	ASD Bear Valley Elementary School	750	Anchorage	AIA - Hertz Maintenance Facility
694	Anchorage	Alaska Airlines - Anchorage Headquarters	751	Anchorage	Kodiak Oilfield Haulers
695	Anchorage	Great Land Directional Drilling	752	Anchorage	MarkAir - AIA
696	Anchorage	Chevron - Former #1893 - 799 W Northern Lights	753	Anchorage	Kulis ANG - Ust #45-1 RI
697	Anchorage	McDonald Industries Building	754	Anchorage	Kulis ANG - Base, #00037-1
698	Anchorage	Brunquist Tie Down	755	Anchorage	Craig Taylor Equipment Company
699	Anchorage	Tesoro - Northstore #61	756	Anchorage	Chevron - #7764
700	Anchorage	United Parcel Service	757	Anchorage	Kulis ANG - Base, #0009-1
701	Anchorage	Alaska Surgery Center	758	Anchorage	Suburban Propane Sales -Rampart Dr.
702	Anchorage	Alaskan Paint Manufacturing Company	759	Anchorage	USSBA - Den Tech Equipment Yard
703	Anchorage	Providence Hospital Imaging Center	760	Anchorage	Liquor Store (Formerly)
704	Anchorage	Favco Incorporated	761	Anchorage	Kulis ANG - Base
704	Anchorage	MOA - Fire Station #5	762	Anchorage	Interior Telephone Company
706	Anchorage	Lake Hood Associates Jill Hillborn	763	Anchorage	Hobbs Industries Power Plant
707	Anchorage		764	Anchorage	Anderson Trucking
707		Smith Tractor GSA Motor Pool	765		ASD Mears Junior High School
709	Anchorage		766	Anchorage	
710	Anchorage	Woodard Construction Company Office	767	Anchorage	Ed Young
711	Anchorage	Tudor Car Wash	768	Anchorage	Sunrise Bakery
712	Anchorage Anchorage	Kehls Forest Lawn Mortuary  Quik Lube - Muldoon (formerly)	769	Anchorage Anchorage	Sisters Construction Continental Motors
713	Anchorage	`	770		Alaska USA Federal Credit Union
714		Noah Marine Incorporated	771	Anchorage	
715	Anchorage	Vern Air	772	Anchorage	AMP Warehouse
716	Anchorage	Lasertech Alaska	773	Anchorage	Kenai Supply Hardware
717	Anchorage	USPS - Vehicle Maintenance Facility	774	Anchorage	MOA - AWWU Pump Station #2
718	Anchorage	First National Bank of Anchorage Data Center	775	Anchorage	Old Qwik Stop Lake Hood Tie Down 163
719	Anchorage	Lone Star Northwest Cement Number 1	776	Anchorage	
720	Anchorage	Texaco - #61 Alaska Native Medical Center	777	Anchorage	Lake Hood Tie Down 503
721	Anchorage	Private Float Plane Fuel Dock 3415 Lakeside Drive	778	Anchorage	Alaska Energy Building
722	Anchorage		779	Anchorage	Grand Auto #217
	Anchorage	Chevron - #0148 Downtown - E 6th Ave	780	Anchorage	Princess Tours Maintenance Facility
723	Anchorage	Arctic Warehouse		Anchorage	Lake Hood Tie Down 521
724	Anchorage	Mini -Q Lube #1070 Dimond	781	Anchorage	Lake Hood Tie Down 708
725	Anchorage	International Aviation Service, Incorporated	782	Anchorage	Lake Hood Tie Down 76
726	Anchorage	Lake Hood Tie Down 412	783	Anchorage	Lake Hood Tie Down 106
727	Anchorage	Lake Hood Tie Down 515		Anchorage	Warning Lites of Alaska
728	Anchorage	Lake Hood Tie Down 620	785	Anchorage	Enstar Warehouse
729	Anchorage	Calais Company	786	Anchorage	Alaska Industrial Development Association
730	Anchorage	Lake Hood Tie Down 800	787	Anchorage	Resolution Trust Corp.
731	Anchorage	DHSS - Alaska Psychiatric Institute	788	Anchorage	FAA - AIA - East end of Runway 6
732	Anchorage	Lake Hood Tie Down 613	789	Anchorage	UAA - Building J (used oil tanks)
733	Anchorage	Lake Hood Tie Down 96	790	Anchorage	FAA - AIA W end Runway 6 R 6 L, Anch Int Air
734	Anchorage	Lake Hood Tie Down 414	791	Anchorage	Alaska Sales & Service Truck Center
735	Anchorage	Air Land Transport, Inc.	792	Anchorage	Rainproof Roofing Company
736	Anchorage	Don Hilligas	793	Anchorage	FAA - AIA - Turnagain Localizer, Runway 6-L
737	Anchorage	Nissan/Jeep dlrshp (Culhane, Tudor, Old Seward)	794	Anchorage	Lake Hood tie Down 420
738	Anchorage	K & L Distributors	795	Anchorage	Lake Hood Tie Down 802
739	Anchorage	GCI Warehouse	796	Anchorage	FAA - AIA - Airport Surveillance Radar, Anch.
740	Anchorage	Arrow Moving & Storage	797	Anchorage	Yukon Equipment Incorporated
741	Anchorage	Lake Hood Tie Down 102	798	Anchorage	MOA - Anchorage Telephone Utility

		G1: 37	7		Ordered Alphabetically by Location
No.	Location	Site Name	No.	Location	Site Name
799	Anchorage	Merrill Field Flight Service Statio	856	Anchorage	USPS - Anchorage General Mail Facility
800	Anchorage	FAA - Anchorage Air Route Traffic Control Ctr	857	Anchorage	AIA - Seair Alaska Airlines / Sea Airmotive
801	Anchorage	Anchorage Baptist Temple Church	858	Anchorage	Commercial Site Cinnabar Lp.
802	Anchorage	H H Air Service/Eddco Incorporated	859	Anchorage	Lake Hood Tie Down 167
803	Anchorage	Stepp Brothers Lincoln Mercury	860	Anchorage	Frontier Transportation
804	Anchorage	Allen & Peterson	861	Anchorage	Brown and Root
805	Anchorage	Alaska Import Auto Center	862	Anchorage	Carr Gottstein Warehouse
806	Anchorage	Alyeska Pipeline Company	863	Anchorage	Lake Hood Tie Down 68
807	Anchorage	Bob Benson Trucking	864	Anchorage	International In-flight Catering Company
808	Anchorage	Alyeska Pipeline Company - Site #2	865	Anchorage	City Electric Incorporated
809	Anchorage	Chevron - Renners Full Service	866	Anchorage	Williams Express Store - Jake Hess
810	Anchorage	ERA Helicopters Merrill Field Facility	867	Anchorage	AKARNG Armory - CSMS MATES Facility
811	Anchorage	Rampart Property	868	Anchorage	Lake Hood Tie Down 142
812	Anchorage	Providence Hospital Emergency Generator	869	Anchorage	Lake Hood Tie Down 157
813	Anchorage	MOA - Merrill Field Airport Equipment Storage	870	Anchorage	Lake Hood Tie Down 159
814	Anchorage	Rogers Electric Yard (formerly)	871	Anchorage	Alaska Sales and Service, Tk #6, 1000 gal used oil
815	Anchorage	Kulis ANG - Diesel UST #00045-2	872	Anchorage	Continental Motors 6239
816	Anchorage	Kulis ANG - #00021-1	873	Anchorage	United Lumber Company Incorporated
817	Anchorage	Took A Look Sales	874	Anchorage	Continental Motors 6255
818	Anchorage	ARCO Towers Office Building	875	Anchorage	Central Plumbing and Heating
819	Anchorage	Anchorage Refuse	876	Anchorage	Petro Products
820	Anchorage	Snow White Cleaners	877	Anchorage	Coexco Incorporated Construction Yard
821	Anchorage	Tiger Trust BLDG (Earl's Chevron RV Center)	878	Anchorage	Warehouse/Office Complex
822	Anchorage	Smyth Movers Warehouse	879	Anchorage	Halliburton Geophysical Services Incorporated
823	Anchorage	NAPA Auto Supply	880	Anchorage	Lake Hood Tie Down 176
824	Anchorage	Goodyear Tire Store	881	Anchorage	Lake Hood Tie Down 191
825	Anchorage	Stepp Brothers Lincoln Mercury Maint. Garage	882	Anchorage	Lake Hood Tie Down 405
826	Anchorage	MOA - Maintenance Facility	883	Anchorage	Lake Hood Tie Down 410
827	Anchorage	Central Environmental Building, Inc	884	Anchorage	Lake Hood Tie Down 501
828	Anchorage	AIA Tank #10- DOT&PF	885	Anchorage	Lake Hood Tie Down 516
829	Anchorage	Pac-Rim Construction Office/Warehou	886	Anchorage	Reeve Alaska Airmotive
830	Anchorage	Kulis ANG - Base #00004-1	887	Anchorage	LK Comstock and Company
831	Anchorage	National Bank of Alaska	888	Anchorage	ANG- Jewel Lake Armory
832	Anchorage	Alcan Electric	889	Anchorage	Youngs Auto Parts & Service
833	Anchorage	FDIC - Superior Mill Works	890	Anchorage	Seven Eleven #77 Government Hill TraCen
834	Anchorage	Renners #2	891	Anchorage	Westours Bus Maintence Facility
835	Anchorage	DHSS - McLaughlin Youth Center	892	Anchorage	Lake Hood Tie Down 607
836	Anchorage	KFQD Radio Station	893	Anchorage	Lake Hood Tie Down 616
837	Anchorage	Jayhawk Air	894	Anchorage	Lake Hood Tie Down 404
838	Anchorage	Enstar Spenard Rd site	895	Anchorage	Lake Hood Tie Down 525
839	Anchorage	Dept. of Revenue - Hickel, Tract B	896	Anchorage	Property - 315 E 1st Avenue
840	Anchorage	KENI Radio Station	897	Anchorage	Captain Cook Travel
841	Anchorage	Denali Hotel Bert Smith Property - Downtown	898	Anchorage	Mantech Property
842	Anchorage	Sears Roebuck & Company Store	899	Anchorage	Texaco - #75
843	Anchorage	Paratex Pied Piper Pest Control	900	Anchorage	FAA - Lake Hood Abandoned Comm Facility
844	Anchorage	Drivetrain Distributors of Alaska	901	Anchorage	Arctic Speedy Auto Glass (Former Chevron)
845	Anchorage	Alaska Sales & Service, Inc.	902	Anchorage	OMalley Airstrip
846	Anchorage	Vehicle Facility on Dowling Road	903	Anchorage	Lake Hood Tie Down 623
847	Anchorage	ARRC - Warehouse Avenue	904	Anchorage	Lake Hood Tie Down 713
848	Anchorage	Barretts Office Supply	905	Anchorage	Lake Hood Tie Down 12
849	Anchorage	Anchorage Clean Sweep	906	Anchorage	Lake Hood Tie Down 79
850	Anchorage	AIA - SOA/Dept of Public Safety (PS Hanger)	907	Anchorage	Lake Hood Tie Down 806
851	Anchorage	M-B Contracting Company	908	Anchorage	Aero Twin Hanger
852	Anchorage	Distinctive Auto Body	909	Anchorage	Alaska Mechanical Incorporated
853	Anchorage	AIA - Budget Rent-A-Car	910	Anchorage	Baileys Rent All (Formerly)
854	Anchorage	Suburban Propane - Mountain View Dr.	911	Anchorage	Renners Gas & Save #3
855	Anchorage	Howard Cooper Construction Company	912	Anchorage	Lake Hood Tie Down 816

No.	Location	Site Name	No.	Location	Site Name
913			970	Anchorage	Lake Hood Tie Down 704
913	Anchorage	Lake Hood Tie Down 6 Chris Berg Incorporated	970	Anchorage	Lake Hood Tie Down 704  Lake Hood Tie Down 711
914	Anchorage		971		
915	Anchorage	Weatherford US Incorporated Lake Hood Tie Down 20	972	Anchorage	Lake Hood Tie Down 715  MOA - Russian Jack Greenhouse
917	Anchorage		973	Anchorage	
<b></b>	Anchorage	Lake Hood Tie Down 30		Anchorage	Tesoro - Northstore #55
918	Anchorage	Lake Hood Tie Down 37	975	Anchorage	Lake Hood Tie Down 513
919	Anchorage	Lake Hood Tie Down 45	976	Anchorage	Lake Hood Tie Down 523
920	Anchorage	Lake Hood Tie Down 49	977	Anchorage	Lake Hood Tie Down 720
921	Anchorage	Lake Hood Tie Down 61	978	Anchorage	Lake Hood Tie Down 804
922	Anchorage	Lake Hood Tie Down 65	979	Anchorage	Lake Hood Tie Down 809
923	Anchorage	Lake Hood Tie Down 75	980	Anchorage	Lake Hood Tie Down 819
924	Anchorage	Lake Hood Tie Down 111	981	Anchorage	Lake Hood Tie Down 506
925	Anchorage	Lake Hood Tie Down 184	982	Anchorage	Chevron - #96585 (former)
926	Anchorage	Lake Hood Tie Down 85	983	Anchorage	Merril Field Old Control Tower
927	Anchorage	Lake Hood Tie Down 98	984	Anchorage	Lake Hood Tie Down 603
928	Anchorage	Lake Hood Tie Down 105	985	Anchorage	Lake Hood Tie Down 610
929	Anchorage	Lake Hood Tie Down 134	986	Anchorage	Lake Hood Tie Down 705
930	Anchorage	Lake Hood Tie Down 152	987	Anchorage	Lake Hood Tie Down 712
931	Anchorage	Lake Hood Tie Down 158	988	Anchorage	Lake Hood Tie Down 716
932	Anchorage	Lake Hood Tie Down 164	989	Anchorage	Lake Hood Tie Down 721
933	Anchorage	Lake Hood Tie Down 175	990	Anchorage	MOA - Fire Station #12
934	Anchorage	Lake Hood Tie Down 406	991	Anchorage	Mountain View Armory
935	Anchorage	Lake Hood Tie Down 411	992	Anchorage	Rockford Corporation
936	Anchorage	Lake Hood Tie Down 424	993	Anchorage	Sheet Metal Incorporated
937	Anchorage	Lake Hood Tie Down 510	994	Anchorage	Teamster Building
938	Anchorage	Lake Hood Tie Down 608	995	Anchorage	Adventures Unlimitted
939	Anchorage	Lake Hood Tie Down 622	996	Anchorage	Northward Bound
940	Anchorage	Lake Hood Tie Down 709	997	Anchorage	Communication Building
941	Anchorage	Lake Hood Tie Down 801	998	Anchorage	Branham Air
942	Anchorage	Lake Hood Tie Down 808	999	Anchorage	Sunrise Bakery
943	Anchorage	Lake Hood Tie Down 810	1000	Anchorage	Northshore Aviation
944	Anchorage	Lake Hood Tie Down 805	1001	Anchorage	ADOA - Anchorage Data Center
945	Anchorage	Lake Hood Tie Down 813	1002	Anchorage	Lake Hood Tie Down 3
946	Anchorage	Lake Hood Tie Down 4	1003	Anchorage	Lake Hood Tie Down 177
947	Anchorage	Lake Hood Tie Down 8	1004	Anchorage	Lake Hood Tie Down 178
948	Anchorage	Dryden Instruments	1005	Anchorage	Lake Hood Tie Down 182
949	Anchorage	Lake Hood Tie Down 17	1006	Anchorage	Lake Hood Tie Down 183
950	Anchorage	Lake Hood Tie Down 24	1007	Anchorage	Lake Hood Tie Down 185
951	Anchorage	Lake Hood Tie Down 34	1008	Anchorage	Lake Hood Tie Down 190
952	Anchorage	Lake Hood Tie Down 39	1009	Anchorage	Lake Hood Tie Down 419
953	Anchorage	Lake Hood Tie Down 81	1010	Anchorage	Lake Hood Tie Down 421
954	Anchorage	Lake Hood Tie Down 122	1011	Anchorage	Lake Hood Tie Down 425
955	Anchorage	Lake Hood Tie Down 46	1012	Anchorage	Lake Hood Tie Down 189
956	Anchorage	Alascom - Pedro Dome Relay Station	1013	Anchorage	Lake Hood Tie Down 408
957	Anchorage	Lake Hood Tie Down 53	1014	Anchorage	Lake Hood Tie Down 418
958	Anchorage	Lake Hood Tie Down 64	1015	Anchorage	Lake Hood Tie Down 508
959	Anchorage	Lake Hood Tie Down 70	1016	Anchorage	Lake Hood Tie Down 617
960	Anchorage	Lake Hood Tie Down 77	1017	Anchorage	Lake Hood Tie Down 624
961	Anchorage	Lake Hood Tie Down 518	1018	Anchorage	Lake Hood Tie Down 701
962	Anchorage	Lake Hood Tie Down 601	1019	Anchorage	Lake Hood Tie Down 707
963	Anchorage	Lake Hood Tie Down 83	1020	Anchorage	Lake Hood Tie Down 812
964	Anchorage	Lake Hood Tie Down 87	1021	Anchorage	Lake Hood Tie Down 27
965	Anchorage	Lake Hood Tie Down 95	1022	Anchorage	Lake Hood Tie Down 29
966	Anchorage	Lake Hood Tie Down 100	1023	Anchorage	Lake Hood Tie Down 32
967	Anchorage	Lake Hood Tie Down 110	1024	Anchorage	Lake Hood Tie Down 40
968	Anchorage	Lake Hood Tie Down 512	1025	Anchorage	Lake Hood Tie Down 67
969	Anchorage	Lake Hood Tie Down 606	1026	Anchorage	Lake Hood Tie Down 80
709	Anchorage	Lake 11000 TTE DOWII 000	1020	Anchorage	Lake 11000 TIE DOWII 80

No.	Location	Site Name	No.	Location	Site Name
1027	Anchorage	Lake Hood Tie Down 89	1084	Anchorage	The Frontier Building
1028	Anchorage	Lake Hood Tie Down 91	1085	Anchorage	Tesoro - Northstore #56
1029	Anchorage	Lake Hood Tie Down 94	1086	Anchorage	Coastal Tire Used Oil Tank
1030	Anchorage	Lake Hood Tie Down 104	1087	Anchorage	J&J Building
1031	Anchorage	Lake Hood Tie Down 107	1088	Anchorage	Former New York Life Building
1032	Anchorage	Lake Hood Tie Down 115	1089	Anchorage	Bradys Floor Covering
1033	Anchorage	Lake Hood Tie Down 125	1090	Anchorage	Clitheroe Center
1034	Anchorage	Lake Hood Tie Down 127	1091	Anchorage	MOA- Z.J. Loussac Library
1035	Anchorage	MOA - SWS Used Oil Transfer UST	1092	Anchorage	MOA - Fire Station #10
1036	Anchorage	Tracey Way Residence	1093	Anchorage	MOA - Public Health Service
1037	Anchorage	Sunrise Distributor	1094	Anchorage	R&M Consulting
1038	Anchorage	AIA - Tank #20	1095	Anchorage	Holiday Payless Car Rental
1039	Anchorage	AIA - Tank #6	1096	Anchorage	Vern Dunham, O'Malley Airsrtip
1040	Anchorage	AIA - Tank #5	1097	Anchorage	Standard Steel & Metals Co.
1041	Anchorage	Johnsons Tire Service	1098	Anchorage	Municipal Light & Power 2, Spill 2
1042	Anchorage	Federal Express (waste oil tank) Airport Road	1099	Anchorage	AIA Fire Training Pits
1043	Anchorage	USPS - VMF (west tanks)	1100	Anchorage	Defense Energy Support Pt-Anchorage
1044	Anchorage	Ketchum Air Service Tanks 4 & 5	1101	Anchorage	Municipal Light & Power Fmr Storage
1045	Anchorage	Village Aviation	1101	Anchorage	Grand Auto Store #225
1046	Anchorage	Acura of Anchorage	1102	Anchorage	Used Oil Dump Site
1047	Anchorage	Cinnabar Loop	1103	Anchorage	Development Managers Inc. HOT
1048	Anchorage	MOA - Egan Center	1105	Anchorage	Columbus Distributing - E. 1st Ave.
1049	Anchorage	Last Detail Shop	1106	Anchorage	Quality Transmission
1050		Stephans Tool Rental	1107	Anchorage	Alaska Cleaners - Fireweed
1050	Anchorage Anchorage	AIA Lynden Incorporated Facility	1107	Anchorage	ARRC Operations Building
1051	Anchorage	Kulis ANG - UST #00001-2	1108	Anchorage	Pool Arctic Alaska - Silverado
1052			1110		Engine & Gear Co./Works, Inc.
1053	Anchorage	ARRC - 900 Whitney Road (Black Gold Express) Tesoro - Northstore #058	1111	Anchorage	Northern Hydraulics
1054	Anchorage			Anchorage	
1055	Anchorage	Kulis ANG - UST #1-2 and Separator #1-2 Kulis ANG - Bldg 47-1 RI, Diesel Oil UST	1112	Anchorage Anchorage	FBI Building Site ABC Towing/Floyd Carley Property
1056	Anchorage Anchorage	Tesoro - Northstore #067	1113	Anchorage	Sure-Way Incineration
1057	Anchorage	ADOC - Cook Inlet Pretrial Facility	1115	Anchorage	AT&T Alascom Rabbit Creek Repeater
1059		Ditchwitch of Alaska	1116		•
1060	Anchorage Anchorage		1117	Anchorage Anchorage	ABC Towing/Adrian Gray Property NANA/Dynatec-JV
1061		National Bank of Alaska Operations Center	1117		Alano Club of Anchorage
1061	Anchorage	Alaska Diesel Electric Smith Subd	1119	Anchorage Anchorage	North Star Terminal & Stevedore Co.
1063	Anchorage Anchorage	AIA DOT&PF Tank #4	1120	Anchorage	Commerce Building
1063	Anchorage	AIA - Field Maintenance Bldg.	1120	Anchorage	Clitheroe Center
1064		•	1121		Chugach Electric Association Lease
	Anchorage	Anchorage Baptist Temple (Bus Shop)	1122	Anchorage	**
1066	Anchorage	Kulis ANG - UST #3-1	1123	Anchorage Anchorage	Huffman Road Mercury Site
1067	Anchorage	MOA - Anchorage Pioneer Home	1124		Halliburton Energy Services -Anch.
	Anchorage	MOA - MOA Klatt Rd.		Anchorage	Courtney's Tudor Service
	Anchorage	MOA - Spenard Recreation Center		Anchorage	Former Elks Lodge No. 1351
1070	Anchorage	USPS - GMF	1127	Anchorage	Boys & Girls Club
1071	Anchorage	Opportunity Flying Club	1128	Anchorage	Sears Auto Center
1072	Anchorage	PIP Printing	1129	Anchorage	Prescott Equipment - Post Road
1073	Anchorage	Airlift Alaska Merrill Field Hangar	1130	Anchorage	ACS Warehouse
1074	Anchorage	Alaskan Aircraft Engines	1131	Anchorage	Merrill Field Airport HOT - E. 14th
1075	Anchorage	Anchorage Museum of History and Arts	1132	Anchorage	Merrill Field Airport HOT - 15th Av
1076	Anchorage	UAA - Energy Module One Building	1133	Anchorage	NWS Point Campbell Facility
1077	Anchorage	Texaco - #0075	1134	Anchorage	Old Seward Highway Sawmill
1078	Anchorage	DESCO - 4502 Lois Drive	1135	Anchorage	Interstate Exploration
1079	Anchorage	Aviation Wholesale Supply	1136	Anchorage	Allen & Petersen Glass Co.
1080	Anchorage	Northstar Hospital	1137	Anchorage	Dynamic Properties - Spenard Road
1081	Anchorage	ASD Clark Middle School	1138	Anchorage	BHP Steel Building Products
1082	Anchorage	ASD Hanshew Middle School	1139	Anchorage	Spenard Residence
1083	Anchorage	UAA - Aviation Complex, 1991 tank pulls	1140	Anchorage	Lowe's HIW, Inc.

N.T	т	C'A N	N.T.	т .•	Ordered Alphabetically by Location
No.	Location	Site Name	No.	Location	Site Name
1141	Anchorage	MOA City Hall - Hill Building	1198	Anchorage	Holiday Station #610, (Williams Express #5010)
1142	Anchorage	Dowling Investments	1199	Anchorage	Odom Corporation (130 Orca Street)
1143	Anchorage	M-B Contracting East Yard	1200	Anchorage	Holiday Station # 624 (Williams Express #5024)
1144	Anchorage	Bank Building, Former	1201	Anchorage	Williams Express Store #5004
1145	Anchorage	Ptarmigan Terrace UST	1202	Anchorage	Holiday Station Store #601; Formerly WES #5001
1146	Anchorage	Woodland Property	1203	Anchorage	LeFever Property - 4th & Ingra Street
1147	Anchorage	Residence - Pfeil Residence HHOT	1204	Anchorage	ARRC Boiler House (Bldg 29)
1148	Anchorage	Lot 3 Block 47 Original Townsite	1205	Anchorage	AIA Tank #22
1149	Anchorage	Prescott Equipment - Rampart Drive	1206	Anchorage	Alaska Sightseeing Tours Incorporated
1150	Anchorage	L & L Mobile Home Court	1207	Anchorage	Grand Auto #222
1151	Anchorage	Chugach Electric Jewel Lake Substa.	1208	Anchorage	Grand Auto
1152	Anchorage	Residence Alder Drive Anchorage HHOT	1209	Anchorage	Alaska Airlines - AIA - MarkAir
1153	Anchorage	Sadler's Home Furnishings	1210	Anchorage	Lake Aire Complex
1154	Anchorage	AIA Block 16 Lot 11	1211	Anchorage	Former MarkAir Facility
1155	Anchorage	Residence - Coffey Subdivision Lot 2 HOT	1212	Anchorage	Lease Kissee Construction / Diversified Storage
1156	Anchorage	ARRC Water Line Abandonment HOT	1213	Anchorage	C.R. Lewis Company (Gasoline UST)
1157	Anchorage	Residence - 2649 Lake Otis Parkway HHOT	1214	Anchorage	Pepsi Cola Warehouse
1158	Anchorage	Residence - 2667 Northrup Place HHOT	1215	Anchorage	Kulis ANG - Base, #16-1
1159	Anchorage	Former Drum Storage Area - 6131 A Street	1216	Anchorage	Alaska Court System - SOA Court House
1160	Anchorage	Kulis ANG, TANK ET-5 Bldg 17	1217	Anchorage	UAA - Arts Building
1161	Anchorage	Holiday Station #610, (Williams Express #5010)	1218	Anchorage	Aurora North Fuel Sales
1162	Anchorage	LeFever Property Lot 3, Block 27A	1219	Anchorage	Alaska Aviation Heritage Museum
1163	Anchorage	ARRC 1628 Post Rd Site	1220	Anchorage	Waldron Corporation
1164	Anchorage	Municipal Light and Power Plant II, Unit 8 tank	1221	Anchorage	Tesoro - Northstore #15
1165	Anchorage	Hardrives, Inc.	1222	Anchorage	Frontier Construction (formerly)
1166	Anchorage	JimAir, Lake Hood Lease # ADA-05593	1223	Anchorage	Lake Hood Tie Down 88
1167	Anchorage	Federal Express	1224	Anchorage	MOA - Bering Street Maintenance Facility
1168	Anchorage	Tope Equipment 1993 Used Oil TankRemoval	1225	Anchorage	AIA Federal Express
1169	Anchorage	Aero Center Partnership	1226	Anchorage	ADOT&PF Silvertip Station
1170	Anchorage	Alaska Wing CAP, Maintenance Fac., Lake Hood	1227	Anchorage	AIA Tank #23
1171	Anchorage	Holiday Station #608, (Williams Express #5008)	1228	Anchorage	McCrary Lake Hood
1172	Anchorage	Former UNOCAL/Short's Texaco	1229	Anchorage	Kulis ANG Waste Oil & Oil/Water Seps #3-3
1173	Anchorage	Holiday Service #607, (Williams Express #5007)	1230	Anchorage	Quality Transmission
1174	Anchorage	Tesoro - Northstore #2	1231	Anchorage	Alaska Regional Hospital
1175	Anchorage	Lake Hood Air Harbor	1232	Anchorage	Northshore Aviation
1176	Anchorage	Former Northern Hydraulics Ltd	1233	Anchorage	Troy Air Hangar
1177	Anchorage	Holiday Station Store #631, formerly WES #5031	1234	Anchorage	The Hangar Group - 1st Site
1178	Anchorage	Williams Express Store #5015	1235	Anchorage	Tesoro - Northstore #64
1179	Anchorage	ASD Student Transportation Facility	1236	Anchorage	Avis Rent-A-Car -
1180	Anchorage	ARRC - Gold Creek former UST site	1237	Anchorage	Tesoro Northstore # 59
1181	Anchorage	Alamo Rent-A-Car Incorporated	1238	Angoon	AT&T Alascom Angoon Repeater
1182	Anchorage	AAA Plumbing	1239	Angoon	False Island Camp Dump Site
	Anchorage	Alaska News Agency		Angoon	APC - Sitkoh Bay West Side LTF
1184	Anchorage	European Motors	1241	Angoon	Angoon Elementary School UST
1185	Anchorage	Pacific Mitsubishi	1242	Angoon	Angoon Oil and Gas Company
1186	Anchorage	Former Johnson Nissan Jeep/Eagle	1243	Angoon	USFS Appleton Cove LTF
1187	Anchorage	Ride N Shine	1244	Angoon	APC - Sitkoh Bay East Side LTF
1188	Anchorage	Tesoro - Northstore #3	1245	Aniak	Aniak Apartments
1189	Anchorage	Cal Worthington Ford	1246	Aniak	IHS Aniak Clinic
1190	Anchorage	Tudor Car Wash	1247	Aniak	MarkAir Facility - Aniak
1191	Anchorage	Tesoro - Northstore #10	1248	Aniak	Cinnabar Creek Mercury Mine
1192	Anchorage	Air Land Transport, Inc.	1249	Aniak	Alaska Commercial Prop Aniak
1193	Anchorage	Air Van Lines (RP Sumiko Group)	1250	Anvik	ADOT&PF SREB - Anvik
1194	Anchorage	B & B Tool Supply Incorporated	1251	Auke Bay	AT&T Alascom Point Lena Earth Sta.
1195	Anchorage	Williams Express Store #5012	1252	Auke Bay	Bayview Apartments
1196	Anchorage	AIA Troy Air	1253	Auke Bay	ABG Bus Line Facility
1197	Anchorage	MOA - Municipal Light & Power	1254	Auke Bay	Deharts Store - Auke Bay

No.	Location	Site Name	No.	Location	Site Name
1255	Auke Bay	Tlingit Haida Rural Electric Authority Auke Bay	1312	Bettles	TACAN Radar Site
1256	Auke Bay	USCG Point Retreat Light Station	1313	Big Lake	Lot 1, Block 1, Katie Subdivision
1257	Auke Bay	USCG Sentinel Is. Light Station	1314	Big Lake	Big Lake Elementary School
1258	Auke Bay	AT&T Alascom Point Howard Relay	1315	Big Lake	Wasilla Machine Shop Stockpile
1259	Auke Bay	Auke Bay AMHS Terminal	1316	Big Lake	North Shore Business Park
1260	Barrow	Brower Property	1317	Big Lake	Goose Bay Nike Site
1261	Barrow	NARL - Former Dry Cleaning Facility	1318	Big Lake	Lot 1, Splinter Addition Subd.
1262	Barrow	NARL - Radiation Laboratory	1319	Big Lake	Point MacKenzie Rehab. Program Fac.
1263	Barrow	Peard Bay Dewline Site / DERP	1320	Big Lake	Burkeshore Marina Shop
1264	Barrow	Barrow Airport Lease Lot 2A Block 300	1321	Big Lake	Tesoro - Meadowood
1265	Barrow	NARL - Old Waste Disposal Area	1322	Big Lake	ADBR - Big Lake DNR
1266	Barrow	Cape Simpson / DERP	1323	Big Lake	Burkeshore Marina
1267	Barrow	FAA Barrow Vortac Facility	1324	Big Lake	Public Safety Bldg. # 81
1268	Barrow	Barrow Gas Station Tank Farm	1325	Big Lake	Fishers Y UST #3 removal
1269	Beaver	ADOT&PF SREB - Beaver	1326	Big Lake	Big Lake Marine
1270	Bethel	Bethel Fuel Sales Pumphouse	1327	Big Lake	Fishers Big Lake Y
1271	Bethel	Bethel Dump	1328	Buckland	ADOT&PF SREB - Buckland
1272	Bethel	Knik Construction	1329	Cantwell	Valdez Creek Mine - Waste Motor Oil
	Bethel	FAA Bethel Station Tank Farm	1330	Cantwell	Valdez Creek Mine - Collective Areas
1274	Bethel	Owl Street Residence	1331	Cantwell	Valdez Creek Mine - Dam Blow-Out
1275	Bethel	FAA Bethel Station	1332	Cantwell	AT&T Alascom Honolulu Repeater
	Bethel	Bank Stabilization Project	1333	Cantwell	AT&T Alascom Toholulu Repeater  AT&T Alascom Cantwell Repeater
1277	Bethel	USFWS - Yukon Delta NWR Headquarters	1334	Cantwell	ADOT&PF - Chulitna Wayside
1277	Bethel	Robair Repair-Bethel Airport	1335	Cantwell	Tesoro - Tsesyu -Parks Hwy.
1279	Bethel	North Star Gas Company - Bethel - 1998	1336	Cantwell	ARRC - Cantwell Section
1279	Bethel	Yute Air Bankruptcy Properties	1337	Cantwell	ARRC Cantwell Section House
1280		Public Health Service Hospital-Bethel	1337		ADOT&PF - Cantwell Maintenance Station
	Bethel	· · · · · · · · · · · · · · · · · · ·	1339	Cantwell	
	Bethel Bethel	Arctic Circle Air Services - 1994	1340	Cantwell	Reindeer Mountain Lodge
1284	Bethel	Camai Air - Bethel USFWS - Bethel Airport, Tank #1	1340	Cantwell	ADOT&PF - East Fork Maintenance Station Cape Yakataga RRS Septic Sytem
1284	Bethel	DOC Yukon Kuskokwim Correctional Center	1341	Cape Yakataga Cape Yakataga	Icy Bay East Log Camp
1286	Bethel		1342	Cape Takataga Central	BLM Facility - Central
1287	Bethel	IHS YK Delta Reg. Hospital Bethel Bethel BIA Spill - White Alice Tank	1343	Central	ADOT&PF - Central Maintenance Station
1288	Bethel	MarkAir - Bethel	1344	Central	Central Motor Inn
1289	Bethel	Alaska Commercial Prop Bethel	1345	Central	
			1347	Chefornak	Alyeska MP400 Bullet Hole Spill
1290	Bethel	Bethel Fuel Sales			AKARNG Chefornak FSA
	Bethel	ERA Aviation Bethel Airport Fac.	1348	Chenega Bay	Port Ashton Packing Company
1292	Bethel	IHS YK Delta Regional Hospital Bldg. 600 Bethel	1349	Chenega Bay	Chenega Bay Saltery
1293	Bethel	Bethel BIA Headquarters	1350	Chicken Chicken	ADOT&PF SREB - Chicken
1294	Bethel	AT&T Alascom Bethel Earth Station	1351 1352		ADOT&PF - S. Fork M & O Station Facid 1765
	Bethel	Arctic Circle Air Services - 2001		Chignik Lagoon	Chignik Lagoon PTI Central Office
	Bettles	Old Town Bettles Drums	1353	Chignik Lake	Chignik Lake PTI Switch Gear Stn.
	Bettles	FAA Bettles Station VORTAC		Chitina	Powerhouse Fuel Tank Farm
	Bettles	FAA Bettles Station RCAG		Chitina	ADOT&PF - Chitina Maintenance Station
1299	Bettles	FAA Bettles Station NDB	1356	Chugiak	Chugiak Chevron
1300	Bettles	FAA Bettles Station Building 200	1357	Chugiak	Bendle's Road Oiling Facility
	Bettles	FAA Bettles Station Building 101	1358	Chugiak	Chugiak 4-WD Specialties Shop
1302	Bettles	FAA Bettles Station Building 107	1359	Chugiak	Birchwood Airport
	Bettles	FAA Bettles Station Building 108	1360	Chugiak	Richner Road
1304	Bettles	FAA Bettles Station Building 109	1361	Chugiak	ASD Chugiak Elementary School
1305	Bettles	FAA Bettles Station Building 110	1362	Chugiak	Birchwood Methodist Camp
1306	Bettles	FAA Bettles Station Pump House	1363	Chugiak	Kenai Supply Inc., Birchwood
1307	Bettles	New Bettles Airstrip	1364	Chugiak	MOA - Latimer Fire Station
1308	Bettles	Bettles Lodge Block 4, Lots 3A, 4A, 5A, and 7	1365	Chugiak	Chevron - Peters Creek
	D1	Drooks Dongs Assistion	1366	Chugiak	Aviation N. Al Hand Birchwood Airport L19 B100
1309	Bettles	Brooks Range Aviation	1300	Chagiak	Aviation N. Ai Hand Birchwood Airport E17 B100
1309 1310	Bettles Bettles	FAA - Bettles Airport UST# 46-C-1 Pumphouse	1367	Chugiak	ADOT&PF - Chugiak Volunteer Fire Station

No.	Location	Site Name	No.	Location	Site Name
1369	Chugiak	ADNR - Chugach State Pk, Ptarmigan V. Trailhead	1426	Coldfoot	AT&T Alascom TAPS Repeater Margaret Hill
1370	Chugiak	Moose Horn Lodge (Estate of Wm. Knight)	1427	Cooper Landing	Quartz Creek Road Private Property
1371	Chugiak	Civil Air Patrol / Birchwood	1428	Cooper Landing	Sportsman's Lodge
1372	Chugiak	ASD Chugiak High School	1429	Cooper Landing	Sportsman's Lodge
1373	Clam Gulch	Don Thrapp Metal Salvage Burn Site	1430	Cooper Landing	Sunrise Inn
1374	Clam Gulch	Johnson #2 - Kelly Drive Site	1431	Cooper Landing	Cooper Landing Elementary School
1375	Clam Gulch	Ididastop Chevron	1432	Cooper Landing	Hamilton's Place
1376	Clear	Clear AFS Site 04 LF004	1433	Copper Center	Kenny Lake Mercantile
1377	Clear	Clear AFS Site 11 FT010	1434	Cordova	Reluctant Fisherman Inn
1378	Clear	ADOT&PF Clear Airport	1435	Cordova	Reluctant Fisherman Inn Second Site
1379	Clear	Clear AFS Site 20 SS020	1436	Cordova	Copper River Railroad Yard
1380	Clear	Clear AFS Site 19 SD019	1437	Cordova	USCG Cordova Barracks
1381	Clear	Clear AFS Building 85	1438	Cordova	Cordova Harbor Waste Oil Tank - CS
1382	Clear	Clear AFS Building 199	1439	Cordova	Cannery Creek Hatchery HOTs
1383	Clear	Clear AFS Building 200	1440	Cordova	FAA Cordova FLQ Bldg. 100
1384	Clear	AT&T Alascom Clear Repeater	1441	Cordova	USFS Cordova Housing
1385	Clear	AT&T Alascom Birch Creek Repeater	1442	Cordova	Cheryl Page Property
1386	Clear	Clear AFS Site 07 SS007	1443	Cordova	FAA Cordova FLQ Bldg. 105
1387	Clear	Clear AFS Site 07 35007  Clear AFS Site 24	1444	Cordova	FAA Cordova Varehouse #203
1388	Clear	Clear AFS - Bldg 199	1445	Cordova	FAA Cordova Warehouse #205
1389	Clear	Clear Micro Repeater	1446	Cordova	FAA Cordova Bocanzel Tacinty  FAA Cordova Water House Bldg. 601
1390	Clear	Clear AFS - Bldg 253	1447	Cordova	FAA Cordova Water House Blag. 661
1391	Clear	Clear AFS - Bldg 118	1448	Cordova	FAA Cordova Venice Fuel Fully Area  FAA Cordova Station NDB
1392	Clear	Clear AFS - Bldg 116 Clear AFS - Bldg 200	1449	Cordova	FAA Cordova Station NDB FAA Cordova Carpenter's Bldg. 606
1393	Clear	Clear AFS - Bldg 200 Clear AFS - Bldg 85	1450	Cordova	City of Cordova New Office Building
1394	Clear	Clear Sky Lodge	1451	Cordova	FAA Cordova Flight Service Station Building 400
1395	Coffman Cove	Coffman Cove Logging Camp	1452	Cordova	Cordova Airporter
1396	Coffman Cove	Coffman Cove Power Plant	1453	Cordova	Cordova Boat Harbor - harbor waste oil tank
1397	Coffman Cove	Whale Pass Log Transfer Facility	1454	Cordova	Cordova Outboard, Inc.
1398	Cold Bay	Cold Bay MARs Facility	1454	Cordova	USCG - AVSUPFAC Hangar
1399	Cold Bay	Cold Bay Stapp Creek Tank Farm	1456	Cordova	USCG - Aviation Support Facility
1400	Cold Bay	Cold Bay Fort Randall-CWB	1457	Cordova	Alascom ACS Cordova
1401	Cold Bay	Grant Point Road Sinkhole Sheen	1458	Cordova	Cordova Earth Station
1402	Cold Bay	Peninsula Airways, Cold Bay	1459	Cordova	ADOT&PF Cordova Locke Salvage Yard
1402	Cold Bay	Frosty Fuel's Inc Cold Bay	1460	Cordova	FAA Cordova Shop Site Bldg. 304
1404	Cold Bay	AT&T Alascom Cold Bay ES & Camp	1461	Cordova	FAA Cordova MASLR Facility
1405	Cold Bay	ADOT&PF Cold Bay Upper Tank Farm	1462	Cordova	FAA Cordova FLQ Bldg. 104
1406	Cold Bay	ADOT&PF Cold Bay Copper Tank Farm  ADOT&PF Cold Bay Lower Tank Farm	1462	Cordova	FAA Cordova COMSERFAC Lot
1407	Cold Bay		1464	Cordova	Cabin Lake Shop Site
1407	Cold Bay	Cold Bay Frosty Fuel Gas Valve Cold Bay White Alice Com. Site OT01	1464	Cordova	City of Cordova High School
1409			1465		
1410	Cold Bay	Cold Bay Landfill Mile 6 (LF02) Alaska West Transport	1466	Cordova	USCG Sycamore Mooring Oar House HHO UST USCG Cordova AVSUPFAC
	Coldfoot			Craig	
	Coldfoot	Alyeska PS 05 Fuel Island Spill 1		Craig	Polk Inlet Camp
1412	Coldfoot	Alyeska PS 05 Well House Spill	1469	Craig	Craig Administration Building Site
1413	Coldfoot	ADOT&PF Dalton Highway Mile 152.7	1470	Craig	Craig Ranger District Heating Tank
1414	Coldfoot	ADOT&PF Dalton Highway Mile 145	1471	Craig	Port Refugio Logging Camp
1415	Coldfoot	Wiseman Teacher Housing Facility	1472	Craig	AT&T Alascom Craig Relay
1416	Coldfoot	ADOT&PF - Coldfoot M & O Station	1473	Craig	Craig City Shop
1417	Coldfoot	Alyeska Prospect Creek Camp	1474	Craig	Craig Bulk Plant/Wards Cove Packing
1418	Coldfoot	Coldfoot Services	1475	Craig	KPC East Twelvemile Log. Camp
1419	Coldfoot	ADOT&PF Jim River Maintenance Camp	1476	Craig	Haidaway Lodge HOT
1420	Coldfoot	Alyeska PS 05 Fuel Island Spill 2	1477	Deadhorse	Halliburton Geophysical - Deadhorse
1421	Coldfoot	AT&T Alascom TAPS Repeater Atigun	1478	Deadhorse	Aleasco/Deadhorse Lease Tract 69
1422	Coldfoot	AT&T Alascom TAPS Repeater Coldfoot	1479	Deadhorse	Alyeska Dan Creek Spill
1423	Coldfoot	AT&T Alascom TAPS Repeater Eagle	1480	Deadhorse	MarkAir - Deadhorse
1424	Coldfoot	AT&T Alascom TAPS Repeater Galbraith	1481	Deadhorse	Gwydyr Bay South #1
1425	Coldfoot	AT&T Alascom TAPS Repeater Kaaruk	1482	Deadhorse	Milpark Drilling Fluids

No.	Location	Site Name	No.	Location	Site Name
	Deadhorse	Prudhoe Bay Commercial Co. Pad	1540	Deadhorse	Baker Oil Tools - Machine Shop
1484	Deadhorse	Alyeska PS 03 Equip. Shop Diesel	1541	Deadhorse	BPX Hurl State 5-10-13
1485	Deadhorse	Weatherford Pad	1542	Deadhorse	BPX Tract T3-C
1486	Deadhorse	Alyeska PS 01 Tioga Heater Spill	1543	Deadhorse	Rowan Deadhorse Yard Tract 52
1487	Deadhorse	Alyeska PS 03 Mainline Turbine Sump	1544	Deering	Lava Lake / DERP
1488	Deadhorse	Alyeska PS 01 Mainline Turbine Sump	1545	Deering	Deering Old Bulk Fuel Tank Farm
1489	Deadhorse	Brooks Range Supply Store	1546	Delta Junction	Canyon Creek Radio Relay Station
1490	Deadhorse	Alyeska PS 02 Leading Edge Meter	1547	Delta Junction	AHFC Properties - Harper Street
1491	Deadhorse	MarkAir - Deadhorse	1548	Delta Junction	Alyeska PS 09 Fuel Island
1492	Deadhorse	Halliburton Energy Services -Spine	1549	Delta Junction	ADNR Delta Junction Area Forestry
1493	Deadhorse	Halliburton Energy Services -Dalton	1550	Delta Junction	Delta Jct. Micro Repeater
1494	Deadhorse	Alyeska PS 01 Brine Spill	1551	Delta Junction	Gerstle River Relay
1495	Deadhorse	Toolik Federal 1	1552	Delta Junction	Craig Taylor Equipment
1496	Deadhorse	BPX Kuparuk 30-11-13	1553	Delta Junction	Delta Area Forestry Office
1497	Deadhorse	ConocoPhillips West Sak SWPT #1	1554	Delta Junction	Summit Lake Lodge
1498	Deadhorse	Crazy Horse Pad	1555	Delta Junction	Sourdough Fuel
1499	Deadhorse	VECO Drilling Pad, Tracts #22, 23, 24	1556	Delta Junction	Alaska Farmers Cooperative
1500	Deadhorse	Forward Alaska	1557	Delta Junction	Paxson Lodge
1501	Deadhorse	ADNR Childs Pad	1558	Delta Junction	Tanana Trading Post
1502	Deadhorse	BLM Sagwon Airstrip Dump	1559	Delta Junction	J-L Ventures
1503	Deadhorse	Deadhorse Hotel Pad	1560	Delta Junction	Pacific Telecom Delta Junction
1504	Deadhorse	Camco Deadhorse Lease Tract 21	1561	Delta Junction	Black Rapids Micro Repeater
1505	Deadhorse	Dresser Industries	1562	Delta Junction	Donnelly Dome Microwave Repeater Site
1506	Deadhorse	BJ Titan Deadhorse Lease Tract 72A	1563	Delta Junction	ADOT&PF Delta Maintenance Facility
1507	Deadhorse	Crowley Marine Services, Inc. Tracts 59 & 60	1564	Delta Junction	AT&T Alascom Delta Junction Station
1508	Deadhorse	Green Construction Co.	1565	Delta Junction	Alyeska PS 09 Mainline Historical Contamination
1509			1566		2
1510	Deadhorse	Frontier Rock and Sand Pad		Delta Junction	AT&T Alascom TAPS Repeater Donnelly
	Deadhorse	Colville, Inc. (AKA Newco)	1567	Delta Junction	AT&T Alascom TAPS Repeater Nicole Knob
1511	Deadhorse	Cold Weather Contr., B70 L5A	1568	Delta Junction Delta Junction	Chevron - Jacks
1512	Deadhorse	Arctic Coiled Tubing	1569		ADOT&PF - Delta Jct Maintenance Camp
1513	Deadhorse	Alyeska PS 01 Tank 111	1570	Delta Junction	ADOT&PF - TRIMS Maintenance Station
1514	Deadhorse	Alyeska PS 02 D5 Valve Investigat.	1571	Denali Park	AT&T Alascom McKinley Village
	Deadhorse	DNR Lease Tracts 64, 65, & 66B	1572	Denali Park	NPS Denali Nat'l Park HQ Bldg. 21
1516	Deadhorse	Parker Drilling	1573	Denali Park	NPS Denali Nat'l Park C-Camp Auto Shop UIC
1517	Deadhorse	Sea Air Motive Pad (former)	1574	Denali Park	NPS Denali Nat'l Park HQ Bldg. 111
1518	Deadhorse	Alyeska PS 03 Turbine FOA	1575	Denali Park	NPS Denali NP, C-Camp Auto Shop
1519	Deadhorse	Alyeska PS 02 Turbine Fuel Offload.	1576	Denali Park	Denali Air - McKinley Airstrip
1520	Deadhorse	Alyeska PS 03 Fuel Island Area	1577	Denali Park	Denali Wilderness Lodge
1521	Deadhorse	Welex Pad - Remediation	1578	Denali Park	McKinley Mercantile
	Deadhorse	Audi Air	1579	Denali Park	Tesoro - Lynx Creek -Parks Hwy
	Deadhorse	ARCO Geofoam Pad	1580	Denali Park	NPS McKinley Park Airstrip -Denali National Park
	Deadhorse	ConocoPhillips (ARCO) 100% Pad	1581	Denali Park	MCKINLEY VILLAGE LODGE
	Deadhorse	Little Red Services Pad		Dillingham	Moody Oil Sales
	Deadhorse	Airport Lease Property, Lot 2B Block 60		Dillingham	Dillingham Storm Drain - Nushagak E
1527	Deadhorse	Alyeska PS 01 Turbine Fuel Loading	1584	Dillingham	Dillingham Health Clinic
1528	Deadhorse	Conam Construction Pad	1585	Dillingham	Dillingham, City of Public Works
	Deadhorse	Texas Iron Works / Prudhoe Bay Storage	1586	Dillingham	Peter Pan Seafoods-Dillingham
	Deadhorse	Baker Hughes Pad/Tract 29	1587	Dillingham	Stelling Enterprises
	Deadhorse	Baker Oil Tools, Tract 73B - AST Piping Spill	1588	Dillingham	Wren Air, IncDillingham
1532	Deadhorse	ADNR Arctic Wilderness Lodge	1589	Dillingham	Dillingham Convenience Store
1533	Deadhorse	ConocoPhillips Hemi Springs 3	1590	Dillingham	Dillingham City of - Public Safety Building
	Deadhorse	M-I Drilling Fluids Inc.	1591	Dillingham	MarkAir - Dillingham
1534	Deddifforse		1592	Dillingham	Moody Oil Facility
1534 1535	Deadhorse	Udelhoven Mile One Repair Shop	1392		Woody On Facility
1535		Udelhoven Mile One Repair Shop Alyeska PS 03 Tank Farm Liner GWM	1593	Dillingham	Curyung Native Village Council
1535	Deadhorse				
1535 1536	Deadhorse Deadhorse	Alyeska PS 03 Tank Farm Liner GWM	1593	Dillingham	Curyung Native Village Council

NT.	T 4*	C*4. N	NT.	T 4*	Ordered Alphabetically by Location
No.	Location	Site Name	No.	Location	Site Name
1597	Douglas	CBJ - Parks & Recreation	1654	Eielson AFB	Eielson AFB (SER-1) (SS41) Old Hobby Shop
1598	Dutch Harbor	FAA Dutch Harbor Station	1655	Eielson AFB	Eielson AFB (SER-1) (SS64) Trans. Maint.
1599	Dutch Harbor	American President Line Ship Dock	1656	Eielson AFB	Eielson AFB (SER-1) (SS62)Garrison Slough
1600	Dutch Harbor	Frosty Fuels Inc. Dutch Harbor	1657	Eielson AFB	Eielson AFB (OU-4) (SS63)
1601	Dutch Harbor	USPS Dutch Harbor Post Office	1658	Eielson AFB	Eielson AFB (OU-4) (ST27) E-11
1602	Eagle	Old Eagle School Tank Farm	1659	Eielson AFB	Eielson AFB (SER-1) (SS30) Bldg. 2339
1603	Eagle	ADOT&PF - Eagle Station T-237-1C	1660	Eielson AFB	Eielson AFB (SER-1) (SS31) Bldg. 3424
1604	Eagle River	Tweed Excavating	1661	Eielson AFB	Eielson AFB (OU-4) (SS36)
1605	Eagle River	Anderson Brothers Construction	1662	Eielson AFB	Eielson AFB Bldg. 2318
1606	Eagle River	AWWU Regional Park #3	1663	Eielson AFB	Eielson AFB Hangar - Building 1348
1607	Eagle River	Eagle River Road Commercial Site	1664	Eielson AFB	Eielson AFB Bldg. 1340
1608	Eagle River	Residence - 21035 Country View Drive	1665	Eielson AFB	Eielson AFB 2375 T-98 R Bldg. 2375
1609	Eagle River	Gruening Middle School	1666	Eielson AFB	Eielson AFB Wellhouse Bldg. 3408
	Eagle River	Hamann Construction Co Inc	1667	Eielson AFB	Eielson AFB Security Police Bldg. 2222
1611	Eagle River	Rent A Can	1668	Eielson AFB	Eielson AFB Bldg. 1176
1612	Eagle River	MOA - AWWU Well #54	1669	Eielson AFB	Alyeska PS 08 Fuel Truck
1613	Eagle River	MOA - Harry J. McDonald Memorial Center	1670	Eielson AFB	Alyeska PS 08 Tank Farm
1614	Eagle River	Northshore Ventures Eagle River 7-11 #68	1671	Eielson AFB	EIELSON AFB - BLDG. 1300
1615	Eagle River	Spenard Builders Supply Eagle R	1672	Eielson AFB	Eielson AFB - Bldg 2318
1616	Eagle River	ADNR - Eagle River Maintenance Facility	1673	Eielson AFB	Eielson AFB - Hangar - Building 1348
1617	Eagle River	MOA - Fire Station #11	1674	Eielson AFB	Eielson AFB - Bldg 1340
1618	Eagle River	Eagle River Earth Station	1675	Eielson AFB	Eielson AFB - Hanger - Building 1344 Area #2
1619	Eagle River	Tesoro - Eagle River Auto Parts	1676	Eielson AFB	Eielson AFB - Bldg 2375 T-98 R
1620	Eagle River	FDIC - Formerly known as Jones Tool Rental	1677	Eielson AFB	Eielson AFB - Bldg 1437 T-180 R
1621	Eagle River	ADOC - Hiland Mountain Correctional Center	1678	Eielson AFB	Eielson AFB - Bldg 2212 Wellhouse
1622	Eagle River	Tesoro - Northstore #68	1679	Eielson AFB	Eielson AFB - Bldg 1132 Snow Barn
1623	Eagle River	ASD Fire Lake Elementary School	1680	Eielson AFB	Eielson AFB - Bldg 1301
1624	Eagle River	Matanuska Telephone Assn Eagle River CO	1681	Eielson AFB	Eielson AFB - Wellhouse Bldg. 3408
1625	Eagle River	Eagle River Earth Station 5 mile	1682	Eielson AFB	Eielson AFB - Bldg 1176
1626	Eagle River	Enstar - Eagle River Operations	1683	Eielson AFB	Eielson AFB - Bldg 1302
1627	Eagle River	MOA - AWWU Eklutna Treatment Plant	1684	Eielson AFB	Eielson AFB - Bldg 1311
1628	Eagle River	Lazy Mountain Trailer Court	1685	Eielson AFB	EIELSON AFB - BLDG. 1140
1629	Eagle River	Loch Ness Manor Condominium Properties	1686	Eielson AFB	Eielson AFB - BLDG. 4480
1630	Eagle River	Hiland Mountain Correctional Center	1687	Eielson AFB	Eielson AFB -Bldg. 1303
1631	Eagle River	Eagle River Shopping Center	1688	Eielson AFB	EIELSON AFB - BLDG. 3405, 3409, 3411
1632	Egegik	Egegik Alaska General Seafoods Fish Camp	1689	Eielson AFB	EIELSON AFB - BLDG. 3109
1633	Eielson AFB	Eielson AFB (SER-1) (LF05) Landfill	1690	Eielson AFB	Eielson AFB - BLDG. 1206
1634	Eielson AFB	Eielson AFB (SER-1) (LF07) Landfill	1691	Eielson AFB	Eielson AFB (SER-2) (LF01) Landfill
1635	Eielson AFB	Eielson AFB (SER-1) (FT08)	1692	Eielson AFB	Eielson AFB (SER-2) (LF02) Landfill
	Eielson AFB	Eielson AFB (SER-1) (ST12) Bldg. 2351	1693	Eielson AFB	Eielson AFB (SER-2) (LF06) Landfill
1637	Eielson AFB	Eielson AFB (SER-1) (ST15) Fuel Line	1694	Eielson AFB	Eielson AFB (SER-1) (ST16) Spill
1638	Eielson AFB	Eielson AFB (SER-1) (ST17) Canol Pipeline	1695	Elim	Moses Point FUDS
	Eielson AFB	Eielson AFB (SER-1) (SD21)	1696		Elim School
	Eielson AFB	Eielson AFB (SER-1) (SD22)	1697	Elmendorf AFB	Elmendorf SS50 Avgas spill
1641	Eielson AFB	Eielson AFB (SER-1) (SS42)	1698	Elmendorf AFB	Elmendorf ST72 Bldg 16322
1642	Eielson AFB	Eielson AFB (SER-1) (SS47) Com Park. Lot	1699	Elmendorf AFB	Elmendorf ST70 Bldg 23400
	Eielson AFB	Eielson AFB (OU-1) (SS53) Defueling Pump	1700	Elmendorf AFB	Elmendorf ST67 SERA
	Eielson AFB	Eielson AFB (OU-1) (DP54) Blair Lakes Drm	1701	Elmendorf AFB	Elmendorf Bldg 6263
	Eielson AFB	Eielson AFB (SER-2) (DP55) Birch Lakes	1702	Elmendorf AFB	Elmendorf ST64 Bldg 16430
1646	Eielson AFB	Eielson AFB ST59 - Dining Hall	1703	Elmendorf AFB	Elmendorf ST65 Bldg 3784
	Eielson AFB	Eielson AFB (SER-1) (WP60) Bldg. 3360	1704	Elmendorf AFB	Elmendorf ST67 Bldg 11400
	Eielson AFB	Eielson AFB (SER-1) (SD23)	1705	Elmendorf AFB	Elmendorf ST47 Fuel Line
1649	Eielson AFB	Eielson AFB (SER-1) (SD24)	1706	Elmendorf AFB	Elmendorf ST47 SERA JP-4
	Eielson AFB	Eielson AFB (SER-1) (DP28) Fly Ash	1707	Elmendorf AFB	Elmendorf OU4 SS10 Asphalt Drum
1651	Eielson AFB	Eielson AFB (SER-1) (DP29) Drum Burial	1708	Elmendorf AFB	Elmendorf SS57 Oil Stain
1652	Eielson AFB	Eielson AFB (OU-4) (SS39)	1709	Elmendorf AFB	Elmendorf OU4 SS18 Bldg. 5327
1653	Eielson AFB	Eielson AFB (SER-1) (DP40) Sludge Pit	1710	Elmendorf AFB	Elmendorf Bldg 43019 AFID 19

3.7	T	Ct. N	3.7	T	Cit. N
No.	Location	Site Name	No.	Location	Site Name
	Elmendorf AFB	Elmendorf Bldg 14410 HOT	1768	Elmendorf AFB	Elmendorf - AFID 901
1712	Elmendorf AFB	Elmendorf ST521 Bldg 15455	1769	Elmendorf AFB	Elmendorf - ST501 AFID 21
	Elmendorf AFB	Elmendorf ST530 Bldg 18762 AFID 893	1770	Elmendorf AFB	Elmendorf - STMP 624 & 625
1714	Elmendorf AFB	Elmendorf Bldg 30790 AFID 790	1771	Elmendorf AFB	Elmendorf - Bldg 8288
1715	Elmendorf AFB	Elmendorf SS411 Bldg 9361	1772	Elmendorf AFB	Elmendorf - AFID 167
1716	Elmendorf AFB	Elmendorf ST518 Bldg 12739	1773	Elmendorf AFB	Elmendorf - AFID 168
1717	Elmendorf AFB	Elmendorf ST79 Bldg 14415	1774	Elmendorf AFB	Elmendorf - AFID 179 Hangar 6 ST517
1718	Elmendorf AFB	Elmendorf ST76 Bldg 53174	1775	Elmendorf AFB	Elmendorf - Bldg. 12767
1719	Elmendorf AFB	Elmendorf OU6 SS19 DDT Drum Storage	1776	Elmendorf AFB	Elmendorf ST419 SERA PhaseIV AFID Tk 51, 52
1720	Elmendorf AFB	Elmendorf SS80 Bldg 6263	1777	Elmendorf AFB	Elmendorf - Bldg 14410
1721	Elmendorf AFB	Elmendorf OU6 SD73 Surf. Disp. Area	1778	Elmendorf AFB	Elmendorf - AFID 475 ST514
1722	Elmendorf AFB	Elmendorf ST701 Bldg 9637 AFID 320	1779	Elmendorf AFB	Elmendorf - AFID 5
1723	Elmendorf AFB	Elmendorf - AFID 320 ST701	1780	Elmendorf AFB	Elmendorf - Bldg 15380
1724	Elmendorf AFB	Elmendorf - ST410 AFID 165	1781	Elmendorf AFB	Elmendorf - AFID 326 ST512
1725	Elmendorf AFB	Elmendorf - ST508 AFID 736 STMP 354	1782	Elmendorf AFB	Elmendorf - ST511 AFID 310
1726	Elmendorf AFB	Elmendorf - Bldg 11415 ST78	1783	Elmendorf AFB	Elmendorf - AFID 460
1727	Elmendorf AFB	Elmendorf - AFID 140 SATCOM Facility	1784	Elmendorf AFB	Elmendorf - AFID 580 ST515
1728	Elmendorf AFB	Elmendorf - Airfield Lighting	1785	Elmendorf AFB	Elmendorf - AFID 800-OU
1729	Elmendorf AFB	Elmendorf - AFID 530 ST906	1786	Elmendorf AFB	Elmendorf - AFID 920
1730	Elmendorf AFB	Elmendorf - Bldg 42-400 ST521	1787	Elmendorf AFB	Elmendorf - Bldg 27369
1731	Elmendorf AFB	Elmendorf - AFID 35	1788	Elmendorf AFB	Elmendorf - AFID 800OU
1732	Elmendorf AFB	Elmendorf - AFID 639 Bldg. 30680	1789	Elmendorf AFB	Elmendorf - AFID 800
1733	Elmendorf AFB	Elmendorf - AFID 858	1790	Elmendorf AFB	Elmendorf - AFID 857 ST528
1734	Elmendorf AFB	Elmendorf - Glide Slope	1791	Elmendorf AFB	Elmendorf - AFID 187OU
1735	Elmendorf AFB	Elmendorf - ST76	1792	Elmendorf AFB	Elmendorf - AFID 762 ADEC 382
1736	Elmendorf AFB	Elmendorf - ST77	1793	Elmendorf AFB	Elmendorf OU4 SD25 Hgrs 8, 10 & 11
1737	Elmendorf AFB	Elmendorf - ST430/9 AFID 410A 410B	1794	Elmendorf AFB	Elmendorf OU3 SD16 Bldg 8197
1738	Elmendorf AFB	Elmendorf - Fire Pit AFID 435	1795	Elmendorf AFB	Elmendorf OU4 SD27 Bldg. 14410
1739	Elmendorf AFB	Elmendorf - ST513 AFID 390	1796	Elmendorf AFB	Elmendorf OU4 SD30 Bldg. 6211
1740	Elmendorf AFB	Elmendorf - UST 900	1797	Elmendorf AFB	Elmendorf OU3 SD31 Bldg. 7309
1741	Elmendorf AFB	Elmendorf ST428 UST 130	1798	Elmendorf AFB	Elmendorf OU5 ST38 & SS42 Pipeline
1742	Elmendorf AFB	Elmendorf - AFID 209C Bldg. 10286	1799	Elmendorf AFB	Elmendorf OU5 SD40, ST46, SS53
1743	Elmendorf AFB	Elmendorf - Localizer AFID 523	1800	Elmendorf AFB	Elmendorf OU1 LF05, LF07, LF13, LF59, OT56
1744	Elmendorf AFB	Elmendorf - ST79	1801	Elmendorf AFB	Elmendorf OU4 SD26 Bldg. 43-550
1745	Elmendorf AFB	Elmendorf - AFID 245 ST518	1802	Elmendorf AFB	Elmendorf OU3 SD52 Cherry Hill Ditch
1746	Elmendorf AFB	Elmendorf - ST775 ST425 AFID 775	1803	Elmendorf AFB	Elmendorf OU2 ST20 Bldg 11-433
1747	Elmendorf AFB	Elmendorf - ST65 SERA	1804	Elmendorf AFB	Elmendorf OU7 SS63 Bldg. 21309
1748	Elmendorf AFB	Elmendorf - Bldg 11-400	1805	Elmendorf AFB	Elmendorf SS62 Bldg 6210
1749	Elmendorf AFB	Elmendorf - ST64 SERA JP-4 Leak	1806	Elmendorf AFB	Elmendorf ST71 Bldg 7228
1750	Elmendorf AFB	Elmendorf ST69 AFID 525	1807	Elmendorf AFB	Elmendorf OU6 LF03 Landfill
1751	Elmendorf AFB	Elmendorf - SS62 SERA AAFES Service Station	1808	Elmendorf AFB	Elmendorf ST409 ST407 Bldg. 4913
1752	Elmendorf AFB	Elmendorf - ST36 SERA Diesel leak	1809	Elmendorf AFB	Elmendorf ST401 Bldg 4347
1753	Elmendorf AFB	Elmendorf - AFID 306, 307, 308 ST505			Elmendorf SS413 Bldg 7377
1754	Elmendorf AFB	Elmendorf - AFID 395A-395D ST506/9	1811	Elmendorf AFB	Elmendorf ST503/504 Bldg 10286
1755	Elmendorf AFB	Elmendorf - Hangar 11	1812	Elmendorf AFB	Elmendorf ST405 Bldg 15431
1756	Elmendorf AFB	Elmendorf - AFID 111-UO	1813	Elmendorf AFB	Elmendorf SS414 Bldg 7377
1757	Elmendorf AFB	Elmendorf - AFID 302UO/#378	1814	Elmendorf AFB	Elmendorf ST74 NOAA Research Station
1758	Elmendorf AFB	Elmendorf - AFID 127, 128 & 129	1815	Elmendorf AFB	Elmendorf ST530 Bldg 18762 AFID 893
1759	Elmendorf AFB	Elmendorf - AFID 470-OU	1816	Elmendorf AFB	Elmendorf ST525 Bldg 15423 AFID 330
1760	Elmendorf AFB	Elmendorf - AFID 39, 40 & 41 ST520	1817	Elmendorf AFB	Elmendorf ST525/535 STMP 330/428
1761	Elmendorf AFB	Elmendorf - AFID 570 OU	1818	Elmendorf AFB	Elmendorf ST404 Bldg 33324
1762	Elmendorf AFB	Elmendorf - AFID 670-UO	1819	Elmendorf AFB	Elmendorf ST532 Bldg 12759_12767
1763	Elmendorf AFB	Elmendorf - AFID 750	1820	Elmendorf AFB	Elmendorf ST522 Bldg 16430
1764	Elmendorf AFB	Elmendorf - AFID 212	1821	Elmendorf AFB	Elmendorf ST536 Mad Bull Training
1765	Elmendorf AFB	Elmendorf - AFID 200-UO	1822	Elmendorf AFB	Elmendorf Bldg. 10547 STMP 407
1766	Elmendorf AFB	Elmendorf - AFID 170 & 171 (COE)	1823	Elmendorf AFB	Elmendorf ST68 Bldg 11567
1767	Elmendorf AFB	Elmendorf - AFID 849-UO	1824	Elmendorf AFB	Elmendorf ST75 Bldg 4314

No.	Location	Site Name	No.	Location	Ordered Alphabetically by Location Site Name
1825	Elmendorf AFB	Elmendorf SS704 Hardstand #39	1882	Fairbanks	King Cab Co.
1826	Elmendorf AFB	Elmendorf ST703 STMP 476 Bldg 26282	1883	Fairbanks	Tank Rollover Spill (AKA Mat-Su, Inc.)
1827	Elmendorf AFB	Elmendorf ST902 STMP 622 Bldg 9477	1884	Fairbanks	Nerlands/Alaska Feed Company
1828	Elmendorf AFB	Elmendorf OU3 SS21 PCB Storage	1885	Fairbanks	Shoup Property
1829	Elmendorf AFB	Elmendorf ST805/806 Bldg 9336	1886	Fairbanks	Andy's Auto Wrecking
1830	Elmendorf AFB	Elmendorf ST700 Bldg 4305	1887	Fairbanks	Alaska Gold House, USSR & M
1831	Elmendorf AFB	Elmendorf ST903 STMP 626 Bldg 9309	1888	Fairbanks	Murphy Dome AFS - White Alice Station
1832	Elmendorf AFB	Elmendorf ST904 Bldg 41635	1889	Fairbanks	Murphy Dome AFS - Road Oiling
1833	Elmendorf AFB	Elmendorf SS807 Tanker Spill	1890	Fairbanks	Murphy Dome AFS - Landfill No. 2
1834	Elmendorf AFB	Elmendorf Bldg. 9560	1891	Fairbanks	Front Street Property
1835	Elmendorf AFB	Elmendorf Bldg. 16716 STMP 445	1892	Fairbanks	Inspection Services and Testing
1836	Elmendorf AFB	Elmendorf ST509 Hardstand A-22	1893	Fairbanks	Fairbanks Clinic
1837	Elmendorf AFB	Elmendorf ST516 AFID 154	1894	Fairbanks	UAF Weedone Spill
1838	Elmendorf AFB	Elmendorf ST510 AFID 105	1895	Fairbanks	Alaska Welding Center
1839	Elmendorf AFB	Elmendorf ST407 AFID 575,576,578 SERA Phs IV	1896	Fairbanks	Rasor's Surplus Yard
1840	Elmendorf AFB	Elmendorf ST408 AFID 290A, 290B Bldg 9569	1897	Fairbanks	Baker Cabin
1841	Elmendorf AFB	Elmendorf ST403/75 AFID 209	1898	Fairbanks	Sea-Land HOT, Former
1842	Elmendorf AFB	Elmendorf ST422 AFID 471 ADEC Tank 163	1899	Fairbanks	Holt Road Water Wells
1843	Elmendorf AFB	Elmendorf ST538 AFID 110-UO	1900	Fairbanks	GVEA Storage Property
1844	Elmendorf AFB	Elmendorf ST424 AFID 189	1901	Fairbanks	Old Chatanika Power Plant
1845	Elmendorf AFB	Elmendorf ST538/6/8 AFIDs 115-120	1902	Fairbanks	Sophie Plaza Apartments Floor Drain
1846	Elmendorf AFB	Elmendorf ST527 AFID 814	1903	Fairbanks	UAF Administrative Services Center
1847	Elmendorf AFB	Elmendorf ST410 AFID 165	1904	Fairbanks	USDA Natural Resources Cons. Serv
1848	Elmendorf AFB	Elmendorf ST526 AFID 700 A&B	1905	Fairbanks	AHFC Properties - Ina Street
1849	Elmendorf AFB	Elmendorf ST426 AFID 785	1906	Fairbanks	AHFC Properties - Stewart Street
1850	Elmendorf AFB	Elmendorf Bldg. 9480 AFID 13	1907	Fairbanks	Jones Subdivision Floor Drain
1851	Elmendorf AFB	Elmendorf ST523 AFID 16	1908	Fairbanks	AHFC Properties - Slater Drive
1852	Elmendorf AFB	Elmendorf ST401 AFID 96-104	1909	Fairbanks	Brown and Root
1853	Elmendorf AFB	Elmendorf ST431 AFID 11 & ST523 AFID 16	1910	Fairbanks	AT&T Alascom Annex & Warehouse
1854	Elmendorf AFB	Elmendorf ST410 Bldg 8565 & 9559	1911	Fairbanks	Poker Flat Research Facility
1855	Elmendorf AFB	Elmendorf ST424 AFID 189 Black Start Power Plt	1912	Fairbanks	Westours Property
1856	Elmendorf AFB	Elmendorf ST68 Bldg 11567	1913	Fairbanks	AHFC Properties - 16th Avenue
1857	Elmendorf AFB	Elmendorf ST502 AFID 124, 125 & 126	1914	Fairbanks	Former OK Lumber
1858	Elmendorf AFB	Elmendorf ST507/6/8 AFID 525A & B	1915	Fairbanks	Eielson Road Private Farm
1859	Elmendorf AFB	Elmendorf ST402 AFID 150	1916	Fairbanks	Alaska Cleaners - Standard Avenue
1860	Elmendorf AFB	Elmendorf ST538 AFID 115 thru 120	1917	Fairbanks	Forty Mile Air - HOT
1861	Elmendorf AFB	Elmendorf ST427 AFID 136 & 137	1918	Fairbanks	Consolidated Freightways HOT
1862	Elmendorf AFB	Elmendorf ST68 Bldg. 11576 AFID 122	1919	Fairbanks	AT&T Alascom Fairbanks Annex
1863	Elmendorf AFB	Elmendorf ST529 AFID 878 A&B	1920	Fairbanks	Fairbanks Airport Post Office Annex
1864	Elmendorf AFB	Elmendorf ST402 Bldg. 8326	1921	Fairbanks	CCI Davis Road
1865	Elmendorf AFB	Elmendorf ST600 Bldg 11721 & 11723	1922	Fairbanks	Hein Office Building
1866	Elmendorf AFB	Elmendorf ST421 SERA Phase IV		Fairbanks	Nabors Kodiak Oilfield Haulers Well
		Elmendorf Bldg. 16716 AFID 450		Fairbanks	Wal-Mart Store #2722 – Fairbanks
1868	Elmendorf AFB	Elmendorf ST407 AFID 575, 576 and 578		Fairbanks	Boy Scout Headquarters
1869	Elmendorf AFB	Elmendorf ST410 and ST67	1926	Fairbanks	Deere Street Warehouse and USTs
1870	Elmendorf AFB	Elmendorf ST900 AFID 2900U ADEC 371	1927	Fairbanks	ARRC Fairbanks HOT (formerly Midnight Sun)
1871	Emmonak	Alaska Commercial Prop Emmonak	1928	Fairbanks	UAF Brooks Building
1872	Ester	AT&T Alascom Hill 1688 Repeater	1929	Fairbanks	Anderson Apartments UST
1873 1874	Ester	Parks Highway Truck Stop (ICC)	1930 1931	Fairbanks	FIA - NAC Soil Staining
	Ester	Ryan Lode Mine	1931	Fairbanks	Chili's Restaurant site
1875 1876	Ester	ARRC - Dunbar Section House (Fac ID 255)	1932	Fairbanks Fairbanks	Fairbanks Townsite Block 2  Jillian Square Apartments HOTs
1877	Fairbanks	UAF Ballaine Lake Landfill	1933	Fairbanks Fairbanks	<u> </u>
	Fairbanks	Alaska Battery Enterprises, Inc.	1934	<del></del>	USPS - Gen. Mail Facility - Tank #1, FacID #3207 Tesoro Northstore #102
1878	Fairbanks	Sunshine RAE Motors		Fairbanks	
1879 1880	Fairbanks	Alaska Explosives - Former	1936 1937	Fairbanks	Former Nordstrom's Store
	Fairbanks	Fairbanks Power Plant (USTs 2 & 3)		Fairbanks	FMUS Fire Well #3
1881	Fairbanks	B & B Truck & Auto Repair	1938	Fairbanks	Regional Fire Training Center

<b>N</b> T	T	C'A N	N.T.	T /*	Ordered Alphabetically by Location
No.	Location	Site Name	No.	Location	Site Name
1939	Fairbanks	FIA - Passenger Terminal Building	1996	Fairbanks	Arctic Slope Consulting Group
1940	Fairbanks	ADOT&PF - Birch Lake Maintenance Station	1997	Fairbanks	FNSB - Lathrop High School
1941	Fairbanks	FIA - Regulator Building - Taxiway B	1998	Fairbanks	Fairbanks Motors
1942	Fairbanks	Air Logistics of Alaska	1999	Fairbanks	Brown and Root
1943	Fairbanks	Odom Distributing Company	2000	Fairbanks	FIA - Williams Airport Facility
1944	Fairbanks	ADPS - Alaska State Troopers Facilty	2001	Fairbanks	Green Alaska Construction, Inc.
1945	Fairbanks	FNSB - School District Physical Plant	2002	Fairbanks	Chena Goldstream Fire & Rescue, #1
1946	Fairbanks	Borealis Broadcasting	2003	Fairbanks	Chena Goldstream Fire & Rescue, #2
1947	Fairbanks	Tanakon Incorporated - UST Facility ID# 2577	2004	Fairbanks	Chevron - Totem
1948	Fairbanks	Tesoro Northstore #110	2005	Fairbanks	Alaska West Express
1949	Fairbanks	FIA - Payless Car Rental	2006	Fairbanks	Carlile Enterprises, Inc.
1950	Fairbanks	FNSB - Hunter Elementary School	2007	Fairbanks	HillTop Truckstop
1951	Fairbanks	Air North (Ben Lomand)	2008	Fairbanks	Western Mechanical
1952	Fairbanks	ADOT&PF - Fairbanks Gas Station/Road Project	2009	Fairbanks	FMUS - Wastewater Plant UST #1 & 2
1953	Fairbanks	UAF - Physical Plant	2010	Fairbanks	Tesoro Northstore #117
1954	Fairbanks	Fairbanks Aero Services	2011	Fairbanks	Chevron - Goldpanner Service Station
1955	Fairbanks	Stacia Street Residence	2012	Fairbanks	Chena Pump Box Boy
1956	Fairbanks	FNSB - Lathrop High School	2013	Fairbanks	Earth Movers of Fairbanks, Inc.
1957	Fairbanks	ADOT&PF - Fairbanks Old Box Boy	2014	Fairbanks	FNSB - Steese Volunteer Fire Station #1
1958	Fairbanks	FMUS - Eskimo Village Pump Station	2015	Fairbanks	Vend-Alaska
1959	Fairbanks	Loomis Armored	2016	Fairbanks	Pacific Movers
1960	Fairbanks	ARRC - Dome site	2017	Fairbanks	Northland Wood Products, Inc.
1961	Fairbanks	Pepsi Cola Bottling Company	2018	Fairbanks	NOAA - Site#7 Tank 12-13,E Mini Tract
1962	Fairbanks	O.K. Lumber #2	2019	Fairbanks	NOAA - Site#5 Tank 10,Incinerat. Bldg
1963	Fairbanks	Canyon Creek Radio Site	2020	Fairbanks	NOAA - Site#8 Tank 14, 26M2 Antennae
1964	Fairbanks	FMUS - Pump Station #2	2021	Fairbanks	NOAA - Site#1 Tank 1-4,Generator Bldg
1965	Fairbanks	FMUS - Pump Station #6	2022	Fairbanks	NOAA - Site#2 Tank 5-6,So. of Gilmore
1966	Fairbanks	FMUS - Firewell #2	2023	Fairbanks	Civil Air Patrol Hangar - FIA
1967	Fairbanks	FMUS - Pump Station #3	2024	Fairbanks	Joyce Property
1968	Fairbanks	FMUS - Pump Station #5	2025	Fairbanks	Currys Corner
1969	Fairbanks	UAF - Poker Flat Research Range	2026	Fairbanks	Texaco - 1200 Noble Street, Former
1970	Fairbanks	FMUS - Pump Station #4	2027	Fairbanks	Chevron - Mikes University
1971	Fairbanks	Mat-Su (AKA Moose Creek Bus Barn)	2028	Fairbanks	Tesoro - Northstore #107
1972	Fairbanks	FMUS - Firewell #1	2029	Fairbanks	Lowell-Maher Co. Maintenance Bldg.
1973	Fairbanks	FMUS - Water Treatment Plant PS #1	2030	Fairbanks	FIA - Former Forty Mile Air
1974	Fairbanks	Craig Taylor Equipment	2031	Fairbanks	FIA - Matomco (Formerly)
1975	Fairbanks	Hertz Rent A Car	2032	Fairbanks	FIA - Float Pond Berth #83
1976	Fairbanks	Big Three Lincoln	2033	Fairbanks	Chena Marina Subdivision Hanger
1977	Fairbanks	K & L Distributors, Inc.	2034	Fairbanks	Aversa Enterprises
1978	Fairbanks	Petrolane Gas Service	2035	Fairbanks	FAA - FIA - Air Surveilance Radar 8
1979	Fairbanks	ARRC - Fairbanks Railroad Car Shop	2036	Fairbanks	ARRC - Industrial Area - Block N
1980	Fairbanks	FMUS - Sewer Lift Station #4	2037	Fairbanks	Tesoro - Northstore #106
	Fairbanks	Tundra Tours	2038	Fairbanks	Consolidated Freightway (MotorFrieght)
1982	Fairbanks	USFWS - Office	2039	Fairbanks	Alaska Pacific Transport
1983	Fairbanks	Fairbanks Daily News Miner	2040	Fairbanks	Beistline Construction
1984	Fairbanks	Adak Avenue Residence	2041	Fairbanks	Construction Machinery Inc. (CJM Construction)
1985	Fairbanks	USFWS - Fairbanks Airport Hangar	2042	Fairbanks	Pitcher Construction (formerly)
1986	Fairbanks	The Office Place, Inc.	2043	Fairbanks	Tesoro - Northstore #116
1987	Fairbanks	Sig Wold Storage & Transfer, Inc.	2044	Fairbanks	ADKO Cleaner
1988	Fairbanks	AKANG Armory Shop	2045	Fairbanks	FMUS - Fire Station #4
1989	Fairbanks	Lynden Transport, Inc.	2046	Fairbanks	FMUS - Pump Station #7
1990	Fairbanks	Sophie Plaza Apartments	2047	Fairbanks	FMUS - Pump Station #10
1991	Fairbanks	Chris Berg Incorporated.	2048	Fairbanks	FMUS - Pump Station #12
1992	Fairbanks	FIA - East Ramp Lot 101 Blk 11F	2049	Fairbanks	FMUS - PS 15
1993	Fairbanks	Kenai Supply Company	2050	Fairbanks	B & L Alaskan Laundry & Cleaners
1994	Fairbanks	ADNR - Facility	2051	Fairbanks	Chandler Plumbing & Heating
1995	Fairbanks	Matrix Jewelers, Former	2052	Fairbanks	Bud Hilton Pumping & Thawing

					Ordered Alphabetically by Location
No.	Location	Site Name	No.	Location	Site Name
2053	Fairbanks	USGS - Survey Facility	2110	Fairbanks	Fairbanks Athletic Club North
2054	Fairbanks	ACME Electric	2111	Fairbanks	Residence - Bob Mueller HOT
2055	Fairbanks	Key Bank Center	2112	Fairbanks	Vista Travel
2056	Fairbanks	Nprthern Business Machines	2113	Fairbanks	Pacific North Equipment Co. Warehse
2057	Fairbanks	Former Hamilton Gas Station	2114	Fairbanks	Former A&W Wholesale
2058	Fairbanks	Samson Hardware	2115	Fairbanks	Poker Flats Heating Oil Tank
2059	Fairbanks	Denali Elementary School	2116	Fairbanks	MacCheyne Carpet Store
2060	Fairbanks	Great Land Realty	2117	Fairbanks	AT&T Alascom South Cushman Relay
2061	Fairbanks	M & M Constructors	2118	Fairbanks	Bentley Mall Complex USTs
2062	Fairbanks	Valley View Center	2119	Fairbanks	College Road Cleaners
2063	Fairbanks	Johnnys Express Fuel (Olive Anderson)	2120	Fairbanks	Bentley Trust Property Tax Lot 201
2064	Fairbanks	Alaska Motors	2121	Fairbanks	Chena Marina - Dolphin Way
2065	Fairbanks	Holaday Parks, Inc.	2122	Fairbanks	City of Fairbanks Garage, Block 39
2066	Fairbanks	Shannon & Wilson	2123	Fairbanks	Residence - 4075 Teal Avenue HHOT
2067	Fairbanks	Vertex Insulation	2124	Fairbanks	Home Depot Fairbanks
2068	Fairbanks	College Utilities Facility	2125	Fairbanks	Bentley Trust Property Tax Lot 221
2069	Fairbanks	Whitney Mechanical Contractors	2126	Fairbanks	Bentley Mall East Satellite
2070	Fairbanks	Swedes Place	2127	Fairbanks	Residence - Gold Mine Trail HHOT
2071	Fairbanks	Cooper Lease Tract	2128	Fairbanks	Bentley Trust Property Tax Lot 203
2072	Fairbanks	A and A Roofing DHL Building	2129	Fairbanks	Weeks Field Subd. Block 137 Lots 2, 3, 4 & 8 HOT
2073	Fairbanks	FNSB - Hutchison Career Center	2130	Fairbanks	AT&T Alascom TAPS Repeater Aggie
2074	Fairbanks	Dodson Property	2131	Fairbanks	UAF - Arctic Health Building
2075	Fairbanks	Congdon, Carl J	2132	Fairbanks	FIA - Hydrant Fuel System
2076	Fairbanks	Brice, Sam R.	2133	Fairbanks	Holiday Station #618, (Williams Express #5018)
2077	Fairbanks	AHFC Golden Towers Housing Complex	2134	Fairbanks	Williams Express Store #5017
2078	Fairbanks	Fairbanks Pioneer Home	2135	Fairbanks	Chevron Station - Former Dales Alaska
2079	Fairbanks	CF Motor Freight	2136	Fairbanks	Kellys Firestone
2080	Fairbanks	ADOT&PF - Fairbanks Correctional Center	2137	Fairbanks	Holiday Station # 622/Williams Express #5022
2081	Fairbanks	FMUS - Telephone Warehouse	2138	Fairbanks	Tesoro - Northstore #103
2082	Fairbanks	FMUS - Warehouse Fuel Island	2139	Fairbanks	FIA - Brooks Fuel
2083	Fairbanks	FIA - Falcon Properties (West Ramp)	2140	Fairbanks	O.K. Lumber
2084	Fairbanks	FIA - A & A Roofing	2141	Fairbanks	FIA - Friendship Air
2085	Fairbanks	FMUS Pump Station #8	2142	Fairbanks	FMUS - Public Safety Bldg.
2086	Fairbanks	Fred Meyer Fairbanks	2143	Fairbanks	FNSB - Steese Volunteer Fire Station #2
2087	Fairbanks	Tanana Chiefs Conference Building	2144	Fairbanks	Box Boy Store
2088	Fairbanks	Wilbur Bros. Mechanical	2145	Fairbanks	Westours Maintenance Facility
2089	Fairbanks	Palmer Agricultural Expermimental Station - UAF	2146	Fairbanks	Rons Service & Towing
2090	Fairbanks	FNSB - Alaskaland	2147	Fairbanks	Northside Grocery & Gas Property
2091	Fairbanks	FNSB - Hutchison Career Center Tank 1	2148	Fairbanks	FIA - Wright Air Service
2092	Fairbanks	FIA - Budget Car Rental	2149	Fairbanks	K & W Trucking
2093	Fairbanks	Pedro Dome Radio Relay Station DERP	2150	Fairbanks	Sourdough Express
2094	Fairbanks	UAF Physical Plant		Fairbanks	Goldstream General Store
	Fairbanks	Westours Bus Maintenance Facility		Fairbanks	Chevron - Hutchisons
2096	Fairbanks	Earth Movers of Fairbanks, Inc.	2153	Fairbanks	Fairbanks Memorial Hospital
2090	Fairbanks	Residence - 2030 Charlijo Loop HHOT	2154	Fairbanks	Auto Service Company
2098	Fairbanks	Alyeska Pipeline Service Building	2155	Fairbanks	Tesoro - #256 - Fox General Store
2099	Fairbanks	Westmark Fairbanks Hotel	2156	Fairbanks	ADOT&PF - Montana Creek Maint.Facility
2100	Fairbanks	Independent Lumber/Rental	2157	Fairbanks	FNSB - Big Dipper Ice Arena
2100	Fairbanks	Former Fairbanks Sewage Treatment Plant	2158	Fairbanks	FIA - Alaska Airlines - Air Cargo
2101	Fairbanks	FIA - UPS - Ben Lomand, Inc.	2159	Fairbanks	Chena Marina Subdivision Hanger
2102	Fairbanks	Fairview Manor Apartments	2160	Fairbanks	City Electric Incorporated
2103	Fairbanks Fairbanks	F.N.S.B. Transit Garage	2161	Fairbanks Fairbanks	Texaco- Gas N Go - Airport Way
2104			2162		
	Fairbanks	NOAA Sites 2 thru 7 Tanks 5 thru 13	2162	Fairbanks	ADOT&PF - 7 mile Maintenance Station
2106	Fairbanks	Fairbanks Air Liquide USTs		Fairbanks	Fairbanks News Agency
2107	Fairbanks	Tennessee Miller Indust. Park Subd.	2164	Fairbanks	Ryan Lode Mines
2108	Fairbanks	Fountainhead Development Stockpile	2165	Fairbanks	Tesoro - Northstore #115
2109	Fairbanks	McKinley Motors	2166	Fairbanks	General Parts & Service Inc (Formerly)

No.						Ordered Alphabetically by Location
2225   Fischands	No.					
2170   Fairbunks   PMIN - Fuel Island Warrebouse Garage   2227   Richardson   Fort Rich Bildg 979 USIS 40 & 41	2167	Fairbanks	ADFG - College Rd		Ft Richardson	Fort Rich Bldg. 47431 Connex Site
2277   Fairbunks	2168	Fairbanks	Former Anders Cache	2225	Ft Richardson	Fort Rich Circle Road Drums SFRERA
2272   Fairbanks	2169	Fairbanks	A & W Wholesale Co. Inc.	2226	Ft Richardson	
2772   Fairbunks		Fairbanks	FMUS - Fuel Island Warehouse/Garage	2227	Ft Richardson	Fort Rich Bldg. 45726 USTs
22174   Fairbanks   FNSH - Transit Garage Earlivy   2221   Fix Fixed Frage Earlivy   2223   Fix Fixed Frage Earlivy   2224   Fix Fixed Frage Earlivy   2224   Fix Fixed Frage Earlivy   2225   Fix Fixed Frage Earlivy   2225   Fix Fixed Frage Earlivy   2226   Fix Fixed Frage Earlivy   2227   Fix Fixed Frage Earlivy   2227   Fix Fixed Frage Earlivy   2228   Fix Fixed Frage Earlivy   2229   Fix F	2171	Fairbanks	Justa Store	2228	Ft Richardson	Fort Rich Bldg. 55295 UST 73
2231	2172	Fairbanks	FIA - Block 3 Lot 2 Omni Logistics	2229	Ft Richardson	Fort Rich Bldg. 980 UST 42
2222	2173	Fairbanks	FIA - Block 2 Lot 3 - ARFF	2230	Ft Richardson	Fort Rich Bldg. 59068 UST 123
233	2174	Fairbanks	FNSB - Transit Garage Facility	2231	Ft Richardson	Fort Rich Bldg. 47220 UST 1159
2234 F. Richardson   Fort Rich Bide, 4500 USTS	2175	Fort Greely	Fort Greely P. 119 Alyeska Spill	2232	Ft Richardson	Fort Rich Bldg. 39225 USTs - Summit
2235   F. Richardson   ASRNG F. Richardson AASR   Ashrology F. Greely P. Gr. Greely S. MDC P. P. Transformer   2236   R. Richardson   Ashrology F. Gr. Greely P. Gr. Greely P. D. Blag 216   2237   R. Richardson   Ashrology F. Gr. Greely P.	2176	Fort Greely	Fort Greely P. 53 Bldg 650 PCB Stor	2233	Ft Richardson	Fort Rich Bldg. 35750 USTs 55 & 85
2236   Fot Greely   For Greely   For High 216   2237   Fit Richardson   Anchorage Maintenance Shop No. 2	2177	Fort Greely	Fort Greely P. 46 Bldg 601 Freight	2234	Ft Richardson	Fort Rich Bldg. 45005 USTs
2231   Fort Greely   Fort Gr	2178	Fort Greely	Fort Greely P. 86 Aeration Pad No.	2235	Ft Richardson	AKARNG Ft Richardson AASF
Fort Greeky	2179	Fort Greely	Fort Greely SMDC P. 49 Transformer	2236	Ft Richardson	Anchorage Maintenance Shop No. 2
2234   Fort Greeky   Fort Greeky   Fort Greeky   Fort Greeky   Sellag 640 UST 445   2240   Fr Richardson   Fort Rich Bidg. 3502 UST 1101	2180	Fort Greely	Fort Greely P. 71 Bldg 216	2237	Ft Richardson	Fort Rich Bldg. 59011 UST 119
Fort Greely	2181	Fort Greely	Fort Greely SMDC Parcel 99 B. 162	2238	Ft Richardson	Fort Rich Bldg. 45070 UST 136
Port Greely   Fort Greely	2182	Fort Greely	Fort Greely Bldg. 210	2239	Ft Richardson	Fort Rich Bldg. 35610 UST 1100
2186   Fort Greely   Fort Greely   Fort Greely   SMDC Bidg 319 Spill   2242   Ft. Richardson   Fort Rich DUD Dust Palliative	2183	Fort Greely	Fort Greely P. 82 Bldg 640 UST 445	2240	Ft Richardson	Fort Rich Bldg. 35620 UST 1101
243   Fort Greely   Fort Gre	2184	Fort Greely	Fort Greely SMDC Parcel 51 Bldg 602	2241	Ft Richardson	Fort Rich Bldg. 700/718 SFRERA
2244   Fixichardson   Fort Rich OUD Stormwater Outfall	2185	Fort Greely	Fort Greely SMDC Bldg. 319 Spill	2242	Ft Richardson	Fort Rich Bldg. 704 SFRERA
2245   Fort Greely   Fort Greely Bdg 510 UST 431   2245   Fort Fort All Richardson   Fort Rich Bdg 4580 Reserve Center	2186	Fort Greely	Fort Greely SMDC Parcel 64 Bldg 349	2243	Ft Richardson	Fort Rich OUD Dust Palliative
2246   File Find Greely   Fort Greely   Fo	2187	Fort Greely	Fort Greely SMDC Parcel 115 B. 601	2244	Ft Richardson	Fort Rich OUD Stormwater Outfall
2247   Richardson   Fort Rich Bidg 778 UST 22	2188	Fort Greely	Fort Greely Bldg 510 UST 431	2245	Ft Richardson	Fort Rich Bldg. 45580 Reserve Center
Fort Greely	2189	Fort Greely	Fort Greely P. 63 Building 348	2246	Ft Richardson	Fort Rich Black Spruce Camp SFRERA
2249   Fort Greely   Fort Greely Bidg 133 UST 410   2249   Ft Richardson   F	2190	Fort Greely	Fort Greely P. 52 Bldg 627 Drum	2247	Ft Richardson	Fort Rich Bldg. 778 UST 22
2250   Fit Richardson   Fit Richardson   Fit Richardson   Fit Richardson   Bidg 980 Tank 42.A	2191	Fort Greely	Fort Greely P. 87 Aeration Pad S	2248		Ft Richardson - BLDG 920 UST 95
Fort Greely	2192	Fort Greely	Fort Greely Bldg 133 UST 410	2249	Ft Richardson	National Guard OMS 6 - Ft. Rich
2195	2193	Fort Greely	Fort Greely Station 24+00 POL Site	2250	Ft Richardson	Ft Richardson - Bldg 980 Tank 42A
2196   Fort Greely   Fort Gr	2194	Fort Greely	Fort Greely Station 20+70 POL Site	2251	Ft Richardson	Ft Richardson - Bldg 47799 UST #218
2254   FR Richardson   FR Richardson Bldg 798 (30A & 30B) Ord Fld Mn	2195	Fort Greely	Fort Greely Station 9+50 POL Site	2252	Ft Richardson	
2198   Fort Greely	2196	Fort Greely	Fort Greely P. 56 Bldg 625 Chemical	2253	Ft Richardson	Ft Richardson - Bldg 39600
2199         Fort Greely         Fort Greely SMDC Bldg 110         2256         Ft Richardson         Ft Richardson Bldg 732 (13) Res. Motor Rpr Shp           2200         Fort Greely         Fort Greely SMDC Bldg, 605 CRTC Shop         2257         Ft Richardson         Ft Richardson Bldg 36012 Heating, & Power Plt           2201         Fort Greely         Fort Greely SMDC Landfill 7 1970s         2259         Ft Richardson         Ft Richardson Bldg 47641 Aeroclub Hangar           2203         Fort Greely         Fort Greely SMDC Landfill 6         2260         Ft Richardson         Ft Richardson Bldg 35752 (86-88)HQ6th (OU-D)           2204         Fort Greely         Fort Greely SMDC P. 114 WWII Tent Site         2261         Ft Richardson         Ft Richardson Bldg 35752 (86-88)HQ6th (OU-D)           2205         Fort Greely         Fort Greely SMDC P. 114 WWII Tent Site         2261         Ft Richardson         Ft Richardson Bldg 47662 Old Fly, Clb UTS 89-91           2205         Fort Greely         Fort Greely SMDC P. 114 WWII Tent Site         2261         Ft Richardson         Ft Richardson Bldg 47643 WITS 65, 67-69           2205         Fort Greely         Fort Greely SMDC P. 114 WWII Tent Site         2261         Ft Richardson         Ft Richardson Bldg 47438 WITS 65, 67-69           2205         Fort Greely         Fort Greely SMDC P. 114 WWII Tent Site         2261         Ft Ri		Fort Greely	Fort Greely SMDC P. 78 Pesticide		Ft Richardson	
2200         Fort Greely         Fort Greely         Fort Greely SMDC Bldg. 605 CRTC Shop         2257         Ft Richardson         Ft Richardson Bldg 36012         Heating. & Power Plt           2201         Fort Greely         Fort Greely SMDC Landfall 7 1970s         2258         Ft Richardson         Ft Richardson Bldg 36012         Heating. & Power Plt           2202         Fort Greely         Fort Greely SMDC Landfill 6         2259         Ft Richardson         Ft Richardson - Bldg 952 UST 103           2203         Fort Greely         Fort Greely SMDC Landfill 6         2260         Ft Richardson         Ft Richardson - Bldg 952 UST 103           2204         Fort Greely         Fort Greely SMDC P. 114 WWII Tent Site         2261         Ft Richardson         Ft Richardson Bldg 35752 (86-88)HQ6th (OU-D)           2205         Fort Greely         Fort Greely - BLDG. 501 TANKS #474 & #430         2262         Ft Richardson         Ft Richardson Bldg 47438 USTs 65, 67-69           2206         Ft Richardson         Fort Rich Bldg. 2704 UST 504         2263         Ft Richardson         Ft Richardson Bldg 770 USTs 21A & 21B           2209         Ft Richardson         Fort Rich Bldg. 27054 UST 50A         2266         Ft Richardson         Ft Richardson - Bldg 8102 Tank 46, Hillberg Ski Ar           2210         Ft Richardson         Fort Rich Bldg. 27054 Moose Rn Golf Cs	2198	Fort Greely	Fort Greely Drum Cache	2255	Ft Richardson	
2201         Fort Greely         Fort Greely SMDC Landfarm Site         2258         Ft Richardson         Ft Richardson Bldg 47641 Aeroclub Hangar           2202         Fort Greely         Fort Greely SMDC Landfill 7 1970s         2259         Ft Richardson         Ft Richardson Bldg 952 UST 103           2203         Fort Greely         Fort Greely SMDC Landfill 6         2260         Ft Richardson         Ft Richardson Bldg 35752 (86-88)HQ6th (OU-D)           2204         Fort Greely         Fort Greely SMDC P. 114 WWII Tent Site         2261         Ft Richardson         Ft Richardson Bldg 37552 (86-88)HQ6th (OU-D)           2205         Fort Greely         Fort Greely SMDC P. 114 WWII Tent Site         2261         Ft Richardson         Ft Richardson Bldg 37552 (86-88)HQ6th (OU-D)           2205         Fort Greely         Fort Greely SMDC P. 114 WWII Tent Site         2261         Ft Richardson         Ft Richardson Bldg 37562 (86-88)HQ6th (OU-D)           2205         Fort Greely         Fort Greely SMDC P. 114 WWII Tent Site         2261         Ft Richardson         Ft Richardson Bldg 47438 USTs 65, 67-69           2206         Ft Richardson         Fort Rich Bldg. 27004 UST 47         2263         Ft Richardson         Ft Richardson Bldg 955 Tk 43, Used POL (OU-D)           2209         Ft Richardson         Fort Rich Bldg. 27054 UST 50A         2266         Ft Richardson		Fort Greely	Fort Greely SMDC Bldg 110		Ft Richardson	Ft Richardson Bldg 732 (13) Res. Motor Rpr Shp
2202         Fort Greely         Fort Greely SMDC Landfill 7 1970s         2259         Ft Richardson         Ft Richardson Bldg 952 UST 103           2203         Fort Greely         Fort Greely SMDC Landfill 6         2260         Ft Richardson         Ft Richardson Bldg 3752 (86-88)HQ6th (OU-D)           2204         Fort Greely         Fort Greely SMDC P. 114 WWII Tent Site         2261         Ft Richardson         Ft Richardson Bldg 4762 Old Fly. Clb UTSs 89-9           2205         Fort Greely         Fort Greely - BLDG. 501 TANKS #474 & #430         2262         Ft Richardson         Ft Richardson - Bldg 47438 USTs 65, 67-69           2206         Ft Richardson         Fort Rich Bldg. 27004 UST 47         2263         Ft Richardson         Ft Richardson Bldg 955 Tk 43, Used POL (OU-D)           2207         Ft Richardson         Fort Rich Bldg. 8102 Arctic Valley         2265         Ft Richardson         Ft Richardson Bldg 782 USTs 23/24 Mtr. Repr Sh           2208         Ft Richardson         Fort Rich Bldg. 27054 UST 50A         2266         Ft Richardson         Ft Richardson - Bldg 770 USTs 21A & 21B           2210         Ft Richardson         Fort Rich Bldg. 27054 UST 50A         2266         Ft Richardson         Ft Richardson - Bldg 770 USTs 21A & 21B           2210         Ft Richardson         Fort Rich Bldg. 2756 UST 50A         2266         Ft Richardson         Ft		Fort Greely			Ft Richardson	
2203   Fort Greely   Fort Greely   Fort Greely   SMDC Landfill 6   2260   Ft Richardson   Ft Richardson   Bldg 35752 (86-88)HQ6th (OU-D)	2201	Fort Greely	Fort Greely SMDC Landfarm Site	2258	Ft Richardson	Ft Richardson Bldg 47641 Aeroclub Hangar
2204         Fort Greely         Fort Greely SMDC P. 114 WWII Tent Site         2261         Ft Richardson         Ft Richardson Bldg 47662 Old Fly. Clb UTSs 89-91           2205         Fort Greely         Fort Greely - BLDG. 501 TANKS #474 & #430         2262         Ft Richardson         Ft Richardson - Bldg 47438 USTs 65, 67-69           2206         Ft Richardson         Fort Rich Bldg. 27004 UST 47         2263         Ft Richardson         Ft Richardson Bldg 782 USTs 23/24 Mtr. Repr Sh           2207         Ft Richardson         Fort Rich Bldg. 8102 Arctic Valley         2264         Ft Richardson         Ft Richardson - Bldg 770 USTs 21A & 21B           2209         Ft Richardson         Fort Rich Bldg. 8102 Arctic Valley         2265         Ft Richardson         Ft Richardson - Bldg 770 USTs 21A & 21B           2209         Ft Richardson         Fort Rich Bldg. 5754 UST 50A         2266         Ft Richardson         Ft Richardson - Bldg 8102 Tank 46, Hillberg Ski Ar           2210         Ft Richardson         AKARNG Bldg. T57112 Camp Carrol         2267         Ft Richardson         Ft Richardson Bldg 27054 Moose Rn Golf Cs           2211         Ft Richardson         Fort Rich Bldg. 55804 Ammo Shop (area A)         2268         Ft Richardson         Ft Richardson - Bldg T57112, Camp Carrol OMS-6           2212         Ft Richardson         Fort Rich Bldg. 47438 USTs 65, 67-69         2270 <td>2202</td> <td>Fort Greely</td> <td>Fort Greely SMDC Landfill 7 1970s</td> <td>2259</td> <td>Ft Richardson</td> <td>Ft Richardson - Bldg 952 UST 103</td>	2202	Fort Greely	Fort Greely SMDC Landfill 7 1970s	2259	Ft Richardson	Ft Richardson - Bldg 952 UST 103
2205         Fort Greely         Fort Greely - BLDG. 501 TANKS #474 & #430         2262         Ft Richardson         Ft Richardson - Bldg 47438 USTs 65, 67-69           2206         Ft Richardson         Fort Rich Bldg. 27004 UST 47         2263         Ft Richardson         Ft Richardson Bldg 955 Tk 43, Used POL (OU-D)           2207         Ft Richardson         Fort Rich OUD Bldg. 35752 USTs         2264         Ft Richardson         Ft Richardson Bldg 782 USTs 23/24 Mtr. Repr Sh           2208         Ft Richardson         Fort Rich Bldg. 27054 UST 50A         2265         Ft Richardson         Ft Richardson - Bldg 770 USTs 21A & 21B           2210         Ft Richardson         Fort Rich Bldg. 27054 UST 50A         2266         Ft Richardson         Ft Richardson - Bldg 8102 Tank 46, Hillberg Ski Ar           2210         Ft Richardson         AKARNG Bldg. T57112 Camp Carrol         2267         Ft Richardson         Ft Richardson Bldg 27054 Moose Rn Golf Cs           2211         Ft Richardson         Fort Rich Bldg. 55804 Ammo Shop (area A)         2268         Ft Richardson         Ft Richardson - Bldg 475912, Camp Carrol OMS-6           2212         Ft Richardson         AKARNG Ft. Richardson Camp Carroll         2269         Ft Richardson         Ft Richardson - Bldg 47642 W. of Aero, Hanger           2214         Ft Richardson         Fort Rich Bldg. 47438 USTs 65, 67-69         2270	2203	Fort Greely	Fort Greely SMDC Landfill 6	2260	Ft Richardson	Ft Richardson Bldg 35752 (86-88)HQ6th (OU-D)
2206Ft RichardsonFort Rich Bldg. 27004 UST 472263Ft RichardsonFt Richardson Bldg 955 Tk 43, Used POL (OU-D)2207Ft RichardsonFort Rich OUD Bldg. 35752 USTs2264Ft RichardsonFt Richardson Bldg 782 USTs 23/24 Mtr. Repr Sh2208Ft RichardsonFort Rich Bldg. 8102 Arctic Valley2265Ft RichardsonFt Richardson - Bldg 770 USTs 21A & 21B2209Ft RichardsonFort Rich Bldg. 27054 UST 50A2266Ft Richardson - Bldg 8102 Tank 46, Hillberg Ski Ar2210Ft RichardsonAKARNG Bldg. T57112 Camp Carrol2267Ft Richardson - Bldg 8102 Tank 46, Hillberg Ski Ar2211Ft RichardsonFort Rich Bldg. 55804 Ammo Shop (area A)2268Ft Richardson - Bldg 770 USTs 21A & 21B2212Ft RichardsonFort Rich Bldg. 55804 Ammo Shop (area A)2268Ft Richardson - Bldg 770 USTs 21A & 21B2212Ft RichardsonAKARNG Ft. Richardson Camp Carroll2269Ft Richardson - Bldg 45590 UST 59 (OU-D)2213Ft RichardsonFort Rich Bldg. 47438 USTs 65, 67-692270Ft Richardson - Ft Richardson Bldg 4750 UST 108, Motor Rep Shop2214Ft RichardsonFort Rich Bldg. 47642 Aeroclub2272Ft Richardson - Ft Richardson Bldg 750 UST 108, Motor Rep Shop2215Ft RichardsonFort Rich Bldg. 45590 UST 592274Ft Richardson - AKANG Armory - Army Aviation Support Fac. Tk #0012218Ft RichardsonFort Rich Bldg. 36012 UST 562275Ft Richardson - Ft Richardson - Bldg 4576 UST #1792220Ft RichardsonFort Rich Bldg. 36012 UST 562276Ft	2204			2261	Ft Richardson	
2207Ft RichardsonFort Rich OUD Bldg. 35752 USTs2264Ft RichardsonFt Richardson Bldg 782 USTs 23/24 Mtr. Repr Sh2208Ft RichardsonFort Rich Bldg. 8102 Arctic Valley2265Ft RichardsonFt Richardson - Bldg 770 USTs 21A & 21B2209Ft RichardsonFort Rich Bldg. 27054 UST 50A2266Ft RichardsonFt Richardson - Bldg 8102 Tank 46, Hillberg Ski Ar2210Ft RichardsonAKARNG Bldg. T57112 Camp Carrol2267Ft RichardsonFt Richardson Bldg 27054 Moose Rn Golf Cs2211Ft RichardsonFort Rich Bldg. 55804 Ammo Shop (area A)2268Ft RichardsonFt Richardson - Bldg T57112, Camp Carrol OMS-62212Ft RichardsonAKARNG Ft. Richardson Camp Carroll2269Ft RichardsonFt Richardson - Bldg 45590 UST 59 (OU-D)2213Ft RichardsonFort Rich Bldg. 47438 USTs 65, 67-692270Ft RichardsonFt Richardson Bldg 755 UST 17 Auto Hobby Crft2214Ft RichardsonFort Rich Bldg. 47642 Aeroclub2271Ft RichardsonFt Richardson Bldg 750 UST 108, Motor Rep Shop2215Ft RichardsonFort Rich Bldg. 45590 UST 592274Ft RichardsonAKANG Armory - Army Aviation Support Fac. Tk #0012218Ft RichardsonFort Rich Bldg. 36012 UST 132275Ft RichardsonFt Richardson - Bldg 4750 UST #1792220Ft RichardsonFort Rich Bldg. 47641 Aeroclub2277Ft RichardsonFt Richardson - Bldg 750 UST #132221Ft RichardsonFort Rich Bldg. 782 USTs 23 & 242278Ft RichardsonFt Richardson - Bldg 47431 UST#213	2205		Fort Greely - BLDG. 501 TANKS #474 & #430		Ft Richardson	Ft Richardson - Bldg 47438 USTs 65, 67-69
2208Ft RichardsonFort Rich Bldg. 8102 Arctic Valley2265Ft RichardsonFt Richardson - Bldg 770 USTs 21A & 21B2209Ft RichardsonFort Rich Bldg. 27054 UST 50A2266Ft RichardsonFt Richardson - Bldg 8102 Tank 46, Hillberg Ski Ar2210Ft RichardsonAKARNG Bldg. T57112 Camp Carrol2267Ft RichardsonFt Richardson Bldg 27054 Moose Rn Golf Cs2211Ft RichardsonFort Rich Bldg. 55804 Ammo Shop (area A)2268Ft RichardsonFt Richardson - Bldg T57112, Camp Carrol OMS-62212Ft RichardsonAKARNG Ft. Richardson Camp Carroll2269Ft RichardsonFt Richardson - Bldg 45590 UST 59 (OU-D)2213Ft RichardsonFort Rich Bldg. 47438 USTs 65, 67-692270Ft RichardsonFt Richardson Bldg 755 UST 17 Auto Hobby Crft2214Ft RichardsonFort Rich Bldg. 47642 Aeroclub2271Ft Richardson Bldg 750 UST 17 Auto Hobby Crft2215Ft RichardsonFort Rich Bldg. 47642 Aeroclub2272Ft Richardson Bldg 750 UST 108, Motor Rep Shop2216Ft RichardsonFort Rich Bldg. 47642 Aeroclub2273Ft RichardsonAKANG Armory-Army Aviation Station Facility2216Ft RichardsonFort Rich Bldg. 45590 UST 592274Ft RichardsonAKANG Armory-Arwiation Support Fac. Tk #0012218Ft RichardsonFort Rich Bldg. 36012 UST 562275Ft RichardsonFt Richardson - Bldg 45726 UST #1792220Ft RichardsonFort Rich Bldg. 47641 Aeroclub2277Ft RichardsonFt Richardson - Bldg 47431 UST#213 HOT #E12222Ft						Ft Richardson Bldg 955 Tk 43, Used POL (OU-D)
2209Ft RichardsonFort Rich Bldg. 27054 UST 50A2266Ft RichardsonFt Richardson - Bldg 8102 Tank 46, Hillberg Ski Ar2210Ft RichardsonAKARNG Bldg. T57112 Camp Carrol2267Ft RichardsonFt Richardson Bldg 27054 Moose Rn Golf Cs2211Ft RichardsonFort Rich Bldg. 55804 Ammo Shop (area A)2268Ft RichardsonFt Richardson - Bldg T57112, Camp Carrol OMS-62212Ft RichardsonAKARNG Ft. Richardson Camp Carroll2269Ft RichardsonFt Richardson - Bldg 45590 UST 59 (OU-D)2213Ft RichardsonFort Rich Bldg. 47438 USTs 65, 67-692270Ft RichardsonFt Richardson Bldg 47642 W. of Aero. Hanger2214Ft RichardsonFort Rich Bldg. 47642 Aeroclub2271Ft RichardsonFt Richardson Bldg 755 UST 17 Auto Hobby Crft2215Ft RichardsonFort Rich ADAL Commissary2272Ft RichardsonFt Richardson Bldg 750 UST108, Motor Rep Shop2216Ft RichardsonFort Rich Bldg. 45590 UST 592274Ft RichardsonAKANG Armory- Army Aviation Station Facility2218Ft RichardsonFort Rich Bldg. 36012 UST 562275Ft RichardsonFt Richardson - Bldg 4570 UST #1792220Ft RichardsonFort Rich Bldg. 782 USTs 23 & 242278Ft RichardsonFt Richardson - Bldg 47431 UST#213 HOT #E12222Ft RichardsonFort Rich Bldg. 798 USTs 30A & 30B2279Ft RichardsonFt Richardson - Bldg 47431 UST#214 (HOT) # E2						
2210Ft RichardsonAKARNG Bldg. T57112 Camp Carrol2267Ft RichardsonFt Richardson Bldg 27054 Moose Rn Golf Cs2211Ft RichardsonFort Rich Bldg. 55804 Ammo Shop (area A)2268Ft RichardsonFt Richardson - Bldg T57112, Camp Carrol OMS-62212Ft RichardsonAKARNG Ft. Richardson Camp Carroll2269Ft RichardsonFt Richardson - Bldg 45590 UST 59 (OU-D)2213Ft RichardsonFort Rich Bldg. 47438 USTs 65, 67-692270Ft RichardsonFt Richardson Bldg 47642 W. of Aero. Hanger2214Ft RichardsonFort Rich Bldg. 756 UST 1092271Ft RichardsonFt Richardson Bldg 755 UST 17 Auto Hobby Crft2215Ft RichardsonFort Rich Bldg. 47642 Aeroclub2272Ft RichardsonFt Richardson Bldg 750 UST108, Motor Rep Shop2216Ft RichardsonFort Rich Bldg. 45590 UST 592273Ft RichardsonAKANG Armory- Army Aviation Station Facility2217Ft RichardsonFort Rich Bldg. 732 UST 132275Ft RichardsonAKANG Armory -Aviation Support Fac. Tk #0012218Ft RichardsonFort Rich Bldg. 36012 UST 562276Ft RichardsonFt Richardson - Bldg 4750 UST #1792220Ft RichardsonFort Rich Bldg. 47641 Aeroclub2277Ft RichardsonFt Richardson - Bldg 750 UST #1532221Ft RichardsonFort Rich Bldg. 782 USTs 23 & 242278Ft RichardsonFt Richardson - Bldg 47431 UST#213 HOT #E12222Ft RichardsonFort Rich Bldg. 798 USTs 30A & 30B2279Ft RichardsonFt Richardson - Bldg 47431 UST#214 (HOT) # E2 </td <td></td> <td></td> <td></td> <td></td> <td></td> <td></td>						
2211Ft RichardsonFort Rich Bldg. 55804 Ammo Shop (area A)2268Ft RichardsonFt Richardson - Bldg T57112, Camp Carrol OMS-62212Ft RichardsonAKARNG Ft. Richardson Camp Carroll2269Ft RichardsonFt Richardson - Bldg 45590 UST 59 (OU-D)2213Ft RichardsonFort Rich Bldg. 47438 USTs 65, 67-692270Ft RichardsonFt Richardson Bldg 47642 W. of Aero. Hanger2214Ft RichardsonFort Rich Bldg. 756 UST 1092271Ft RichardsonFt Richardson Bldg 755 UST 17 Auto Hobby Crft2215Ft RichardsonFort Rich Bldg. 47642 Aeroclub2272Ft RichardsonFt Richardson Bldg 750 UST108, Motor Rep Shop2216Ft RichardsonFort Rich Bldg. 45590 UST 592273Ft RichardsonAKANG Armory- Army Aviation Station Facility2217Ft RichardsonFort Rich Bldg. 732 UST 132275Ft RichardsonAKANG Armory -Aviation Support Fac. Tk #0012218Ft RichardsonFort Rich Bldg. 36012 UST 562276Ft RichardsonFt Richardson - Bldg 4576 UST #1792220Ft RichardsonFort Rich Bldg. 47641 Aeroclub2277Ft RichardsonFt Richardson - Bldg 750 UST #1532221Ft RichardsonFort Rich Bldg. 782 USTs 23 & 242278Ft RichardsonFt Richardson - Bldg 47431 UST#213 HOT #E12222Ft RichardsonFort Rich Bldg. 798 USTs 30A & 30B2279Ft RichardsonFt Richardson - Bldg 47431 UST#214 (HOT) # E2					Ft Richardson	
2212Ft RichardsonAKARNG Ft. Richardson Camp Carroll2269Ft RichardsonFt Richardson - Bldg 45590 UST 59 (OU-D)2213Ft RichardsonFort Rich Bldg. 47438 USTs 65, 67-692270Ft RichardsonFt Richardson Bldg 47642 W. of Aero. Hanger2214Ft RichardsonFort Rich Bldg. 756 UST 1092271Ft RichardsonFt Richardson Bldg 755 UST 17 Auto Hobby Crft2215Ft RichardsonFort Rich Bldg. 47642 Aeroclub2272Ft RichardsonFt Richardson Bldg 750 UST108, Motor Rep Shop2216Ft RichardsonFort Rich ADAL Commissary2273Ft RichardsonAKANG Armory- Army Aviation Station Facility2217Ft RichardsonFort Rich Bldg. 45590 UST 592274Ft RichardsonAKANG Armory - Aviation Support Fac. Tk #0012218Ft RichardsonFort Rich Bldg. 732 UST 132275Ft RichardsonFt Richardson - Bldg 45726 UST#172219Ft RichardsonFort Rich Bldg. 36012 UST 562276Ft RichardsonFt Richardson - Bldg 750 UST #1792220Ft RichardsonFort Rich Bldg. 47641 Aeroclub2277Ft RichardsonFt Richardson - Bldg 750 UST #1532221Ft RichardsonFort Rich Bldg. 782 USTs 23 & 242278Ft RichardsonFt Richardson - Bldg 47431 UST#213 HOT #E12222Ft RichardsonFort Rich Bldg. 798 USTs 30A & 30B2279Ft RichardsonFt Richardson - Bldg 47431 UST#214 (HOT) # E2	2210	Ft Richardson		2267	Ft Richardson	
2213Ft RichardsonFort Rich Bldg. 47438 USTs 65, 67-692270Ft RichardsonFt Richardson Bldg 47642 W. of Aero. Hanger2214Ft RichardsonFort Rich Bldg. 756 UST 1092271Ft RichardsonFt Richardson Bldg 755 UST 17 Auto Hobby Crft2215Ft RichardsonFort Rich Bldg. 47642 Aeroclub2272Ft RichardsonFt Richardson Bldg 750 UST108, Motor Rep Shop2216Ft RichardsonFort Rich ADAL Commissary2273Ft RichardsonAKANG Armory- Army Aviation Station Facility2217Ft RichardsonFort Rich Bldg. 45590 UST 592274Ft RichardsonAKANG Armory- Aviation Support Fac. Tk #0012218Ft RichardsonFort Rich Bldg. 732 UST 132275Ft RichardsonFt Richardson - Bldg 45726 UST#172219Ft RichardsonFort Rich Bldg. 36012 UST 562276Ft RichardsonFt Richardson - Bldg 750 UST #1792220Ft RichardsonFort Rich Bldg. 47641 Aeroclub2277Ft RichardsonFt Richardson - Bldg 750 UST #1532221Ft RichardsonFort Rich Bldg. 782 USTs 23 & 242278Ft RichardsonFt Richardson - Bldg 47431 UST#213 HOT #E12222Ft RichardsonFort Rich Bldg. 798 USTs 30A & 30B2279Ft RichardsonFt Richardson - Bldg 47431 UST#214 (HOT) # E2			Fort Rich Bldg. 55804 Ammo Shop (area A)		Ft Richardson	
2214Ft RichardsonFort Rich Bldg. 756 UST 1092271Ft RichardsonFt Richardson Bldg 755 UST 17 Auto Hobby Crft2215Ft RichardsonFort Rich Bldg. 47642 Aeroclub2272Ft RichardsonFt Richardson Bldg 750 UST 108, Motor Rep Shop2216Ft RichardsonFort Rich ADAL Commissary2273Ft RichardsonAKANG Armory- Army Aviation Station Facility2217Ft RichardsonFort Rich Bldg. 45590 UST 592274Ft RichardsonAKANG Armory -Aviation Support Fac. Tk #0012218Ft RichardsonFort Rich Bldg. 732 UST 132275Ft RichardsonFt Richardson - Bldg 45726 UST#172219Ft RichardsonFort Rich Bldg. 36012 UST 562276Ft RichardsonFt Richardson - Bldg 756 UST #1792220Ft RichardsonFort Rich Bldg. 47641 Aeroclub2277Ft Richardson - Ft Richardson - Bldg 750 UST # 1532221Ft RichardsonFort Rich Bldg. 782 USTs 23 & 242278Ft Richardson - Ft Richardson - Bldg 47431 UST#213 HOT #E12222Ft RichardsonFort Rich Bldg. 798 USTs 30A & 30B2279Ft Richardson - Ft Richardson - Bldg 47431 UST#214 (HOT) # E2	2212	Ft Richardson	AKARNG Ft. Richardson Camp Carroll	2269	Ft Richardson	Ft Richardson - Bldg 45590 UST 59 (OU-D)
2215Ft RichardsonFort Rich Bldg. 47642 Aeroclub2272Ft RichardsonFt Richardson Bldg 750 UST108, Motor Rep Shop2216Ft RichardsonFort Rich ADAL Commissary2273Ft RichardsonAKANG Armory- Army Aviation Station Facility2217Ft RichardsonFort Rich Bldg. 45590 UST 592274Ft RichardsonAKANG Armory - Aviation Support Fac. Tk #0012218Ft RichardsonFort Rich Bldg. 732 UST 132275Ft RichardsonFt Richardson - Bldg 45726 UST#172219Ft RichardsonFort Rich Bldg. 36012 UST 562276Ft RichardsonFt Richardson - Bldg 750 UST #1792220Ft RichardsonFort Rich Bldg. 47641 Aeroclub2277Ft RichardsonFt Richardson - Bldg 750 UST #1532221Ft RichardsonFort Rich Bldg. 782 USTs 23 & 242278Ft RichardsonFt Richardson - Bldg 47431 UST#213 HOT #E12222Ft RichardsonFort Rich Bldg. 798 USTs 30A & 30B2279Ft RichardsonFt Richardson - Bldg 47431 UST#214 (HOT) # E2			Fort Rich Bldg. 47438 USTs 65, 67-69	2270		
2216Ft RichardsonFort Rich ADAL Commissary2273Ft RichardsonAKANG Armory- Army Aviation Station Facility2217Ft RichardsonFort Rich Bldg. 45590 UST 592274Ft RichardsonAKANG Armory - Aviation Support Fac. Tk #0012218Ft RichardsonFort Rich Bldg. 732 UST 132275Ft RichardsonFt Richardson - Bldg 45726 UST#172219Ft RichardsonFort Rich Bldg. 36012 UST 562276Ft RichardsonFt Richardson - Bldg 756 UST #1792220Ft RichardsonFort Rich Bldg. 47641 Aeroclub2277Ft RichardsonFt Richardson - Bldg 750 UST # 1532221Ft RichardsonFort Rich Bldg. 782 USTs 23 & 242278Ft RichardsonFt Richardson - Bldg 47431 UST#213 HOT #E12222Ft RichardsonFort Rich Bldg. 798 USTs 30A & 30B2279Ft RichardsonFt Richardson - Bldg 47431 UST#214 (HOT) # E2			i ·			
2217Ft RichardsonFort Rich Bldg. 45590 UST 592274Ft RichardsonAKANG Armory -Aviation Support Fac. Tk #0012218Ft RichardsonFort Rich Bldg. 732 UST 132275Ft RichardsonFt Richardson - Bldg 45726 UST#172219Ft RichardsonFort Rich Bldg. 36012 UST 562276Ft RichardsonFt Richardson - Bldg 756 UST #1792220Ft RichardsonFort Rich Bldg. 47641 Aeroclub2277Ft Richardson - Bldg 750 UST #1532221Ft RichardsonFort Rich Bldg. 782 USTs 23 & 242278Ft Richardson - Bldg 47431 UST#213 HOT #E12222Ft RichardsonFort Rich Bldg. 798 USTs 30A & 30B2279Ft Richardson - Bldg 47431 UST#214 (HOT) # E2						
2218         Ft Richardson         Fort Rich Bldg. 732 UST 13         2275         Ft Richardson         Ft Richardson - Bldg 45726 UST#17           2219         Ft Richardson         Fort Rich Bldg. 36012 UST 56         2276         Ft Richardson         Ft Richardson - Bldg 756 UST #179           2220         Ft Richardson         Fort Rich Bldg. 47641 Aeroclub         2277         Ft Richardson         Ft Richardson - Bldg 750 UST #153           2221         Ft Richardson         Fort Rich Bldg. 782 USTs 23 & 24         2278         Ft Richardson         Ft Richardson - Bldg 47431 UST#213 HOT #E1           2222         Ft Richardson         Fort Rich Bldg. 798 USTs 30A & 30B         2279         Ft Richardson         Ft Richardson - Bldg 47431 UST#214 (HOT) # E2			Fort Rich ADAL Commissary			
2219Ft RichardsonFort Rich Bldg. 36012 UST 562276Ft RichardsonFt Richardson - Bldg 756 UST #1792220Ft RichardsonFort Rich Bldg. 47641 Aeroclub2277Ft RichardsonFt Richardson - Bldg 750 UST #1532221Ft RichardsonFort Rich Bldg. 782 USTs 23 & 242278Ft RichardsonFt Richardson - Bldg 47431 UST#213 HOT #E12222Ft RichardsonFort Rich Bldg. 798 USTs 30A & 30B2279Ft RichardsonFt Richardson - Bldg 47431 UST#214 (HOT) # E2		Ft Richardson	<u> </u>			
2220Ft RichardsonFort Rich Bldg. 47641 Aeroclub2277Ft RichardsonFt Richardson - Bldg 750 UST # 1532221Ft RichardsonFort Rich Bldg. 782 USTs 23 & 242278Ft RichardsonFt Richardson - Bldg 47431 UST#213 HOT #E12222Ft RichardsonFort Rich Bldg. 798 USTs 30A & 30B2279Ft RichardsonFt Richardson - Bldg 47431 UST#214 (HOT) # E2		Ft Richardson		2275	Ft Richardson	
2221Ft RichardsonFort Rich Bldg. 782 USTs 23 & 242278Ft RichardsonFt Richardson - Bldg 47431 UST#213 HOT #E12222Ft RichardsonFort Rich Bldg. 798 USTs 30A & 30B2279Ft RichardsonFt Richardson - Bldg 47431 UST#214 (HOT) # E2	2219	Ft Richardson		2276	Ft Richardson	
2222         Ft Richardson         Fort Rich Bldg. 798 USTs 30A & 30B         2279         Ft Richardson         Ft Richardson - Bldg 47431 UST#214 (HOT) # E2	2220	Ft Richardson	Fort Rich Bldg. 47641 Aeroclub	2277	Ft Richardson	
		Ft Richardson	Fort Rich Bldg. 782 USTs 23 & 24			
2223 Ft Richardson Fort Rich Charlie Row SFRERA 2280 Ft Richardson Ft Richardson - Bldg 35750 UST#16 Alt ID 85A		Ft Richardson	Fort Rich Bldg. 798 USTs 30A & 30B	2279	Ft Richardson	Ft Richardson - Bldg 47431 UST#214 (HOT) # E2
	2223	Ft Richardson	Fort Rich Charlie Row SFRERA	2280	Ft Richardson	Ft Richardson - Bldg 35750 UST#16 Alt ID 85A

					Ordered Alphabetically by Location
No.	Location	Site Name	No.	Location	Site Name
2281	Ft Richardson	Ft Richardson - Reserve Ctr UST#215 HOT#E5	2338	Ft Wainwright	Ft Wainwright (OU-1) Utilidor Expansn. Drums
2282	Ft Richardson	Ft Richardson Army Reserve UST#244 HOT# E7	2339	Ft Wainwright	Ft Wainwright (2P) Bldg. 3483/3485
2283	Ft Richardson	Ft Richardson - Bldg 59000 UST # 11	2340	Ft Wainwright	Ft Wainwright (OU-1) Birch Hill Radioact
2284	Ft Richardson	Ft Richardson - Bldg 59000 UST #12	2341	Ft Wainwright	Ft Wainwright (OU-1) Bldg. 1567 FTWW-077
2285	Ft Richardson	Fort Rich OUD Grease Pits/Landfill	2342	Ft Wainwright	Ft Wainwright (2P) Bldg. 2250 Pest. Shed
2286	Ft Richardson	Fort Rich OUA Roosevelt Road	2343	Ft Wainwright	Ft Wainwright (OU-4) PPlant Fly Ash Pond
2287	Ft Richardson	Fort Rich Bldg. 47662 Flying Club	2344	Ft Wainwright	Ft Wainwright (OU-1) Beacon to FTWW-066
2288	Ft Richardson	Fort Rich OUA Bldg. 986 POL Lab	2345	Ft Wainwright	Ft Wainwright (RFA D-7) Clear Creek Landfill
2289	Ft Richardson	Fort Rich Bldg. 974	2346	Ft Wainwright	Ft Wainwright (OU-1) (RFA D-8) Dennis Manor
2290	Ft Richardson	Fort Rich Bldg. 750 UST 108	2347	Ft Wainwright	Ft Wainwright (OU-1) FTWW-071 RR Spur
2291	Ft Richardson	Fort Rich Bldg. 755 UST 17 SFRERA	2348	Ft Wainwright	Ft Wainwright (OU-1) Blair Lakes FTWW-024
2292	Ft Richardson	Fort Rich Bldg. 770 USTs 21A & 21B	2349	Ft Wainwright	Ft Wainwright (OU-1) Site N-4 FTWW-074
2293	Ft Richardson	Fort Rich Bldg. 908 South, UST 82	2350	Ft Wainwright	Ft Wainwright (OU-4) FTWW 037 FireTrain Area
2294	Ft Richardson	Fort Rich Bldg. 908 North, UST 33	2351	Ft Wainwright	Ft Wainwright (2P) Bldg. 3483
2295	Ft Richardson	Fort Rich Bldg. 702 UST 4 & 5	2352	Ft Wainwright	Ft Wainwright (2P) Cont. Soil Stockpile
2296	Ft Richardson	Fort Rich Bldg. 710 UST 10	2353	Ft Wainwright	Ft Wainwright (2P) Walden Estates
2297	Ft Richardson	Fort Rich OUD Bldg. 955 Tank 43 SFRERA	2354	Ft Wainwright	Ft Wainwright (2P) Nike Sites "B & C"
2298	Ft Richardson	Fort Rich OUD Bldg. 796 USTs	2355	Ft Wainwright	Ft Wainwright (2P) Bldg. 3595 PPlant UST
2299	Ft Richardson	Fort Rich Bldg. 740 UST 14 DPW Maint	2356	Ft Wainwright	Ft Wainwright (2P) Bldg. 3015 DPW
2300	Ft Richardson	Fort Rich Bldg. 956 UST 104	2357	Ft Wainwright	Ft Wainwright (2P) Bldg. 2112 Airfield
2301	Ft Richardson	Fort Rich Bldg. 952 UST 103	2358	Ft Wainwright	Ft Wainwright (2P) Bldg. 2080
2302	Ft Richardson	Fort Rich Bldg. 47811 UST 72	2359	Ft Wainwright	Ft Wainwright (2P) Bldg. 1060
2303	Ft Richardson	Fort Rich Bldg. 975 UST 38	2360	Ft Wainwright	Ft Wainwright (OU-1) Bldg. 3015 FTWW-004
2304	Ft Richardson	Fort Rich Bldg. 950 UST 102	2361	Ft Wainwright	Ft Wainwright (OU-1) Motor. Bldg. 1054
2305	Ft Richardson	Fort Rich Bldg. 914 UST 137	2362	Ft Wainwright	Ft Wainwright (2P) Bldg. 1191 Landfill Garag
2306	Ft Richardson	Fort Rich Bldg. 39600 UST 58	2363	Ft Wainwright	Ft Wainwright (2P) Bldg. 4051
2307	Ft Richardson	Fort Rich Bldg. 1175 UST 1112	2364	Ft Wainwright	Ft Wainwright (2P) Bldg. 4110A Skating Rink
2308	Ft Richardson	Fort Rich Bldg. 47022 UST	2365	Ft Wainwright	Ft Wainwright (2P) Bldg. 1002 Sewage Lift St
2309	Ft Richardson	Fort Rich OUE Bldg. 35752	2366	Ft Wainwright	Ft Wainwright Bldg 3011 (DEC UST #89)
2310	Ft Richardson	Fort Rich OUD Bldg. 45-590	2367	Ft Wainwright	Ft Wainwright - Bldg 3423
2311	Ft Richardson	Fort Rich OUA Ruff Road	2368	Ft Wainwright	Ft Wainwright - Bldg 4057
2312	Ft Richardson	Fort Rich Bldg. 712 Lube Rack SFRERA	2369	Ft Wainwright	Ft Wainwright - Bldg 3485 UST 321
2313	Ft Richardson	Fort Rich OUC OB/OD Area	2370	Ft Wainwright	Ft Wainwright - Bldg 5004
2314	Ft Richardson	Fort Rich Bldg. 794 SFRERA	2371	Ft Wainwright	Ft Wainwright - Bldg 3479 Vehical Maint.
2315	Ft Richardson	Fort Rich OUD Landfill/FTA	2372	Ft Wainwright	Ft Wainwright - Bldg 1543
2316	Ft Richardson	Fort Rich Bldg. 972 UST 106	2373	Ft Wainwright	Ft Wainwright - Mt Cristal Soil Pile (RFA S-16)
2317	Ft Richardson	Fort Rich Bldg. 47220 UST 207 (Old Boat Shop)	2374	Ft Wainwright	Ft Wainwright - Bldg 2111 T-254 thru T-257 Site 3
2318	Ft Richardson	Ft Richardson - Bldg 975 Tank 38A	2375	Ft Wainwright	Ft Wainwright - Bldg 3481 (RFA S-11)
2319	Ft Richardson	Fort Rich Bldg. 47203 UST 93 Delete Dup Site	2376	Ft Wainwright	Ft Wainwright - Abandoned Birch Hill Tanks SP-7
2320	Ft Richardson	Fort Rich Bldg. 950 Delete Dup Site	2377	Ft Wainwright	Ft Wainwright - Bldg 3425 UST 323
2321	Ft Richardson	Fort Rich Bldg. 975 Delete Dup Site	2378	Ft Wainwright	Ft Wainwright Bldg 1546 BLM Aircraft Fuel Site 2
2322	Ft Richardson	Fort Rich Bldg. 47811 Delete Dup Site		Ft Wainwright	Ft Wainwright - Contaminated Soil Stockpile
2323	Ft Richardson	Fort Rich Bldg. 914	2380	Ft Wainwright	Ft Wainwright - Bldg 3595 Power Plant UST
2324	Ft Richardson	Fort Rich Bldg. 908 South, UST 82 Fld. Office	2381	Ft Wainwright	Ft Wainwright - Bldg 2080
2325	Ft Richardson	Fort Rich OUD Bldg. 796 USTs 27, 28, & 29	2382	Ft Wainwright	Ft Wainwright - Bldg 3015 Pest. Storage DPW
2326	Ft Richardson	Fort Rich Bldg. 710 UST 10, Exch. Serv. Sta. Del	2383	Ft Wainwright	Ft Wainwright - Bldg 1060
2327	Ft Richardson	Fort Rich Bldg. 956 UST 104 Delete Dup Site	2384	Ft Wainwright	Ft Wainwright - Bldg 1191 Landfill garage
2328	Ft Richardson	Fort Rich Bldg. 702 UST 5 DUPLICATE - Delete	2385	Ft Wainwright	Ft Wainwright - Bldg 2062 Boat Shop
2329	Ft Wainwright	Ft Wainwright (2P) Bldg. 3423 Motor Pool	2386	Ft Wainwright	Ft Wainwright - Bldg 4051 Comm. Warehouse
2330	Ft Wainwright	Ft Wainwright (2P) Bldg. 5004	2387	Ft Wainwright	Ft Wainwright - Bldg 2063 Veterinary Clinic
2331	Ft Wainwright	Ft Wainwright (2P) Bldg. 4057	2388	Ft Wainwright	Ft Wainwright - Bldg 4110A Skating Rink
2332	Ft Wainwright	Ft Wainwright (2P) Bldg. 3485 UST 321	2389	Ft Wainwright	Ft Wainwright - Bldg. 2250 (Golf Course Quonset)
2333	Ft Wainwright	Ft Wainwright (2P) Bldg. 3479 Vehicle Maint.	2390	Ft Wainwright	Ft Wainwright - BLDG 1541
2334	Ft Wainwright	Ft Wainwright (2P) Mt. Cristal Soil Pile	2391	Ft Wainwright	Ft Wainwright - Bldg. 4065 Bassett Army Hospital
2335	Ft Wainwright	Ft Wainwright (2P) Bldg. 3481 (RFA S-11)	2392	Ft Wainwright	Ft Wainwright - BLDG. 2108
2336	Ft Wainwright	Ft Wainwright (2P) Bldg. 3425 UST 323	2393	Ft Wainwright	Ft Wainwright - BUILDING 3724 (UST#298)
2337	Ft Wainwright	Ft Wainwright (OU-1) RR Storage Yd FTWW-048	2394	Ft Wainwright	Ft Wainwright - FORT WW BLDG. 1563
	**				

					Ordered Alphabetically by Location
No.	Location	Site Name	No.	Location	Site Name
2395	Ft Wainwright	Ft Wainwright - FORT WW BLDG 4162 UST 308	2452	Gambell	Gambell Village Tank Farm Pipeline
2396	Ft Wainwright	Ft Wainwright (OU-1) Eng Park Drum FTWW-079	2453	Gambell	Gambell Presbyterian Church
2397	Ft Wainwright	Ft Wainwright (OU-1) Drums S. of LF FTWW-080	2454	Girdwood	USPS Girdwood Post Office
2398	Ft Wainwright	Ft Wainwright (OU-1) ChemAgent Site #082	2455	Girdwood	Max's Cafe
2399	Ft Wainwright	Ft Wainwright (2P) Bldg. 1514 Site 1	2456	Girdwood	Portage Lake Boat Facility
2400	Ft Wainwright	Ft Wainwright (2P) Bldg. 2060 Cable TV Bldg.	2457	Girdwood	Mount Alyeska Hotel Site
	Ft Wainwright	Ft Wainwright (2P) Bldg. 1168 Lab / Motor	2458	Girdwood	ASD Girdwood Elementary School
	Ft Wainwright	Ft Wainwright - Bldg 1514, Site 1	2459	Girdwood	MOA - Girdwood Fire Station
	Ft Wainwright	Ft Wainwright - Bldg 2060 Cable TV bldg.	2460	Girdwood	Portage Microwave Repeater
2404	Fort Yukon	Fort Yukon LRRS -Waste Accum (SS01)	2461	Girdwood	Girdwood Microwave Repeater
2405	Fort Yukon	Fort Yukon LRRS -Road Oiling (OT04)	2462	Girdwood	Old Time Grocery #3
2406	Fort Yukon	Fort Yukon LRRS -White Alice (OT05)	2463	Girdwood	USFS Glacier District - Girdwood
2407	Fort Yukon	Fort Yukon LRRS -Landfill #1 (LF02)	2464	Girdwood	UNOCAL - Portage Bulk Plant 0604
2408	Fort Yukon	FAA Fort Yukon VORTAC	2465	Girdwood	Tesoro - Northstore #54
2409	Fort Yukon	Fort Yukon LRRS LUST - (.26) (SS06)	2466	Girdwood	Alaska Railroad Corporation - Tunnel Section
	Fort Yukon	FAA Fort Yukon Quarters Facility	2467	Girdwood	ADOT&PF Girdwood Maintenance Station
	Fort Yukon	FAA Fort Yukon RCAG	2468	Girdwood	Alyeska Resort Maintenance Shop
2412	Fort Yukon	FAA Fort Yukon H Marker Fac.	2469	Glennallen	Alyeska PS 11 Diesel Fuel Skid
	Fort Yukon	Fort Yukon - Old Warehouse	2470	Glennallen	CVEA Glennallen Tank Liner
	Fort Yukon	Alaska Commercial Company - Marina	2471	Glennallen	CVEA Glennallen Plant Mgr Residence
	Fort Yukon	ADFG Fort Yukon Earl Cadzow	2472	Glennallen	CVEA Glennallen Ethylene Glycol
2416	Fort Yukon	Fort Yukon - LRRS - (.26) (SS06)	2473	Glennallen	AMOCO Ahtna Inc. #1
2417	Fort Yukon	BLM Fire Service Heliport Ft. Yukon	2474	Glennallen	AT&T Alascom Glennallen Repeater
2418	Fort Yukon	Fort Yukon LRRS -Power Plant (SD03)	2475	Glennallen	Alyeska PS 11 Block Valve 20 BL2
2419	Gakona	Sourdough Roadhouse	2476	Glennallen	Eagle Air
	Gakona	High Freq Active Auroral Research	2477	Glennallen	Chevron - Glennallen
2421	Gakona	Duffys Roadhouse	2478	Glennallen	Ellis Air Taxi
2422	Gakona	ADOT&PF - Slana M & O ( near Tok?)	2479	Glennallen	Tazlina River Trading Post
2423	Gakona	Mentasta Lodge	2480	Glennallen	Chevron - Glennallen
2424	Galena	Galena AFS - JP4 Fuel Truck Spill	2481	Glennallen	Microwave Site
2425	Galena	Galena AFS - Vehicle Maint/DDT Soil	2482	Glennallen	Glennallen Repeater Site
	Galena	Galena Airport	2483	Glennallen	SEND International, Gulkana
2427	Gambell	St Law Gambell Site 16 Muni Bldg	2484	Glennallen	Copper Valley Electric, Glennallen
2428	Gambell	St Law Gambell Site 17 Army LFs	2485	Glennallen	ADOT&PF - Nelchina Maintenance Station
2429	Gambell	St Law Gambell Site 18 Main Camp	2486	Glennallen	ADFG - Glenn Highway
2430	Gambell	St Law Gambell Site 19 Diatom Earth	2487	Glennallen	ADOT&PF - Nelchina Maintenance Station
	Gambell	St Law Gambell Site 20 Schoolyard	2488	Glennallen	AT&T Alascom TAPS Repeater Kimball Pass
2432	Gambell	St Law Gambell Site 21 Sevuo. Mnt.	2489	Glennallen	AT&T Alascom TAPS Repeater Round Top
	Gambell	St Law Gambell Site 22 CAA Housing	2490	Glennallen	AT&T Alascom TAPS Repeater Stuck
	Gambell	St Law Gambell Site 23 High School	2491	Glennallen	ADOT&PF - Paxson Maintenance Station
2435	Gambell	St Law Gambell Site 24 Muni Bldg db	2492	Glennallen	ADOT&PF - Tazlina Maintenance Station
	Gambell	St Law Gambell Site 25 suspect debr	2493	Grayling	HAROLD'S AIR SERVICE (Near GALENA?)
	Gambell	St Law Gambell Site 26 debris		Gustavus	Gustavus Buried Drum Site
	Gambell	St Law Gambell Site 27 Drum Storage	2495	Gustavus	Gustavus/DOT Airport Lease Lot
	Gambell	St Law Gambell Site 28 Disturbed gr	2496	Gustavus	NPS Glacier Bay Bartlett Cove (GBQ-9 Residence)
2440	Gambell	St Law Gambell Site 01 Landing Area	2497	Gustavus	NPS Glacier Bay - Bartlett Cove (GBA-12 Admin)
2441	Gambell	St Law Gambell Si 02,3 Burial Areas	2498	Gustavus	NPS Glacier Bay Bartlett Cove (GBQ-5 Residence)
	Gambell	St Law Gambell Site 04 Sevuokuk Mnt	2499	Gustavus	NPS Glacier Bay - Bartlett Cove (GBA-10 Shop)
2443	Gambell	St Law Gambell Site 06 Landfill	2500	Gustavus	Gustavus Airport
2444	Gambell	St Law Gambell Site 07 Power Plant	2501	Gustavus	ADOT&PF- Gustavus
	Gambell	St Law Gambell Site 08 West Beach	2502	Gustavus	FAA - Gustavus
2446	Gambell	St Law Gambell Site 09 Asphalt bar	2503	Gustavus	NPS Glacier Bay Bartlett Cove (GBQ-3 Residence)
2447	Gambell	St Law Gambell Sites 10, 11 Trail	2504	Gustavus	Excursion Inlet Cannery
2448	Gambell	St Law Gambell Sites 10, 11 Trail St Law Gambell Site 12 Navvag Dispo	2505	Haines	Haines Cut-Off
2449	Gambell	St Law Gambell Site 13 Radar power	2506	Haines	AT&T Alascom Mt. Ripinski Repeater
2450	Gambell	St Law Gambell Site 13 Radai power St Law Gambell Site 14 Plane Crash	2507	Haines	U.S. Customs Service Dalton Cache Border Sta.
2451	Gambell	St Law Gambell Site 14 Flane Clash St Law Gambell Site 15 Troutman Lk	2508	Haines	Charlies Repair Service (formerly 2nd Ave Auto)
2431	Gailloell	SI LAW GAIHUCH SHE 13 TIOUIMAN LK	<u> </u>	riannes	Charnes Repair Service (formerly 2nd Ave Auto)

No.	Location	Site Name	No.	Location	Site Name
2509	Haines	Bigfoot Auto Service Incorporated	2566	Homer	Homer Airport Tesoro
2510	Haines	Haines One-Mile Lift Station	2567	Homer	Roost, The Homer Airport
2511	Haines	Haines Public Works Shop	2568	Homer	Kenai Supply - Homer
2512	Haines	Beach Road Lift Station- Haines	2569	Homer	Homer Intermediate School
2513	Haines	Northern Timber Corporation - Haines	2570	Homer	Alascom - Diamond Ridge Site
2514	Haines	Haines Boat Harbor	2571	Homer	Homer, City of - Public Works Building
2515	Haines	Haines Home Building Supply	2572	Homer	JJ&R Enterprises
2516	Haines	33 Mile Roadhouse - Haines	2573	Homer	Alaska Oil Sales Homer Bulk Facility
2517	Haines	AT&T Alascom Sullivan River Repeatr	2574	Homer	Maritime Helicopters, Inc.
2518	Healy	Williams Healy Tank Farm	2575	Homer	Homer Air
2519	Healy	AT&T Alascom Healy Repeater	2576	Homer	Airport Texaco (Homer)
2520	Healy	Usibelli Coal Mine (Lignite Creek) LCF-3 tank	2577	Homer	Kenai Peninsula Borough - Homer Middle School
2521	Healy	Usibelli Coal Mine (Lignite Creek) LCF-10, LCF-11	2578	Homer	FAA - Homer VOR
2522	Healy	ARRC - Garner section	2579	Homer	ADOT&PF - Homer Airport
2523	Healy	ARRC - Healy RR Section	2580	Homer	Kenai Peninsula Borough Intermediate School
2524	Healy	Matanuska Telephone Association	2581	Homer	Paul Banks Elementary School
2525	Healy	Larrys Healy Service	2582	Homer	Homer Bailing Facility - Landfill 1
2526	Healy	Evans Construction	2583	Homer	Homer Small Boat Harbor
2527	Healy	Suntrana Mine Site	2584	Homer	City of Homer - Bridge Cr Pump Sta.
2528	Healy	Residence - NHN Carbon Way	2585	Homer	KBBI Transmitter
2529	Healy	Healy Roadhouse	2586	Homer	HEA - Homer Facility
2530	Healy	ARRC - Carlo RR Section	2587	Homer	Sunny Service Station
2531	Healy	Usibelli Coal Mine LCF-4, LCF-5, LCF-6, LCF-7	2588	Homer	ADOT&PF - Homer Maintenance Shop
2532	Healy	ADOT&PF - Healy Maintenance Facility	2589	Homer	Homer Airport Tesoro-Columbus Distributing
2533	Holy Cross	Holy Cross Lift Station	2590	Homer	FAA - Homer VOR
2534	Holy Cross	ADOT&PF SREB - Holy Cross Airport	2591		
2535		Chevron Tank Farm - Homer	2592	Hoonah Hoonah	AT&T Alascom Hoonah Relay
	Homer		2593		FAA - Sisters Island APC - Homeshore LTF
2536 2537	Homer	Homer Auto and Truck Repair	2594	Hoonah Hoonah	APC - Homesnore LTF  APC - Whitestone Harbor LTF
2538	Homer Homer	Asphalt Plant Remnants Ohlson Mt. DERA Site	2595	Hoonah	APC - Whitestone Harbor LTF  APC - Salt Lake Bay LTF
2539	Homer	Bradley Lake Main POL Facility	2596	Hoonah	APC - Sait Lake Bay LTF  APC - Eight Fathom Bight LTF & Cmp
2540	Homer	Eagle Lake Dump Site	2597	Hooper Bay	
2541	Homer	Homer Airport Spill	2598	Норе	Sea Lion Corp. Tank Farm #7 Overfil
2542	Homer	Greatland Supply	2599	Норе	Sunrise Campground Alascom - Windy Point Repeater
2543	Homer	Homer Intermediate School	2600	Houston	Houston Landfill
2544			2601		
2545	Homer	South Peninsula Hospital Heat. Fuel	2602	Houston	ARRC - Sunshine Sec. Yd.
	Homer	Bradley Lake Hydroelectric Project		Houston	Houston Fire Hall
2546	Homer	Terminal Oil Sales	2603	Houston	ARRC MP 56 Parks Hwy.
2547	Homer	D & S Trucking	2604	Hughes Huslia	Central Alaska Gold Company
2548	Homer	Homer 3858 Lake Street	2605		Huslia Former AVEC Tank Farm
2549	Homer	Homer Small Boat Harbor	2606	Huslia	Huslia Former City Tank Farm
2550	Homer	PTI - Homer UST Closure	2607	Huslia	Huslia School Barrel Transfer Site
	Homer	Bunnell's Subdivision-Homer		Huslia	FAA - Huslia VOR
	Homer	AT&T Alascom Diamond Ridge RRS		Hydaburg	Haida Oil Tank Farm
2553	Homer	McNeil Canyon School UST	2610	Hydaburg	Natzuhini Maintenance Shop
2554	Homer	Homer Bailing Facility - Landfill 2	2611	Hydaburg	Soda Bay Shop Spill
2555	Homer	Homer Council on the Arts Spill	2612	Iliamna	Big Mountain RRS SS013
	Homer	Wells Fargo Bank - Homer	2613	Iliamna	Big Mountain RRS SS015
2557	Homer	Homer Port and Harbor	2614	Iliamna	Iliamna Airport
2558	Homer	Kenai Peninsula Borough-Homer Bailing Facility	2615	Iliamna	Iliamna AFB Drum Cache 2
2559	Homer	Fritz Creek General Store - Homer	2616	Iliamna	Iliamna Lake Resort
2560	Homer	Kenai Peninsula Borough S. Peninsula Hospital	2617	Iliamna	Iliamna Lake Resort
2561	Homer	UAF, Homer Research Station	2618	Iliamna	FAA - Iliamna Facility
2562	Homer	UA Kenai Peninsula College/Homer	2619	Iliamna	FAA Iliamna Station FSS
2563	Homer	Homer Police Department	2620	Iliamna	Iliamna Airport Lot 4A Block 1200
2564	Homer	Laidlaw-Homer Bus Yard	2621	Iliamna	Iliamna Lake Resort
	Homer	Bradley Lake Hydroelectric Project	2622	Iliamna	Iliamna Airport Runway 17 Jet A Fuel Spill

		Q1. N			Ordered Alphabetically by Location
No.	Location	Site Name	No.	Location	Site Name
2623	Indian	ACS Indian Substation	2680	Juneau	Fisherman's Bend
2624	Indian	Defense Energy Indian Booster Pump Station	2681	Juneau	Lemon Creek Correctional Center
2625	Indian	USDOD - DFSC - Indian Pump Station	2682	Juneau	CBJ - Fleet Maintenance
2626	Jim River	ADOT&PF - Jim River M & O Station	2683	Juneau	FAA - Lena Point RCAG Facility
2627	Juneau	Prospector Hotel	2684	Juneau	Driftwood Lodge
2628	Juneau	Lemon Creek Stockpile	2685	Juneau	PTI - Juneau Glacier Highway
2629	Juneau	Construction Machinery IncJuneau	2686	Juneau	AEL&P - Snettisham Powerhouse
2630	Juneau	Snettisham Power Plant	2687	Juneau	Harborview School - Juneau
2631	Juneau	Engineer's Cutoff RV Park	2688	Juneau	CBJ Outer Drive Utility Station
2632	Juneau	Skateboard Park	2689	Juneau	CBJ Twin Lakes Utility Station
2633	Juneau	Beckerman Residence	2690	Juneau	CBJ Salmon Creek Utility Station
2634	Juneau	Goldbelt Place Building	2691	Juneau	Auke Bay Harbor - Juneau
2635	Juneau	Lessmeier Residence	2692	Juneau	Riverbend / Dimond Park
2636	Juneau	Wings Aircargo Building	2693	Juneau	Delta Western Juneau Tank Farm
2637	Juneau	Lemon Creek Police Station	2694	Juneau	Cameron Plumbing and Heating
2638	Juneau	Fritz Cove Landslide	2695	Juneau	Alaska Dept. of Public Safety - Jun
2639	Juneau	Residence - Bleakley Birch Lane	2696	Juneau	NETS Building
2640	Juneau	Harborview School UST	2697	Juneau	Gold Street Mystery
2641	Juneau	AT&T Alascom Wheeler Creek Repeater	2698	Juneau	Garrison-Stone Partnership
2642	Juneau	MacKinnon Apartments UHOT	2699	Juneau	Skateboard Park Right-of-Way
2643	Juneau	Residence - Nancy Street Jnu	2700	Juneau	Mike's Airport Express
2644	Juneau	USR Juneau Soil Treatment Facility	2701	Juneau	AT&T Alascom Bessie Comm. Relay
2645	Juneau	Lemon Creek Correctional Center	2702	Juneau	Residence - Harris Street Lot 2
2646	Juneau	Reliable Sheet Metal - Juneau	2703	Juneau	Juneau Former AMHS Building
2647	Juneau	R&M Engineering - Juneau	2704	Juneau	Juneau State Office Building HOT
2648	Juneau	Juneau AAOF 300-gal Used oil tank	2705	Juneau	Goldbelt Avenue USTs
2649	Juneau	Williams Express Store #5034 - Juneau	2706	Juneau	CBJ - Downtown Fire Station
2650	Juneau	Aero Services, Juneau Airport	2707	Juneau	Capitol Disposal Landfill - Juneau
2651	Juneau	Harborview Elementary School	2708	Juneau	Unocal - #6431 Downtown Station
2652	Juneau	Cameron Plumbing & Heating, Incorporated	2709	Juneau	Temsco Helicopters - Jnu Heliport
2653	Juneau	Aero Services Incorporated	2710	Juneau	CBJ - Public Works Utilities Division
2654	Juneau	11 mile Communications Site	2711	Juneau	Chevron - Airport (Pauls Chevron)
2655	Juneau	Juneau Dairies District, Incorporated	2712	Juneau	CBJ - South Franklin St Lift Station
2656	Juneau	ERA Helicopters, Juneau	2713	Juneau	PTI- Juneau Cessna Drive
2657	Juneau	Alaska Marine Lines	2714	Juneau	PTI - Juneau Main Street
2658	Juneau	Juneau Ready Mix Incorporated	2715	Juneau	CBJ Juneau Airport Maintenance Facility
2659	Juneau	NC Machinery Company	2716	Juneau	CBJ Valley Court Lift Station
2660	Juneau	Temsco Helicopters	2717	Kake	AT&T Alascom Gunnuk Repeater
2661	Juneau	Unocal - #0313 Tank Farm - Juneau	2718	Kake	AT&T Alascom Kake Relay
2662	Juneau	Aurora Harbor Fuel Dock - Juneau	2719	Kake	APC - Rowan Bay Camp and LTF
2663	Juneau	Unocal - #6431 Downtown Station	2720	Kake	APC - N. Saginaw Bay LTF
2664	Juneau	CBJ - Auke Bay Fire Station	2721	Kaktovik	Demarcation Point / DERP
2665	Juneau	CBJ - Well Field in Last Chance Basin	2722	Kaktovik	South Barter Island Barrel Dump
2666	Juneau	Lewis Motors, Incorporated	2723	Kaktovik	Barter Island DEW - Old Dump Site
2667	Juneau	Juneau Pioneers Home	2724	Kaktovik	Barter Island DEW - Bladder Diesel
2668	Juneau	Bruce D. Morley, Incorporated	2725	Kaktovik	Barter Island DEW - JP-4 Spill
2669	Juneau	Hildre Porta Shop - Juneau	2726	Kaktovik	Barter Island DEW - Runway Dump
2670	Juneau	Ward Air	2727	Kaktovik	Griffin Point / DERP
2671	Juneau	AEL& P Taku Inlet East Terminal Snettisham	2728	Kaktovik	Manning Point / DERP
2672	Juneau	Alaska Federal Savings, Juneau	2729	Kaktovik	Kaktovik Kaveolook School
2673	Juneau	Capital School UST General Tank #2 - Juneau	2730	Kaktovik	Amoco Kavik Unit #1
2674	Juneau	Delta Air Cargo	2731	Kaktovik	Barter Island - Staging Area
2675	Juneau	Auke Bay Garage	2732	Kaktovik	Barter Island DEW - POL Catchment
2676	Juneau	Chevron - Valley Chevron	2733	Kaktovik	Barter Island DEW - Weather Stat
2677	Juneau	Holland America Westours	2734	Kaktovik	Barter Island DEW - POL Tanks
2678	Juneau	Alaska Laundry and Cleaners - Juneau	2735	Kaktovik	Barter Island DEW - Contamin. Ditch
2679	Juneau	Douglas Trucking		Kaktovik	NSB Kaktovik Power Plant Tank Farm
					• • • • • • • • • • • • • • • • • • • •

No.	Location	Site Name	No.	Location	Site Name
2737	Kaktovik	Barter Island DEW - Air Terminal	2794	Kenai	Kenai Texaco
2738	Kaktovik	Barter Is. DEW - Fuel Tanks (ST018)	2795	Kenai	Robinson's Mini Mall
2739	Karluk	PTI Communications, Karluk Office	2796	Kenai	Rodger's Tesoro Station
2740	Kasilof	Thrapp #1	2797	Kenai	One Stop Grocery
2741	Kasilof	Polar Equipment Kasilof Dock	2798	Kenai	Enstar Natural Gas Company-Beaver Creek
2742	Kasilof	Kasilof River Fish Buying Station	2799	Kenai	Tesoro Northstore #206
2743	Kasilof	Tustumena Elementary School	2800	Kenai	ADOT&PF North Kenai Maintenance Facility
2744	Kenai	Dave Brown Property	2801	Kenai	Old Time Grocery
2745	Kenai	Beaver Creek	2802	Kenai	Tesoro Northstore #202
2746	Kenai	Silvertip Storage Yard	2803	Kenai	Tesoro South Terminal
2747	Kenai	Old Keener Property	2804	Kenai	Kenai Landfill - Old
2748	Kenai	Kenai Vocational Center	2805	Kenai	Kenai Elementary School
2749	Kenai	Beaver Creek Measurement Building	2806	Kenai	Halliburton Services Trading Bay Rd
2750	Kenai	Arctic Pipe Inspection, Inc.	2807	Kenai	Drift River Facility -Tank 4
2751	Kenai	Drift River Facility -Tank 3	2808	Kenai	Drift River Facility -Tank 2
2752	Kenai	Buddy's Garage	2809	Kenai	Daubenspeck Property
2753	Kenai	Otis Engineering	2810	Kenai	Kenai Gas Field Pad 33-1
2754	Kenai	Schlumberger Wireline Services	2811	Kenai	Tesoro Northstore #206
2755	Kenai	Spruce Haven Estates Subd. Lot 7	2812	Kenai	Kenai Aviation Service
2756	Kenai	Quality Asphalt	2813	Kenai	Spenard Building Supply-North Kenai
2757	Kenai	Kim Lane Drum Site	2814	Ketchikan	Ketchikan Spruce Mill
2758	Kenai	Beaver Creek Produced Water Spill	2815	Ketchikan	USCG Point Higgins Stockpile
2759	Kenai	Cannery Loop 2 Pelch Drilling Rig	2816	Ketchikan	USCG Baranof Avenue
2760	Kenai	Helmsman Street Drums	2817	Ketchikan	Silver Bay Shop
2761	Kenai	Inlet Salmon	2818	Ketchikan	North Residence
2762	Kenai	Kenai Courthouse	2819	Ketchikan	Lighthouse Marine Repair Shop
2763	Kenai	Beaver Creek Petrolite KG-120	2820	Ketchikan	Ketchikan Credit Union One HOTs
2764	Kenai	UNOCAL Chem/Cabin Lake Drum Site	2821	Ketchikan	Naha Bay Cannery
2765	Kenai	Kenny Carver Drilling	2822	Ketchikan	Swan Lake Hydroelectric Facility - Ketchikan
2766	Kenai	FAA Kenai Station EOF Building 600	2823	Ketchikan	Ketchikan Correctional Center
2767	Kenai	FAA Kenai Station EOF Building 300	2824	Ketchikan	Ketchikan Public Works Warehouse
2768	Kenai	FAA Kenai Station - Bldg. 403 (VOR)	2825	Ketchikan	Ketchikan Public Works Waterlouse  Ketchikan Public Utilities - Water Division
2769		Kenai Packers-Russian Orthodox Chur	2826	Ketchikan	Unocal #6263 (Former) - Ketchikan
2770	Kenai Kenai	FAA Kenai Station EOF Bldg. 20	2827	Ketchikan	76 Products Company Service Station #6263
2771	Kenai		2828	Ketchikan	Temsco Helicopters Penninsula Point Facility
2772		Halliburton Services MP15.5 Spur HW	2829	Ketchikan	
	Kenai	Daubenspeck Property			Temsco Helicopters
2773	Kenai	Tract A Chester Egner Subdivision	2830	Ketchikan	Ketchikan Airport Maintenance Building USTs
2774	Kenai	Weaver Brothers Fueling Facility	2831	Ketchikan	Alaska Airlines - Ketchikan GSE Building
2775	Kenai	ADOT&PF Bernice Lake Maintenance Facility	2832	Ketchikan	KIA - Ketchikan Air
2776	Kenai	Alyeska Sales & Service	2833	Ketchikan	Chevron - Lighthouse
2777	Kenai	Kenai Air Alaska Inc., Tank 3	2834	Ketchikan	Gas At Last - Ketchikan
2778	Kenai	Tesoro Northstore #204 - 2006		Ketchikan	Taquan Air (Ketchikan Air Service/Temsco)
-,,,	Kenai	Wildwood Village Facility		Ketchikan	Unocal #6263 (Former) Ketchikan
	Kenai	Kenai Public Safety Building		Ketchikan	Waterfall Group - Westflight Building
2781	Kenai	Tesoro Northstore #204	2838	Ketchikan	AT&T Ketchikan Toll Center
2782	Kenai	Kenai Airport Generator		Ketchikan	ADOT&PF Main Shop Ketchikan
	Kenai	Wildwood Service Station - Chevron	2840	Ketchikan	Madison Lumber & Hardware
	Kenai	Kenai Air Alaska	2841	Ketchikan	Ketchikan Pulp Company - Instrument Shop
	Kenai	Kenai Packers -Pacific Star Seafood	2842	Ketchikan	Tatsudas Ward Cove Market
	Kenai	McLane and Associates	2843	Ketchikan	Ketchikan Wastewater Pump Station No 1
	Kenai	G & M Chevron	2844	Ketchikan	Yellow Taxi Sourdough Cab
	Kenai	HEA - Kenai Facility		Ketchikan	Ketchikan Tank Farm
	Kenai	Aviation Insurance of Alaska		Ketchikan	Herring Bay Lumber Company
	Kenai	USFWS - Kenai Airport	2847	Ketchikan	KPC Marguerite Bay Logging Area
2791	Kenai	Kenai National Guard Armory		Ketchikan	Bailey Power Plant
2792	Kenai	SouthCentral Air, Inc.	2849	Ketchikan	USFS Gold Standard Mine
2793	Kenai	Kenai Air Alaska II Facility	2850	Ketchikan	North Residence

NI.	T 4	Cita Nama	NI a	T	Cita Name
No.	Location	Site Name	No.	Location	Site Name
2851	Ketchikan	KPC Klu Bay Logging Camp	2908	Kodiak	Bell's Flats Welborn/Stratton Drums
2852	Ketchikan	Ketchikan Airport Hanger #3 HOT	2909	Kodiak	USCG Kodiak Site 24 Drum Disp. Area
2853	Ketchikan	KPC Neets Bay SW Logging Facilities	2910	Kodiak	Oberg Rental
2854	Ketchikan	KPC Hassler Island Log. Camp	2911	Kodiak	USCG Kodiak Site 27A Building 585
2855	Ketchikan	USFS Lancaster Cove LTF	2912	Kodiak	USCG Kodiak Site 20 Hangar 2
2856	Ketchikan	KPC Francis Cove LTF	2913	Kodiak	USCG Kodiak Site 21 Maint. Bldg. 19
2857	Ketchikan	Shoup Street Substation	2914	Kodiak	USCG Kodiak Site 26 Navy LF Pb
2858	Ketchikan	Harbor Point Former South Coast Shop	2915	Kodiak	USCG Kodiak Site 28 Former Bldg. 17
2859	Ketchikan	Barber & Eichner Site	2916	Kodiak	USCG Kodiak Site 29 Building S3
2860	Ketchikan	Westside Service Station Ketchikan	2917	Kodiak	USCG Kodiak Site 30 Bldg. Stand S16
2861	Ketchikan	Ketchikan Public Utilities - Telephone Division	2918	Kodiak	USCG Kodiak Site 31 Nyman LPb Waste
2862	Kiana	AKARNG Kiana FSA	2919	Kodiak	USCG Kodiak Site 32 Marine Sediment
2863	King Salmon	King Salmon Air Station SS19	2920	Kodiak	Kodiak Armory
2864	King Salmon	King Salmon Air Station SS21	2921	Kodiak	Birch Street Heating Oil Spill
2865	King Salmon	King Salmon Air Station SS16	2922	Kodiak	FAA Woody Island Bldg. 400
2866	King Salmon	King Salmon Air Station SD09	2923	Kodiak	FAA Woody Island Bldg. 401
2867	King Salmon	King Salmon AS Rapids Camp Beachdoc	2924	Kodiak	FAA Woody Island Bldg. 603
2868	King Salmon	NPS Katmai Spill	2925	Kodiak	Tom Boyer Residence
2869	King Salmon	King Salmon Air Station DP23	2926	Kodiak	USPS Kodiak Post Office
2870	King Salmon	King Salmon Air Station SS20	2927	Kodiak	Kodiak Fire Department
2871	King Salmon	King Salmon Air Station SS17	2928	Kodiak	St. Paul (Small Boat) Harbor
2872	King Salmon	King Salmon Air Station DA033	2929	Kodiak	Kodiak "Y" Intersection
2873	King Salmon	Charlie's Sport Shop	2930	Kodiak	ADOT&PF SREB - Kodiak
2874			2930		
	King Salmon	Bristol Bay Contractors		Kodiak	Former Kodiak City Market Building
2875	King Salmon	Quinnat Landing Hotel-King Salmon	2932	Kodiak	USCG Lake Louise Drive Release
2876	King Salmon	King Salmon Air Station OT18	2933	Kodiak	USCG Kodiak Tank N38T
2877	King Salmon	King Salmon Air Station DP13	2934	Kodiak	Kodiak Public Library
2878	King Salmon	King Salmon Air Station LF06	2935	Kodiak	Kodiak Public Safety Building Lot
2879	King Salmon	King Salmon AS Rapids Camp Gen Pad	2936	Kodiak	USR - Bruhn Point
2880	King Salmon	King Salmon AS Rapids Camp Septic	2937	Kodiak	Brechan Storage Yard
2881	King Salmon	King Salmon AS Rapids Camp Landfill	2938	Kodiak	ADOT&PF Airport Maintenance Shop-Kodiak
2882	King Salmon	ADFG King Salmon Facility	2939	Kodiak	USCG Loran C Station Sitkinak
2883	King Salmon	Peninsula Airways, King Salmon Airport	2940	Kodiak	Island Hoppers-Kodiak
2884	King Salmon	NPS King Salmon, Katmai Park	2941	Kodiak	Terror Lake Hydroelectric Plant-93
2885	Klawock	Klawock Trailer Court	2942	Kodiak	Kodiak, City of-Wastewater Treatment Plant
2886	Klawock	Klawock Hatchery Spill	2943	Kodiak	Deveau Building Company-Kodiak
2887	Klawock	East Marble Island LTF	2944	Kodiak	ADOT&PF Kodiak Maintenance Facility
2888	Klawock	Klawock Hatchery	2945	Kodiak	USCG-Kodiak Building 12-T-P30 UST
2889	Klawock	ADOT&PF - Klawock Maintenance Station	2946	Kodiak	Kodiak City of-Cook Inlet Processing Facility
2890	Klawock	Black Bear, Inc.	2947	Kodiak	Kodiak City of-Dog Bay Harbor Used Oil
2891	Klawock	Klawock Delta Fuels - Klawock	2948	Kodiak	Kodiak, City of-Former Biodry Facility
2892	Klawock	Klawock Island Biocell	2949	Kodiak	Kodiak, City of-Kodiak Public Airport
2893	Klawock	Derry Maintenance Shop	2950	Kodiak	Kodiak, City of-Public Works Facility
2894	Klawock	KPC Naukati Logging Camp	2951	Kodiak	Kodiak, City of-Pearson Cove Lift Staiton #4
2895	Klawock	Klawock Industrial Site	2952	Kodiak	USFWS - Kodiak NWR Headquarters
2896	Klawock	Klawock Hatchery Spill	2953	Kodiak	Kodiak Electric Assoc. Warehouse
2897	Klawock	Klawock City Shop	2954	Kodiak	Kodiak State Trooper Building
2898	Klawock	APC - Cape Pole LTF and Camp	2955	Kodiak	Terror Lake Hydroelectric Plant-91
2899	Klawock	USFS El Capitan Log Transfer Fac.	2956	Kodiak	Hertz Car and Truck Rental - Kodiak
2900	Kodiak	USCG Kodiak Site 19 Hangar 1	2957	Kodiak	USCG - Quartermaster MA7 - MA8, Site 14
2901	Kodiak	Kodiak Community College	2958	Kodiak	JD&S Manns Service Rentals
2902	Kodiak	USCG Kodiak Site 17 Steam Plnt N-34	2959	Kodiak	Kodiak, City of-Lower Reservoir Pump
2903	Kodiak	ADOT&PF Griffin Bldg.	2960	Kodiak	Kodiak, City of-Lift Staiton #1
2904	Kodiak	USCG Kodiak Site 07B Barrel Stor. 2	2961	Kodiak	USFWS - Kodiak NWR Lilly Lake Float Plane Stall
2905	Kodiak	USCG Kodiak Site 13 Drum Disposal 2	2962	Kodiak	USFWS - Kodiak NWR Airplane Hangar
2906	Kodiak	USCG Kodiak Site 14 Ortrmstr. MA7-8	2963	Kodiak	Kodiak, City of-Pillar Creek Pump Station
2907	Kodiak	Kraft's Dept. Store/Sm. Boat Harbor	2964	Kodiak	Kodiak, City of-Final Creek Fullip Station  Kodiak, City of-Kodiak Police Department
2301	IXOUIAK	Mana Dept. Store/Siii. Doat Haivoi	270 <del>4</del>	ixouiak	INOUIAK, CITY OI-NOUIAK FOIICE DEPARTITION

No.	Location	Site Name	No.	Location	Ordered Alphabetically by Location Site Name
2965	Kodiak	USCG - Kodiak Coast Guard Tank S38	3022	Kotzebue	Kotzebue LRRS SS010 Solvent Spill
2966	Kodiak	USCG - Kodiak Coast Guard Support WOT-1	3023	Kotzebue	Alaska Commercial Prop Kotzebue
2967	Kodiak	USCG-Kodiak Coast Guard Tank S37	3024	Kotzebue	Kotzebue Army Aviation Facility
2968	Kodiak	PTI Warehouse-Kodiak	3025	Kotzebue	Hanson Trading Post/Kotzebue Development
2969	Kodiak	USCG-Kodiak Site #18 and #24	3026	Kotzebue	AKANG Armory- Kotzebue OMS
2970	Kodiak	PTI Central Office-Kodiak	3027	Kotzebue	FAA - KOTZEBUE
2971	Kodiak	USCG-Kodiak R-4 & R-5	3028	Kotzebue	Kotzebue NANA UST
2972	Kodiak	USCG-Kodiak S36	3029	Kotzebue	AT&T Alascom Kotzebue Earth Station
2973	Kodiak	USCG-Kodiak Bldg N1 PW Garage Tk PT1	3030	Kotzebue	Kotzebue LRRS SS012 Spill No. 2 and 3
2974	Kodiak	Laidlaw Bus Barn (Kodiak)	3031	Kotzebue	Kotzebue LRRS SS012 Spin No. 2 and 3
2975	Kodiak	USCG-Kodiak Site #21	3032	Kotzebue	Kotzebue LRRS SS016 Buildings 101 & 102
2976	Kodiak	USCG-Kodiak CGES Gas Station	3033	Kotzebue	Kotzebue LRRS SS018 Truck Fill Stand
2977	Kodiak	Alaska Airlines - Kodiak	3034	Kotzebue	Kotzebue LRRS ST005 Beach Tanks
2978	Kodiak	Petro Express Kodiak	3035	Kotzebue	Kotzebue LRRS SS014 East Tanks Site
2979	Kodiak	ADFG - Kodiak Airport	3036	Kotzebue	Kotzebue LRRS SS014 East Talks Site  Kotzebue LRRS SS019 South Fence Spill
2980	Kodiak	Brechan Enterprises Equipment Yard	3037	Kotzebue	Kotzebue LRRS SS020 Septic Holding Tank
2981	Kodiak	FAA - Woody Island	3038	Kotzebue	Kotzebue LRRS SS020 Septic Floriding Fank  Kotzebue LRRS SS002 Former Landfill
2982	Kodiak	Kodiak Police Dept	3039	Kotzebue	Kotzebue LRRS SS015 Former Power Plant
2983	Kodiak	Kodiak, City of-Kodiak Police Station	3040	Kotzebue	Sikusuilag Hatchery
2984	Kodiak	Kodiak, City of-Kodiak Ponce Station  Kodiak, City of-Kodiak Spruce Cape	3041	Kotzebue	Residence - 698 Otter Street
2985	Kodiak	MarkAir - Kodiak	3042	Kotzebue	NANA Multi-Purpose Building
2986	Kodiak	Kodiak Baptist Mission	3042	Kotzebue	ADOT&PF Troopers Bldg Kotzebue
2987	Kodiak	Osborne Property-Kodiak	3043	L. Minchumina	FAA - Lake Minchumina UST 57-A-04
2988	Kodiak	USCG Kodiak UST 471-AT HOT	3045	L. Minchumina	FAA - Lake Minchumina UST 57-A-05
2989	Kodiak	Pillar Mountain RRS OT01	3045	L. Minchumina	FAA - Lake Minchumina USI 37-A-03
2990	Kodiak	Residence - 1117 Steller Way HHOT	3040	L. Minchumina	FAA - Lake Minchumina Bldg 106
2991	Kodiak	Kodiak Fish Tech Center UST	3048	Little Diomede	AKARNG Little Diomede FSA
2992	Kodiak	USCG Spruce Cape Facility	3049	M. Hot Spring	Manley Power Plant
2993	Kodiak	Afognak Koncor Logging Camp	3050	M. Hot Spring	
2993	Kodiak	Kodiak Public Library-Culvert Spill	3050		Manley Hot Springs Resort ADOT&PF - Manley Maintenance Station
2995	Kodiak	Waldo Center	3051	M. Hot Spring Marshall	Marshall School Water Sewer Upgrade
2996	Kodiak	MarkAir Facility-Kodiak	3053	McGrath	Walseth Air Force Base
2997	Kodiak	USCG-Kodiak Bldg N2-WW Treatment Plt Tk N2	3054	McGrath	Alaska Commercial Prop McGrath Lot 1
2998	Kodiak	USCG-Kodiak, Boathouse (UST 17) Building 23	3055	McGrath	FAA McGrath Airport Building 206
2999	Kodiak	AT&T Alascom Kodiak Earth Station 1	3056	McGrath	Tatalina LRRS UST Spill/Leak
3000	Kodiak	USCG-Kodiak Site #15, Peterson School UST	3057	McGrath	Alaska Commercial Prop McGrath Lot 2
3000	Kodiak	JD&S Manns Service Rentals	3058	McGrath	Tatalina LRRS OT006 Airstrip
3001	Kodiak	USCG-Kodiak Coast Guard Support T2 Building	3059	McGrath	Tatalina LRRS UST# 3065-1
3002	Kodiak	Kodiak Sanitation	3060		Tatalina LRRS US1# 5005-1 Tatalina LRRS LF010 Landfill 1
3003	Kodiak	USCG-Kodiak T-40	3060	McGrath McGrath	Tatalina LRRS SS007 WAA #3
				McGrath	
3005 3006	Kodiak Kodiak	Speedee Kraft-Bells Flats Kodiak, City of-Pier II	3062 3063	McGrath	Tatalina LRRS DP005 Hardfill #2
	Kodiak			McGrath	Tatalina LRRS SS001 Spill/Leaks 6&7 Tatalina LRRS SS009 Spill/Leak 5
		Peninsula Airways - Kodiak Airport	3064		
3008	Kodiak	Kodiak, City of-Womans Bay Fire Station		McGrath	Tatalina LRRS OT012 White Alice Site
	Koliganek	Koliganek Vill. Council Office Bldg	3066	McGrath	ADOT&PF - McGrath Airport - Retardant Ramp
3010	Kongiganak	AKARNG Kongiganak FSA	3067	Mentasta Lake	Mentasta Village Clinic
3011	Kotlik	Alaska Commercial Prop Kotlik	3068	Mentasta Lake	Mentasta School
3012	Kotzebue	Kotzebue LRRS ST004 ASTs	3069	Metlakatla	AT&T Alascom High Mountain Repeater
3013	Kotzebue	Kotzebue LRRS SS011 Jet Fuel Spill	3070	Meyers Chuck	AT&T Alascom Meyers Chuck Repeater
3014	Kotzebue	Kotzebue LRRS SS008 Barracks Pad	3071	Minto	Alyeska PS 07 Drainfields Spill
3015	Kotzebue	Kotzebue LRRS SS001 Waste Accum. Area #1	3072	Minto	Alyeska PS 07 Leachfield
3016	Kotzebue	Kotzebue LRRS SS006 Spill Number 1	3073	Minto	Alyeska PS 06 JP4 Fueling Facility
3017	Kotzebue	Kotzebue LRRS SD003 Road Oiling	3074	Minto	Alyeska PS 07 Turbine Fuel Offload.
3018	Kotzebue	Kotzebue LRRS SS007 Former H2O Supply Lk	3075	Minto	Alyeska PS 06 Therminol Spill Site
3019	Kotzebue	Kotzebue LRRS SS017 Former Nav Aid Bldg.	3076	Minto	Alyeska PS 07 F212 Excavation
3020	Kotzebue	Kotzebue LRRS AOC 8 White Alice Garage	3077	Minto	Dalton Highway Mile Post 7 Tanker Rollover
3021	Kotzebue	Kotzebue LRRS SS009 PCB Spill Site	3078	Moose Pass	Moose Pass Elementary School-Tank C

		~		1	Ordered Alphabetically by Location
No.	Location	Site Name	No.	Location	Site Name
3079	Moose Pass	ADOT&PF Moose Pass Yard	3136	Nikiski	Kustatan River No. 1 Drill Site
3080	Moose Pass	Moose Pass Elementary School-Tank B	3137	Nikiski	Dresser Atlas-Mile 22.5 North Kenai Road
3081	Moose Pass	Moose Pass Elementary School-Tank A	3138	Nikiski	Tesoro Northstore #201- Nikiski
3082	Moose Pass	Lots 4 & 5 Moose Pass Townsite	3139	Nikiski	Lamplight Chevron
3083	Moose Pass	ADFG Trail Lakes Hatchery	3140	Nikolai	Pitka Point/Salmon River Roadhouse
3084	Moose Pass	Summit Lake Lodge	3141	Nikolai	ADOT&PF SREB - Nikolai Airport
3085	Moose Pass	Alascom - Tern Lake Repeater	3142	Nikolski	Nikolski Powerhouse
3086	Moose Pass	ADOT&PF - Moose Pass Maintenance Station	3143	Ninilchik	Icicle Seafoods - Ninilchik Plant
3087	Moose Pass	Alascom - Moose Pass Microwave	3144	Ninilchik	Laidlaw Transit-Ninilchik
3088	Moose Pass	Trail Lake Lodge	3145	Ninilchik	Ward's Cove Packing - Chisik Island
3089	Naknek	Bristol Bay Borough - Lift Station #1	3146	Ninilchik	Saint Peter United Methodist Church
3090	Naknek	Bristol Bay Borough - Lift Station #2	3147	Ninilchik	Ninilchik Elementary School
3091	Naknek	Bristol Bay Borough - Lift Station #3	3148	Ninilchik	ADOT&PF Ninilchik Maintance Facility
3092	Naknek	Omni Enterprises City Market	3149	Nome	Nome Barrel Dump (Lee's Camp)
3093	Naknek	ADOT&PF - Naknek UST	3150	Nome	Nome Spit /DERP/Nome Area Site 1
3094	Naknek	Peninsula Airways, Naknek-Tibbetts Field	3151	Nome	Cape Nome (ACS) /DERP/ Area Site 2
3095	Naknek	Naknek Cannery	3152	Nome	Nome Field Site "R" /DERP/ Site 3 P
3096	Naknek	Residence - Unit 127 W. Housing Rd	3153	Nome	Kougarok / DERP / Nome Area Site
3097	Nanwalek	Nanwalek School	3154	Nome	Nome Airport Site "U" / DERP/Site 7
3098	Nenana	ARRC Museum	3155	Nome	Sledge Island, Nome Site #22, DERP
3099	Nenana	AT&T Alascom Nenana Repeater	3156	Nome	Center Creek Rd. /DERP/Area Site 18
3100	Nenana	ARRC - Yard - Nenana	3157	Nome	Settling Pond, Nome Site #19, DERP
3101	Nenana	Pacific Telelcom Glacier State Telco	3158	Nome	Dexter Cr. Nome Area Site #21, DERP
3102	Nenana	ADOT&PF - Nenana Maintenance Station	3159	Nome	Northeast Runway Site
3103	Nenana	ARRC Dunbar Siding	3160	Nome	Icy View, Nome Area Site #20, DERP
3104	Nenana	Mile 321 Parks Highway	3161	Nome	Hotel Gulch Nome Area Site #17 DERP
3105	Nenana	ARRC - Ferry RR Section	3162	Nome	Nome East End
3106	Nenana	A-Frame Services	3163	Nome	NPS Bering Land Bridge Headquarters
3107	Nikiski	Gray Cliffs Subdivision Drum Site	3164	Nome	UAF Nome HOT
3108	Nikiski	Brewer Property	3165	Nome	Alaska Airlines - Nome Terminal
3109	Nikiski	Shell Western Middle Ground Shoal	3166	Nome	The Country Store (Bonanza Fuel)
3110	Nikiski	Oriental Crane Tanker	3167	Nome	Anvil City Station
3111	Nikiski	AMOCO East Forelands Facility	3168	Nome	OLSON AIR SERVICE
3112	Nikiski	Nikiski Elementary School	3169	Nome	Federal Bldg Post Office Complex
3113	Nikiski	Hallco Building	3170	Nome	AKANG Armory (Aviation Operation Fac.)
3114	Nikiski	Lamplight Chevron	3171	Nome	Nome Native Community Ctr dba Country Store
3115	Nikiski	Petro Marine Services - Arness Dock	3172	Nome	USCG Port Clarence Loran Station
3116	Nikiski	Tesoro Land & Marine Rental Co.	3173	Nome	Alaska Commercial Prop Nome
3117	Nikiski	Moose Run Drums	3174	Nome	Steadman Field
3118	Nikiski	Phillips Petroleum LNG Plant	3175	Nome	Nome Area Site #16, Hospital (DERP)
3119	Nikiski	Lake Village Subd. Lot 5 Block 3	3176	Nome	Nome Icy View Subdivision
3120	Nikiski	Rigtenders Heliport	3177	Nome	Nome New Power Plant
	Nikiski	Cook Inlet Processing Miller Est.		Nome	KICY Emergency Broadcast Radio Station
3122	Nikiski	Shell Onshore Facility - Landfarm	3179	Nome	City of Nome - Public Works Building
3123	Nikiski	Cook Inlet Processing - Nikiski 2	3180	Nome	AKARNG - Nome - Organizational Maint. Shop
3124	Nikiski	McBride Flight Operations	3181	Nome	FAA - Nome
3125	Nikiski	Steve's Chevron - Nikiski, Alaska Oil Sales	3182	Nome	ADOT&PF - Nome Maintenance Fueling Station
3126	Nikiski	Alascom - Nikishka Repeater	3183	Noorvik	AKARNG Noorvik FSA
3127	Nikiski	Rigtenders Heliport	3184	Noorvik	IHS Former Clinic - Noorvik
3128	Nikiski	Nikiski Fire Department #2	3185	Noorvik	ADOT&PF SREB - Noorvik
3129	Nikiski	Nikiski Fire Department #1	3186	North Pole	Badger Mobile Home Park
3130	Nikiski	Pacific Alaska Shellfish, Inc.	3187	North Pole	Tri-Tech Automotive
3131	Nikiski	Alaska Boiler & Heat Exchanger	3188	North Pole	FDIC Tootie Street
3132	Nikiski	TBE Machine Company	3189	North Pole	McPeak Property
3133	Nikiski	McGahan Utilities	3190	North Pole	Million Subdivision, Lot 4
3134	Nikiski	Nikiski Airstrip	3191	North Pole	AHFC Properties - Perimeter Road
3135	Nikiski	Cook Inlet Processing - Nikiski 1	3192	North Pole	Alyeska North Pole Meter Station

No.	Location	Site Name	No.	Location	Site Name
3193	North Pole	Cardin Property	3250	Northway	Northway Staging Field OU1, Area 52
3194	North Pole	Denny Properties	3251	Northway	Northway Staging Field OU1, Area 42
3195	North Pole	Christine Drive Fuel Spill	3252	Northway	FAA Northway Airstrip Dump
3196	North Pole	North Pole Otter Drive HOT	3253	Northway	FAA Northway (B) 52-A-6 Bldg. 604
3197	North Pole	GCI Holmes Road HOT	3254	Northway	Northway Staging Field OU3, Area 02
3198	North Pole	Badger Fuel	3255	Northway	Northway Staging Field OU3, Area 09
3199	North Pole	Residential Septic Crib TL-532	3256	Northway	Northway Staging Field OU3, Area 07
3200	North Pole	Hector's Welding	3257	Northway	Northway Staging Field OU3, Area 10
3201	North Pole	FNSB - NORTH POLE MIDDLE SCHOOL	3258	Northway	Northway Staging Field OU3, Area 11
3202	North Pole	FNSB - Chena Lakes Rec. Area - ACOE USTs	3259	Northway	Northway Staging Field OU3, Area 14
3203	North Pole	Telephone Utilities of Northland	3260	Northway	Northway Staging Field OU3, Area 16
3204	North Pole	FNSB - Chena Lakes Recreation Area	3261	Northway	Northway Staging Field OU3, Area 22
3205	North Pole	North Pole Police Department	3262	Northway	Northway Staging Field OU3, Area 27
3206	North Pole	Corks Pitstop	3263	Northway	Northway Staging Field OU3, Area 45
3207	North Pole	FNSB - North Star Volunteer Fire Dept Station #5	3264	Northway	Northway Staging Field OU3, Area 51
3208	North Pole	FNSB - North Star Volunteer Fire Dept. Station #1	3265	Northway	Big State Logistics Border Lot
3209	North Pole	Pacific Telecom North Pole	3266	Northway	Beaver Creek Micro Repeater
3210	North Pole	Bradley Sky Ranch	3267	Northway	ADOT&PF - Northway Maintenance Station
3211	North Pole	Petro Star North Pole Refinery	3268	Northway	FAA - NORTHWAY VORTAC BLDG. UST# 5281
3212	North Pole	Moose Creek Bus Barn	3269	Northway	Walter Northway School
3213	North Pole	FNSB - NORTH POLE HIGH SCHOOL	3270	Nuigsut	Lonely AFS Dewline - Sewage Disposal SS01
3214	North Pole	ARRC - North Pole Section	3271	Nuiqsut	ConocoPhillips Itkillik River Unit #1(ARCO)
3215	North Pole	Williams Express Store / Mapco - North Pole	3272	Nuiqsut	ConocoPhillips West Sak 18
3216	North Pole	FNSB - Chena Lakes Maintenance Station	3273	Ouzinkie	FAA Shuyak Island Station
3217	North Pole		3274	Palmer	AT&T Alascom Neklason Lake Relay
3217	North Pole	Arctic Surplus Residence - 3998 Hollenbeck Road	3274	Palmer	Residence - North Smith Road
3219			3276		
3219	North Pole	Residence - 1334 Sloan Street	3277	Palmer	Lot 26B, S & J Subdivision
3221	North Pole	ARRC Former North Pole Section House	1	Palmer	Maud Road Residence
3222	North Pole North Pole	Santa Claus House Spill	3278 3279	Palmer Palmer	Triple Crown Estates Residence UAF Palmer Ag Exp Sta - Lead Paint
3223	North Pole	North Pole Elementary School LUST ADNR Hollowell Road Salvage Yard	3280	Palmer	Palmer Arms Apartments
3223	North Pole		3280	Palmer	UAF Experimental Farm - Blue Room
3224		Residence - Super Cub Lane HHOT	3282	Palmer	Polar / Alaska Raceway
3226	North Pole North Pole	Residence - Mandeville Loop HHOT Tundra Tours Bus Barn	3282	Palmer	Eklutna Power Plant
3227			3284	Palmer	
3228	North Pole North Pole	Stage Stop Station FNSB - Wescott Pool	3285	Palmer	Alaska State Fairgrounds National Weather Ser. /AK. Tsunami
3229	North Pole	Former Arctic Acres	3286	Palmer	AS&G Palmer Gravel Pit
3230	Northway	Northway Staging Field /DERP OU1	3287	Palmer	Palmer Agricultural Expermnt'l Sta - UAF Blue Rm
3230			3288		•
3231	Northway Northway	Northway Staging Field OU1, Area 01 Northway Staging Field OU1, Area 03	3288	Palmer Palmer	Palmer Agricultural Expermnt'l Sta.Trunk Road  LDS Palmer Regional Warehouse
3232	Northway	Northway Staging Field OU1, Area 03 Northway Staging Field OU1, Area 06	3289	Palmer	
3233	Northway		3290	Palmer	Butte Quik Shop
	Northway	Northway Staging Field OU1, Area 12 Northway Staging Field OU1, Area 17		Palmer	Nugget Aviation
	Northway	Northway Staging Field OU1, Area 17 Northway Staging Field OU1, Area 18		Palmer	Woods Air Fuel Chevron #9-9677
3237			3293	Palmer	Alaska Power AdminEklutna Project
	Northway	Northway Staging Field OU1, Area 19	3294		
3238	Northway	Northway Staging Field OU1, Area 20	4	Palmer	Neklasson Lake Repeater
3239	Northway	Northway Staging Field OU1, Area 21	3296	Palmer	Hermon Brothers Construction Yard
3240	Northway	Northway Staging Field OU1, Area 29	3297	Palmer	MatSu Animal Control Facility
3241	Northway	Northway Staging Field OU1, Area 30	3298	Palmer	Sawmill Repeater
3242	Northway	Northway Staging Field OU1, Area 33	3299	Palmer	Palmer Airport / Mat-Su Bush Flying
3243	Northway	Northway Staging Field OU1, Area 39	3300	Palmer	Palmer Pioneer Home
3244	Northway	Northway Staging Field OU1, Area 41	3301	Palmer	MSB - Auto Shop
3245	Northway	Northway Staging Field OU1, Area 44	3302	Palmer	School District Maintenance Yard
3246	Northway	Northway Staging Field OU1, Area 46	3303	Palmer	Mat-Su Borough - Maintenance Yard
3247	Northway	Northway Staging Field OU1, Area 47	3304	Palmer	Matanuska Telephone Equipment yard
3248	Northway	Northway Staging Field OU1, Area 49	3305	Palmer	Butte Public Safety Building #21
3249	Northway	Northway Staging Field OU1, Area 50	3306	Palmer	Fishhook Public Safety Building #41

No.	Location	Site Name	No.	Location	Site Name
3307	Palmer	Chevron - #99677 Palmer	3364	Petersburg	Omni Building Spill
3308	Palmer	B-Js Services tank #4	3365	Pilot Station	ADOT&PF SREB - Pilot Station
3309	Palmer	B-Js Services tanks 1 & 2	3366	Platinum	Cape Newenham LRRS LF03
3310	Palmer	Awesome Auto Inc	3367	Platinum	Cape Newenham LRRS SS01
3311	Palmer	Palmer Agricultural Expermimental Sta. Tk 2235-1	3368	Platinum	Cape Newenham LRRS LF02
3312	Palmer	Palmer Agricultural Expermimental Sta. Tk 2235-3	3369	Platinum	Cape Newenham LRRS WP06
3313	Palmer	Barbara Penniston UST	3370	Platinum	Cape Newenham LRRS OT04
3314	Palmer	Tundra Tours - Palmer Bus Barn	3371	Platinum	Cape Newenham LRRS OT05
3315	Palmer	Sheep Mountain Lodge	3372	Platinum	Cape Newenham LRRS SS07
3316	Palmer	ADOC - Palmer Pretrial Facility	3373	Point Hope	Cape Lisburne LRRS Fuel Spill
3317	Palmer	MTA Headquarters	3374	Point Hope	Cape Lisburne LRRS UC Transformer
3318	Palmer	The Store	3375	Point Hope	Project Chariot
3319	Palmer	UAF Palmer Research Center-Dump	3376	Point Hope	Cape Lisburne LRRS Runway/Rd Oiling
3320	Palmer	Polar / Alaska Raceway	3377	Point Hope	Cape Lisburne LRRS Dump No. 2
3321	Palmer	UAF Palmer Ag Exp Sta - East Fern	3378	Point Hope	NSB Point Hope DMS Bldg. Holding Tank
3322	Palmer	UAF Palmer Ag Exp Sta - S. Gulkana	3379	Point Hope	Cape Lisburne LRRS White Alice Site
3323	Palmer	Beaver Street Apartments	3380	Point Hope	NSB Point Hope Gasoline Line
3324	Palmer	MTA Palmer Vehicle Shop	3381	Point Hope	NSB Point Hope Tikigaq School Diesel Tank
3325	Palmer	ADOT&PF Knik River Rest Stop	3382	Point Hope	AKARNG Point Hope FSA
3326	Palmer	MEA Palmer Headquarters	3383	Point Hope	NSB Point Hope Tuttu Street Trench
3327	Palmer	Mat-Su Borough Central Landfill	3384	Point Lay	Cape Sabine Dewline / DERP
3328	Palmer	City of Palmer Public Safety Building	3385	Point Lay	Eagle Creek Airstrip Pad
3329	Palmer	Woods Air Fuel	3386	Point Lay	USPS Point Lay Post Office
3330	Paxson	Alyeska PS 10 Booster Pump 1995128	3387	Point Lay	Point Lay Dewline LIZ-2 Drainage Pathway (SS07)
3331	Paxson	Alveska PS 10 Mainline Turbine Sump	3388	Point Lay	Point Lay Dewline LIZ-2 Barge Beach Area (SS10)
3332	Paxson	AT&T Alascom Annex Maintenance Fac.	3389	Point Lay	Point Lay Dewline LIZ-2 Garage (SS006)
3333	Paxson	Alyeska Milepost 592.88	3390	Point Lay	Pt. Lay Dewline LIZ-2 Crushed Drum Area (SS08)
3334	Paxson	R & J Enterprises	3391	Port Alsworth	NPS Lake Clark National Park
3335	Paxson	Mile 212.7 Richardson Highway	3392	Port Graham	Koyuktolik Bay Logging Site
3336	Paxson	ADOT&PF Trims Camp	3393	Port Heiden	ADOPS - Pumice Creek Outpost
3337	Paxson	AT&T Alascom McCallum Microwave Rpt	3394	Port Heiden	ADOPS - Pumice Creek Outpost
3338	Paxson	Alyeska Isabel Pass Construc. Camp	3395	Port Heiden	FAA - Port Heiden, Non-Directional Beacon
3339	Paxson	Alyeska Check Valve 92	3396	Port Heiden	Port Moller AFS Radio Relay Site
3340	Paxson	Alyeska PS 10 Fuel Island	3397	Port Heiden	Port Heiden AOC07 Landfill A (FUDS)
3341	Paxson	AT&T Alascom McCallum RRS	3398	Port Heiden	Port Heiden AOC08 Landfill B (FUDS)
3342	Paxson	Vehicle Rollover MP 173 Richardson Highway	3399	Port Heiden	Frosty Fuel's, IncPort Heiden
3343	Paxson	AT&T Alascom TAPS Repeater Yost	3400	Prudhoe Bay	BPX MPU M Pad
3344	Pedro Bay	Iniskin Peninsula Drum Site	3401	Prudhoe Bay	North Star Island
3345	Pelican	Bohemia Basin Lower Camp	3402	Prudhoe Bay	BPX BOC Refueling Area, West Op
3346	Pelican	Bohemia Basin Upper Camp	3403	Prudhoe Bay	Exxon Pt. Thompson Exploratn Unit1
3347	Pelican	Cobol Mine Power Plant	3404	Prudhoe Bay	BPX Niakuk Island 1A & 4
3348	Perryville	Perryville School Heating Fuel Spil	3405	Prudhoe Bay	ConocoPhillips West Sak 17
	Petersburg	AHFC Properties - Vista View Apts.		Prudhoe Bay	Seal Island
	Petersburg	AT&T Alascom Petersburg Relay	3407	Prudhoe Bay	ARCO C Pad HWSU Facility EOA
3351	Petersburg	AT&T Alascom Duncan Canal Repeater	3407	Prudhoe Bay	Kuparuk Ind. Cntr Facility Drum Pit
3352	Petersburg	USCG Cape Decision Light Station	3409	Prudhoe Bay	Alyeska Milepost 108.1
3353	Petersburg	Petersburg - Pump Station # 4	3410	Prudhoe Bay	ARCO C Pad HWSU Facility WOA
3354	Petersburg	Southeast Island Fuel - Petersburg	3410	Prudhoe Bay	ExxonMobil Pt. Storkersen #1
	Petersburg	Petersburg Airport Terminal Bldg	3411	Prudhoe Bay	BPX West Kuparuk State 03-11-11
3356	Petersburg	Icicle Seafoods, Incorporated - Petersburg Fish	3412	Prudhoe Bay	Highland State #1
3357	Petersburg	Temsco Helicopters Petersburg	3413		BPX Sag Delta No.1
			3414	Prudhoe Bay	
3358	Petersburg	Kupreanof Flying Services - Petersburg	-	Prudhoe Bay	BPX Sag Delta No.2/2A
3359	Petersburg	Petersburg Sewage Treatment Plant	3416	Prudhoe Bay	FAA - Deadhorse UST #7-9-1
3360	Petersburg	ADOT&PF - Petersburg	3417	Prudhoe Bay	Pump Station #2  PREV Vymoryk Bissar State #1 (former ABCO)
3361	Petersburg	USFS Tonka Mountain Log Transfer Fac.	3418	Prudhoe Bay	BPX Kuparuk River State #1 (former ARCO)
3362	Petersburg	USCG Five Finger Light Station	3419	Prudhoe Bay	Alyeska Franklin Bluffs Camp
3363	Petersburg	Three Lakes Road Parcel	3420	Prudhoe Bay	ConocoPhillips West Mikkelsen # 2

No.	Location	Site Name	No.	Location	Site Name
3421	Prudhoe Bay	Eileen West End 21-11-12	3478	Saint Paul	TPA 04 STP Dune Vehicle Boneyard
3422	Prudhoe Bay	Alyeska Happy Valley Camp East	3479	Saint Paul	TPA 06 STP Pumphouse Lake
3423	Prudhoe Bay	ConocoPhillips CPF-1 Oily Waste Injection Fac.	3480	Saint Paul	TPA 07 STP NMFS Fuel Barges
3424	Prudhoe Bay	ARCO Kuparuk 2U Drill Site Spill	3481	Saint Paul	TPA 09M STP Saltwater Wells
3425	Prudhoe Bay	Service City Pad	3482	Saint Paul	TPA 12 STP Lukanin Bay Debris Areas
3426	Prudhoe Bay	ARCO Pad 10 Temporary Containment	3483	Saint Paul	TPA 15A/B/C STP Scoria Pits
3427	Prudhoe Bay	ARCO Building U5A	3484	Saint Paul	TPA 10 STP Former Gas Tank Farm
3428	Prudhoe Bay	ARCO Kuparuk Lab Service	3485	Saint Paul	TPA 08 STP NMFS (NOAA) landfills
3429	Prudhoe Bay	Kuparuk Construction Service (KCS)	3486	Saint Paul	F/V Terminator
3430	Prudhoe Bay	BPX EOA Fire Training Area (former ARCO)	3487	Saint Paul	TPA 13A/B STP Lagoon Diesel Seep
3431	Prudhoe Bay	BPX East Dock	3488	Saint Paul	TPA 09E STP Muni. Garage
3432	Prudhoe Bay	Point McIntyre PM-1	3489	Saint Paul	TPA 14 STP Icehouse Lake
3433	Prudhoe Bay	BPX Drill Site Maintenance Warm Storage Facility	3490	Saint Paul	TPA 09F STP Cascade Building
3434	Prudhoe Bay	ConocoPhillips Kuparuk CPF1 Divert Tank A	3491	Saint Paul	TPA 09G STP Former Fouke Bunkhouse
3435	Prudhoe Bay	BPX Milne Point CFP Turbine Module	3492	Saint Paul	TPA 09H STP Former Alaska Dorm.
3436	Prudhoe Bay	ARCO Drill Site Lisburne-2	3493	Saint Paul	TPA 09I STP E-Shop/Radio Building FUDS
3437	Prudhoe Bay	ARCO Pad 3 (East End)	3494	Saint Paul	TPA 09J STP 5 Car Garage & Anderson Bldg
3438	Prudhoe Bay	ARCO Drill Site 2	3495	Saint Paul	TPA 09K STP AST Saddle Complex
3439	Prudhoe Bay	ARCO C Pad Stoddard Solvent Site	3496	Saint Paul	TPA 09L STP Old Sealing Plant
3440	Prudhoe Bay	Energy Coatings Pad Lease	3497	Saint Paul	TPA 09N STP Gas Station & Garage
3441	Prudhoe Bay	ARCO C Pad HWSU Facility EOA	3498	Saint Paul	TPA 09P STP Fuel Transfer Station
3442	Prudhoe Bay	BPX MPU CFP Unlined Relief Pit	3499	Saint Paul	TPA 09Q STP Tract A Lot 101
3443	Prudhoe Bay	ConocoPhillips West Sak 26	3500	Saint Paul	TPA 09R STP Tract A Lot 102
3444	Prudhoe Bay	BPX D Pad North Spill - WOA	3501	Saint Paul	TPA 09S STP Tract A Lot 103
3445	Prudhoe Bay	BPX Northwest Eileen #1/#2	3502	Saint Paul	TPA 02 STP Vehicle Boneyard Site
3446	Prudhoe Bay	BPX CIC Chemical Tank Storage, CTSA	3503	Saint Paul	TPA 05 STP Landfill Cells A, B, C
3447	Prudhoe Bay	BPX Kuparuk State 24-11-12	3504	Saint Paul	TPA 11 STP Demo. Diesel Tnk Farm
3448	Prudhoe Bay	BPX Term Well A	3505	Saint Paul	TPA 090 STP Gas/Diesel Drum Storage
3449	Prudhoe Bay	AT&T Alascom TAPS Repeater Costa Hill	3506	Saint Paul	TPA 09D STP Decomm Power Plant Annx
3450	Prudhoe Bay	AT&T Alascom TAPS Repeater Franklin Bluffs	3507	Saint Paul	TPA 09B STP Former Power Plant
3451	Quinhagak	Quinhagak Tank Farm - Corporate	3508	Saint Paul	TPA 09C STP Decom. Power Plant
3452	Rampart	BLM 60 Mile Campground	3509	Salcha	AHFC Properties - Salcha
3453	Rampart	ADOT&PF SREB - Rampart	3510	Salcha	Residence - 7139 Old Richardson Hwy Salcha
3454	Ruby	City of Ruby Teen Center Spill	3511	Salcha	Harding Lake Micro Repeater
3455	Sag River	ADOT&PF - Sag River M & O Station	3512	Salcha	Residence 6432 Richardson Highway HOT
3456	Saint George	TPA 13 STG Makushin Pit	3513	Salcha	Salchaket Homestead
3457	Saint George	TPA 22-5 STG Gas Station #1 UST	3514	Sand Point	Trident Seafoods - Sand Point
3458	Saint George	St. George Schoolyard/landfill	3515	Sand Point	Village Green Facilities-Sand Point
3459	Saint George	TPA 10 STG Kerosene Drums/ASTs	3516	Sand Point	FAA - Sand Point
3460	Saint George	TPA 12 STG Former Hangar Building	3517	Sand Point	Sand Point Airport
3461	Saint George	TPA 15 STG Boneyard "B"	3518	Sand Point	ADOT&PF - ARFF Building- Sand Point
3462	Saint George	TPA 16 STG Boneyard "C"	3519	Scammon Bay	Cape Romanzof SS010 Wells 2 & 3
3463	Saint George	TPA 17 STG Cross Hill Drum Dump	3520	Scammon Bay	Cape Romanzof LF012 5099th Landfill
3464	Saint George	TPA 21 STG Diesel Tank Disp. Site	3521	Scammon Bay	Cape Romanzof OT005 Road Oiling
3465	Saint George	TPA 20 STG Old Coal House	3522	Scammon Bay	Cape Romanzof LF002 Landfill #1
3466	Saint George	St. George Teacher Housing AST - Birdhouse #1	3523	Scammon Bay	Cape Romanzof OT006 White Alice Site
3467	Saint Marys	Andreafsky Pumphouse	3524	Scammon Bay	Cape Romanzof SS001 WAC Area No. 2
3468	Saint Marys	Alaska Commercial Prop Dixon Hse	3525	Seldovia	Susan B. English School, Aux. Bldg.
3469	Saint Marys	ADOT&PF - St Mary M & O Station	3526	Seldovia	Susan B. English School, Main Bldg.
3470	Saint Michael	Alaska Commercial Prop St. Mich.	3527	Seldovia	Homer Electric Association - Seldovia
3471	Saint Paul	M/V All Alaskan	3528	Seldovia	Seldovia Cannery
3472	Saint Paul	ADOT&PF Saint Paul Airport	3529	Seldovia	HEA Seldovia Transformer
3473	Saint Paul	F/V Belair	3530	Seldovia	HEA Seldovia Power Plant
3474	Saint Paul	TPA 09A STP Old Movie Theater	3531	Seldovia	Seldovia Cannery
3475	Saint Paul	St. Paul Island Blubber Dump Stockpile	3532	Seward	Clear Creek Salvage-Seward
3476	Saint Paul	St. Paul Former DoD Camp Site		Seward	Seward Landfill
3477	Saint Paul	TPA 03 STP Little Polovina Boneyard	3534	Seward	Seward Ship Chandlery-1

No.	Location	Site Name	No.	Location	Site Name
3535	Seward	ARRC Seward Boat Harbor	3592	Sitka	Green Lake Hydro Plant
3536	Seward	USFS Seward, 4th & A Residence	3593	Sitka	Hames Lloyd Center
3537	Seward	Harbor Air Service	3594	Sitka	NPS Sitka National Historical Park
3538	Seward	Seward Teen Center	3595	Sitka	Sitka Crescent Harbor
3539	Seward	Wards Cove Packing - Seward	3596	Sitka	Sitka Fire Department
3540	Seward	New Providence Health Center	3597	Sitka	McGraw Construction
3541	Seward	Glacier View Senior Housing	3598	Sitka	Alaska Pulp Corp. Sitka Mill Site
3542	Seward	Montague Island Logging Camp	3599	Sitka	State Farm Insurance Office
3543	Seward	Seward Ship Chandlery-2	3600	Sitka	Mountain Aviation
3544	Seward	First National Bank - Seward	3601	Sitka	AT&T Alascom Mud Bay Facility
3545	Seward	NPS Kenai Fiords - North Arm Public Use Cabin	3602	Sitka	AT&T Alascom Manley Mountain RR
3546	Seward	NPS Kenai Fjords - Aialik Bay Public Use Cabin	3603	Sitka	Residence - Observatory St. HHOT
3547	Seward	Seward Tesoro - 93	3604	Sitka	Sitka Former Public Works
3548	Seward	Seward Chevron	3605	Sitka	APC - Saint John Baptist Bay LTF
3549	Seward	Seward City of-Sewer Lift Station #4	3606	Sitka	Sitka Trust Land Office Lot 4A
3550	Seward	Seward, City of - City Shop	3607	Sitka	Sheldon Jackson College Stockpiles
3551	Seward	Alaska Vocational Technical Center - Seward	3608	Sitka	Random House Building
3552	Seward	Kenai Lake Work Center	3609	Sitka	Cascade Convenience (Cascade Liquor & Gas)
3553	Seward	Seward, City of-Sewer Lift Station #6	3610	Skagway	Princess Tours Skagway
3554			3611		White Pass 9-Mile Dump Site
3555	Seward Seward	Seward Tesoro - 97  ADOT&PF - Seward Maintenance Facility	3612	Skagway Skagway	Skagway Public Works Shop
3556			3613		
3557	Seward	Gateway Texaco- Seward	3614	Skagway	Skagway ADOT&PF Maintenance Station Skagway AT&T
	Seward	Shoreside Petroleum-Seward Small Boat Harbor		Skagway	Skagway Westours Bus Facility
3558	Seward	Seward, City of-Old General Hospital	3615	Skagway	
3559	Seward	Kenai Peninsula Borough-Seward Middle/HS	3616	Skagway	Skagway Public Works Maintenance Shop
3560	Seward	Seward Fire Station	3617	Skagway	PAPI Pipeline
3561	Seward	Seward, City of-Sewer Lift Station #5	3618	Skagway	Skagway Tank Farm
3562	Seward	Seward, City of - Sewer Lift Station #3	3619	Skagway	White Pass 14-Mile Dump
3563	Seward	Seward, City of-Sewer Lift Station #2	3620	Skwentna	ADOT&PF Skwentna Equipment Shop
3564	Seward	Seward, City of-Sewer Lift Station #1	3621	Slana	FAA Slana Station
3565	Seward	USFS Falls Creek Mine	3622	Soldotna	Peninsula Greenhouse
3566	Seward	Shoreside Petroleum	3623	Soldotna	Union Lake Power Plant
3567	Seward	Spring Creek House No. 2	3624	Soldotna	Jones Stub Road Drums
3568	Seward	Spring Creek Generator Building	3625	Soldotna	Kenai Central High School
3569	Seward	Spring Creek Heating Oil UST'S	3626	Soldotna	Soldotna Texaco (Tesoro #207)
3570	Seward	Alaska Vocational Technical Center	3627	Soldotna	Endicott Street Salvage
3571	Seward	ADOT&PF Spring Creek Corrections Facility	3628	Soldotna	ADOT&PF Soldotna Paint Spill
3572	Shaktoolik	ADOT&PF SREB - Shaktoolik	3629	Soldotna	City of Soldotna Maintenance Yard
3573	Shungnak	ADOT&PF Airport Maintenance Shop	3630	Soldotna	Aspen Street-Soldotna
3574	Sitka	Sitka Landfill	3631	Soldotna	Ingram Salvage Site
3575	Sitka	Granite Creek Bioremediation Fac.	3632	Soldotna	Kenneth Knoblock Residence
3576 3577	Sitka	APC - Freshwater Bay	3633	Soldotna	Kenai Auto Inc.
	Sitka	Charcoal Island		Soldotna	Beaver Creek Sterling Field P43-9
3578	Sitka	Porky's Equipment	3635	Soldotna	ADOT&PF Soldotna Waste Oil Spill
3579	Sitka	APC - Fish Bay LTF	3636	Soldotna	Central Peninsula General Hospital
3580	Sitka	Sitka Downtown Fire Station	3637	Soldotna	Lot 3 Wagner Subdivision
3581	Sitka	Sitka Lincoln Street Lift Station	3638	Soldotna	Soldotna Junction Subdivision
3582	Sitka	Avis Rent A Car -Sitka	3639	Soldotna	Williams Express # 5035 Septic
3583	Sitka	Sitka Earth Station	3640	Soldotna	Echo Lake Cell Tower
3584	Sitka	Mud Bay Communication Site	3641	Soldotna	Great Bear Ford
3585	Sitka	Hames Market Center - Sitka	3642	Soldotna	Cotton Wood Health Center
3586	Sitka	Larrys Crescent Service	3643	Soldotna	USFWS - Maintenance Shop
3587	Sitka	Bickar Property - Sitka	3644	Soldotna	USFWS - Headquarters
3588	Sitka	Bordens Roadside Store - Sitka	3645	Soldotna	Soldotna Sales and Service
3589	Sitka	SEARHC - Mt. Edgecombe Hospital, Tank ME-3	3646	Soldotna	Kenai Peninsula Borough Maint. Shop-Gasoline
2500	Sitka	Granite Creek General Store	3647	Soldotna	Kenai Peninsula Borough Maint. Shop-Diesel
3590					

	1	24: 37			Ordered Alphabetically by Location
No.	Location	Site Name	No.	Location	Site Name
3649	Soldotna	PTI Kalifornsky Beach	3706	Sterling	Moose River Mercantile
3650	Soldotna	Soldotna Lions Club	3707	Sterling	Enstar Natural Gas Company-Adkins Road
3651	Soldotna	Air Tek, Inc.	3708	Sterling	Sterling Chevron
3652	Soldotna	Kenai Supply, Incorporated	3709	Sterling	Naptown Trading Post
3653	Soldotna	Peninsula Plumbing & Heating	3710	Sterling	Swanson River Field PCB Remediation
3654	Soldotna	AAA Subaru	3711	Sterling	USFWS Pentachlorophenol Site
3655	Soldotna	Red Diamond Center	3712	Sterling	Cook's Corner Tesoro - Sterling
3656	Soldotna	Ridgeway Chevron Station	3713	Stevens Village	ADOT&PF 7 Mile Camp
3657	Soldotna	MARC Flight Center, Soldotna Airport-92	3714	Stevens Village	Stevens Village Old School
3658	Soldotna	Enstar Natural Gas - Soldotna	3715	Stevens Village	AT&T Alascom TAPS Repeater Bench
3659	Soldotna	Soldotna "Y" Chevron	3716	Sutton	Glacier View School
3660	Soldotna	USFWS - Overland Garage Facility	3717	Sutton	George Raucher Residence
3661	Soldotna	Soldotna, City of-Maintenance Yard	3718	Sutton	Palmer Correctional Fac. C-Wing/Generator USTs
3662	Soldotna	Laidlaw Transit-Gibson	3719	Sutton	North Jones Mine Reclamation Spills
3663	Soldotna	Tags Service Station	3720	Sutton	BLM Marten Road Misc. Dump
3664	Soldotna	Short Stop Groceries & Gas	3721	Sutton	Palmer Correctional Facility Waste Oil
3665	Soldotna	Ridgeway Chevron-Irons Subdivision	3722	Sutton	Palmer Correctional Facility Medium Security
3666	Soldotna	ADOT&PF - Soldotna Maintenance Station	3723	Sutton	Long Rifle Lodge
3667	Soldotna	Unocal K-B Gas Field	3724	Sutton	Palmer Correctional Fac 2 USTs
3668	Soldotna	Jeanie Subd. #2-Benward Runway	3725	Sutton	Pinnacle Mountain UST
3669	Soldotna	Bishop Brothers Aviation	3726	Sutton	Sheep Mountain Repeater
3670	Soldotna	Main Equipment Inc.	3727	Sutton	Sutton Public Safety Bldg # 11
3671	Soldotna	Peninsula Ford	3728	Sutton	Palmer Correctional Facility Maintance Building
3672	Soldotna	ADNR - Division of Forestry - Sterling	3729	Sutton	Palmer Correctional Facility Med Sec
3673	Soldotna	United Lumber, Inc.	3730	Sutton	Palmer Correctional Fac. C-Wing/Generator UST's
3674	Soldotna	Vaughns Mini-Mart	3731	Sutton	Palmer Correctional Fac. Fuel Line
3675	Soldotna	Twin Cities Used Cars	3732	Sutton	Palmer Correctional Facility Shop Building USTs
3676	Soldotna	Kenai Peninsula Borough School Dist Warehouse	3733	Sutton	Palmer Correctional Fac. Butler Bld
3677	Soldotna	Soldotna Tesoro	3734	Sutton	Palmer Correctional Fac. Greenhouse
3678	Soldotna	Craig Taylor Equipment	3735	Sutton	Palmer Correctional Facility Maintenance Building
3679	Soldotna	AT&T Alascom Soldotna Microwave	3736	Sutton	Palmer Correctional Facility Housing Tk #12
3680	Soldotna	Alaska Oil Sales, Inc. on K-Beach	3737	Sutton	Palmer Correctional Facility Shop Building USTs
3681	Soldotna	Best Transit Mix, Inc.	3738	Takotna	Tatalina LRRS
3682	Soldotna	Davis Block - Soldotna Plant	3739	Talkeetna	Sunshine Landfill
3683	Soldotna	Clearwater Air, Inc.	3740	Talkeetna	Talkeetna Landfill
3684	Soldotna	Poppy Lane Gravel Pit	3741	Talkeetna	FAA Talkeetna Flight Service Center
3685	Soldotna	ADOT&PF Soldotna Salt Pile	3742	Talkeetna	AT&T Alascom Bartlett Earth Station
3686	Soldotna	ADOT&PF Soldotna Maintenance Stn.	3743	Talkeetna	K & K Service Repair
3687	Soldotna	Caston Residence Batteries	3744	Talkeetna	Sunshine Community Health Center
3688	Soldotna	ADOT&PF Soldotna Tar Pit	3745	Talkeetna	AT&T Alascom Talkeetna Earth Station
3689	Soldotna	K-Beach Chevron	3746	Talkeetna	MSB - Talkeetna Public Safety Bldg. #111
3690	Soldotna	ADOT&PF - Soldotna Maintenance Facility	3747	Talkeetna	Hudson Air Service
3691	Soldotna	Thompson's Soldotna Gas Station	3748	Talkeetna	Talkeetna Air Taxi
3692	Soldotna	Tesoro Northstore #203	3749	Talkeetna	ARRC Chase Derailment
3693	Soldotna	Spenard Building Supply-Soldotna	3750	Talkeetna	MTA Talkeetna Central Office
3694	Sterling	Sadler's Furniture - Sterling	3751	Talkeetna	ARRC Gold Creek Derailment
3695	Sterling	Skilak Guard Station	3752	Talkeetna	Three Rivers Tesoro
3696	Sterling	Tallarico Road Drums	3753	Talkeetna	NPS Talkeetna Dormitory
3697	Sterling	Rodelee Lane Drum Site	3754	Talkeetna	ARRC-Talkeetna Sect. House (HO Rail Tank Car)
3698	Sterling	Kitson/Lay Barrels	3755	Talkeetna	ARRC - Talkeetna North of Fairview Inn
3699	Sterling	Bear Drive Drums - C&T Subdivision	3756	Talkeetna	CS Matanuska Tel. Assn - Talkeetna Central
3700	Sterling	Caribou Island - Skilak Lake	3757	Talkeetna	Sunshine One Stop
3701	Sterling	Joe Kashi Residence	3758	Tanacross	ADNR Tanacross Airport Stockpile
3702	Sterling	McNutt Oil Spill, Old Sterling Post Office	3759	Tanana	FAA - Tanana VORTAC
3703	Sterling	Merkes Gravel Pit	3760	Tanana	Tanana Gas Company
3704	Sterling	Halliburton Logging FacSterling	3761	Tatitlek	Two Moon Bay Logging Camp
3705	Sterling	Swanson River Field Pad 41-4	3762	Tatitlek	Fish Bay Logging Landing
	- ()				· / * CB1   L1   **   K1

		Q4. 37		1	Ordered Alphabeticany by Location
No.	Location	Site Name	No.	Location	Site Name
3763	Tatitlek	Fairmont Bay Mariculture	3820	Tyonek	Chugach Ele. Pwr. Plant Floor Drain
3764	Teller	Teller Supply & Storage Site	3821	Tyonek	UNOCAL Lewis River Storage Pad Spil
3765	Teller	ADOT&PF - Teller Maintenance Station	3822	Tyonek	Beluga River Unit Tank Farm
3766	Tenakee Spr.	Corner Bay Logging Camp	3823	Tyonek	Beluga River 221-23 Contactor
3767	Tenakee Spr.	Tenakee Indian River Spill	3824	Tyonek	Beluga River 212-25
3768	Tenakee Spr.	Cube Cove Logging Camp	3825	Tyonek	Beluga River 224-23/232-26
3769	Tenakee Spr.	AT&T Alascom South Passage Repeater	3826	Tyonek	Beluga River 244-4
3770	Tenakee Spr.	USFS Corner Bay SBL Facility	3827	Tyonek	Beluga River Enstar Metering Facility
3771	Tenakee Spr.	APC - Rodman Bay LTF	3828	Tyonek	Beluga River 241-34
3772	Tenakee Spr.	APC - Crab Bay LTF	3829	Tyonek	Trading Bay Battery #1 Heaters-Bioc
3773	Tenakee Spr.	APC - Corner Bay LTF	3830	Tyonek	Trading Bay Transfer Site
3774	Tenakee Spr.	APC - False Island LTF and Camp	3831	Tyonek	UNOCAL Bruce Oil Pipeline Spill
3775	Tetlin	Tetlin School Pond	3832	Tyonek	Trading Bay Fire Training Area-Fuel
3776	Thorne Bay	Goose Creek Landfill	3833	Tyonek	Trading Bay LEX Spill
3777	Thorne Bay	South Coast Shops	3834	Tyonek	Trading Bay Solar Generator Bld.
3778	Thorne Bay	Winter Harbor Logging Camp	3835	Tyonek	Beluga River North Main Road Diesel
3779	Thorne Bay	Manty Mountain	3836	Tyonek	Tyonek Timber Camp Trailer T-7 & C3
3780	Thorne Bay	AT&T Alascom Ratz Mountain Relay	3837	Tyonek	Beluga River Fuel Line Removal
3781	Thorne Bay	USFS Thorne Bay HOTs	3838	Tyonek	Beluga River 233-27
3782	Thorne Bay	Smith Cove Logging Camp	3839	Tyonek	Beluga River 214-35
3783	Thorne Bay	USFS Tuxecan Island LTF	3840	Tyonek	Bruin Bay Drum Site
3784	Thorne Bay	KPC Polk Inlet Log Transfer Facility	3841	Tyonek	Trading Bay LEX Inhibitor
3785	Thorne Bay	KPC Thorne Bay Logging Camp	3842	Tyonek	Trading Bay TB1, Shipping Pump Room
3786	Thorne Bay	KPC Ratz Harbor Shop Area	3843	Tyonek	Trading Bay Battery Disposal Area
3787	Thorne Bay	USFS Thorne Bay Warehouse Area	3844	Tyonek	Trading Bay - 2" Pipeline
3788	Togiak	AKARNG Togiak FSA	3845	Tyonek	Trading Bay Gas Condensate Spill
3789	Tok	Alaska Power & Telephone	3846	Tyonek	Trading Bay Battery #2 Gener. Bldg.
3790	Tok	Residence - 1st St. Oil Spill - Tok	3847	Tyonek	West Cook Inlet Construction Yard
3791	Tok	Tundra RV Lodge	3848	Tyonek	Marco Kaloa Property
3792	Tok	Tok Micro Repeater	3849	Tyonek	Pelican Hill Oil & Gas - Iliamna #1
3793	Tok	Parker House Property	3850	Tyonek	Shirleyville Diesel Release
3794	Tok	Forty-Mile Air, LTD.	3851	Tyonek	Bruce Platform Production Line Spill
3795	Tok	USCG Tok Loran Station	3852	Tyonek	Trading Bay UST
3796	Tok	Veteran Air Service	3853	Tyonek	Three Mile Creek Services, Inc.
3797	Tok	Willards Auto Electric and Gas	3854	Tyonek	Beluga River CEA Meter Site Release
3798	Tok	Tok Transportation	3855	Tyonek	Beluga River 212-24
3799	Tok	Knob Ridge Microwave Repeater Site	3856	Tyonek	Marathon Granite Point Facility
3800	Tok	Cathedral Microwave Repeater Site	3857	Tyonek	VECO Three Mile Creek Camp
3801	Tok	US Border Station	3858	Unalakleet	FAA Unalakleet - Quarters Facility
3802	Tok	USCG Tok Loran Station	3859	Unalakleet	Alaska Commercial Co. Store-House A
3803	Tok	Tundra Lodge and RV Park	3860	Unalakleet	AKARNG Unalakleet FSA
3804	Tok	ADOT&PF Tok HOT 234-3G	3861	Unalakleet	Bering Strait School Dist. Office
	Tok	Interior Regional Housing Tok HHOT		Unalakleet	FAA Unalakleet - Maintenance Building #205
3806	Tok	ADOT&PF MP 1314 Alaska Hwy HOT	3863	Unalakleet	FAA - Unalakleet VORTAC Facility
3807	Tok	ADOT&PF - O'Brien Creek, UL T-235-2A	3864	Unalaska	Site 22 Building 1042
3808	Tok	Northern Energy Tesoro	3865	Unalaska	Margaret Bay Post Office
3809	Tok	ADOT&PF - Tok M & O Station	3866	Unalaska	PCR Building
3810	Toksook Bay	Toksook Bay School	3867	Unalaska	Unalaska City Water Plant
3811	Trapper Creek	Wilder Const. Asphalt Plant Pit	3868	Unalaska	Dutch Hbr-Unalaska Vly UST 1765
3812	Trapper Creek	Cache Creek Chevron	3869	Unalaska	Dutch Hbr-Unalaska Vly UST 2875
3813	Trapper Creek	AT&T Alascom Byers Creek Repeater	3870	Unalaska	Dutch Hbr-Unalaska Vly UST 3660
3814	Trapper Creek	AT&T Alascom Scotty Lake	3871	Unalaska	Alyeska Seafoods Processing Plant
3815	Trapper Creek	Chevron - Cache Creek	3872	Unalaska	Alyeska Seafoods, Inc.
3816	Twin Hills	Twin Hills Boat Landing Oil Spill	3873	Valdez	Westmark Inn, Valdez 1
3817	Twin Hills	Twin Hills Boat Landing Oil Spill	3874	Valdez	Westmark Inn, Valdez 2
3818	Two Rivers	Tacks General Store	3875	Valdez	USPS Valdez Post Office
3819	Tyonek	Tyonek Drum Site II	3876	Valdez	Former American Legion Building

		Ct. N		1	Ordered Alphabeticany by Location
No.	Location	Site Name	No.	Location	Site Name
3877	Valdez	Residence - Chena Street	3934	Wainwright	Wainwright DEW Line/LIZ-3/Airstrip
3878	Valdez	Alyeska VMT SU-1 Sump 1	3935	Wainwright	Icy Cape Dewline DERP FUDS
3879	Valdez	Old Valdez Townsite Landfill	3936	Wainwright	Wainwright DEW Line/LIZ-3/Drum Storage
3880	Valdez	Alyeska VMT Tug Dock UST closure	3937	Wales	Tin City White Alice Site
3881	Valdez	Alyeska VMT Powerhouse Caustic Soda	3938	Wales	Naval Field Station - Wales
3882	Valdez	Eagle Crest Condominiums	3939	Wales	Wales Aircraft Warning Station/DERP
3883	Valdez	Alyeska VMT Admin. Annex Diesel Rel	3940	Wales	Cape Prince of Wales Storage Area
3884	Valdez	Alyeska VMT W. Tank Farm Hydr. Oil	3941	Wales	Cape Prince of Wales Burn Area
3885	Valdez	Harborview Medical Facility	3942	Wales	Cape Prince of Wales Drum Disposal
3886	Valdez	City of Valdez Lift Station #1	3943	Ward Cove	Northern Bus Company Incorporated
3887	Valdez	City of Valdez Lift Station #4	3944	Ward Cove	KPC Ward Cove Pulp Mill
3888	Valdez	City of Valdez Wellhouse #2 HO UST	3945	Ward Cove	KPC Shrimp Bay Logging Camp
3889	Valdez	City of Valdez Animal Shelter UST	3946	Wasilla	Mt. Susitna Motorola Antenna Site
3890	Valdez	City of Valdez Black Gold Rec. Hall	3947	Wasilla	Alaska Dyeworks
3891	Valdez	Three Bears	3948	Wasilla	Cheatwood's Residence
3892	Valdez	Haltness Equipment Company	3949	Wasilla	Independence Mine Historical Site
3893	Valdez	Capt'n Joe's Tesoro-Valdez	3950	Wasilla	AHFC Properties - Farm Loop/ Hay
3894	Valdez	AKANG - Alaska Army National Guard Armory	3951	Wasilla	Residence - Cottonwood Shores Subd.
3895	Valdez	ADOT&PF - Valdez Airport M & O Station	3952	Wasilla	Lot 5, Runion Subdivision
3896	Valdez	Westmark Inn	3953	Wasilla	Lot 2, Iditaway Park Subdivision
3897	Valdez	Harris Sand and Gravel-Valdez	3954	Wasilla	Wasilla Steel Property Lots 4-6 Bl3
3898	Valdez	Valdez Tesoro / Ben Olds	3955	Wasilla	Wasilla Steel Property - P-W Hwy.
3899	Valdez	Valdez, City of-Well House #1	3956	Wasilla	Wasilla Steel Property Paint Shop
3900	Valdez	ERA Aviation - Valdez Helicopter	3957	Wasilla	Wasilla Machine Shop
3901	Valdez	Big Wheel Tire Benco	3958	Wasilla	Wasilla City (Doro. G. Page) Museum
3902	Valdez	Alyeska VMT BWT Recycle Pipe Leak	3959	Wasilla	Magnum Resources International, Inc
3903	Valdez	ADOT&PF Valdez Steam Plant	3960	Wasilla	Nye Ford Wasilla
3904	Valdez	Valdez, City of Small Boat Harbor	3961	Wasilla	Automotive Shop
3905	Valdez	CVEA Valdez Containment Dike	3962	Wasilla	AHFC Properties - Woodruff Loop Res
3906	Valdez	Alyeska VMT Area 19	3963	Wasilla	Jim Turner Residence Heating Oil
3907	Valdez	Alyeska VMT Tank 51-52	3964	Wasilla	Glad Tidings Full Gospel Church
3908	Valdez	Alyeska VMT Z Bldg.	3965	Wasilla	Old Wasilla Airport - Lot 2, Bl 100
3909	Valdez	Alyeska VMT Fire Foam Bldg. Spill	3966	Wasilla	Wasilla Speedy Auto & Window Glass
3910	Valdez	Alyeska VMT Power Vapor Recovery	3967	Wasilla	Susan Dobbs Biddulph Residence
3911	Valdez	City of Valdez Lift Station #2	3968	Wasilla	Sharon Green Residence
3912	Valdez	City of Valdez Lift Station #3	3969	Wasilla	Atkinson Drum Site - Wasilla
3913	Valdez	City of Valdez Wellhouse #1 UST	3970	Wasilla	AKARNG Wasilla Alcantra Armory
3914	Valdez	City of Valdez Port Scale House UST	3971	Wasilla	AKARNG Alcantra Armory
3915	Valdez	Alyeska VMT BWT West Manifold	3972	Wasilla	Tract E, Cottonwood Creek Mall
3916	Valdez	City of Valdez Fire Station #4	3973	Wasilla	Life Quest Housing UST removal
3917	Valdez	City of Valdez Warehouse USTs	3974	Wasilla	ADOT&PF Mile 38.6 Parks Highway
3918	Valdez	City of Valdez Teen Center UST	3975	Wasilla	Valley Motors Wasilla 2
3919	Valdez	Alyeska VMT Berth 3 BWH Spill	3976	Wasilla	House of Tires
3920	Valdez	City of Valdez New City Hall UST 16	3977	Wasilla	Wasilla Campbell & Sons
3921	Valdez	City of Valdez Council Chambers #11	3978	Wasilla	ALPAC / Pepsi-Cola Bottling Company
3922	Valdez	AT&T Alascom TAPS Repeater Keystone	3979	Wasilla	ARRC - Wasilla
3923	Valdez	AT&T Alascom TAPS Repeater Ptarmigan	3980	Wasilla	Spartan Services
3924	Valdez	AT&T Alascom TAPS Repeater Tiekel	3981	Wasilla	Tax Parcel B-4
3925	Valdez	AT&T Alascom TAPS Repeater Tsina	3982	Wasilla	Alcantra Armory
3926	Valdez	Lynden Transport, Inc Valdez	3983	Wasilla	Valley Motors - Hay Street
3927	Valdez	Valdez Warehouse #2	3984	Wasilla	Texaco - Campbell & Sons
3928	Valdez	Valdez City Shop USTS	3985	Wasilla	Wasilla Public Safety Building # 61
3929	Valdez	Valdez Transfer, Inc.	3986	Wasilla	Cottonwood Public Safety Bldg # 65
3930	Valdez	Valdez City Shop Used Oil	3987	Wasilla	Old Wasilla Airport - Lot 5
3931	Valdez	ADOT&PF - Ernestine Maintenance Station	3988	Wasilla	Knik Air Service
3932	Valdez	ADOT&PF - Valdez Maintenance Station	3989	Wasilla	A & B Tool Equipment Rental
3933	Wainwright	Wainwright DEW Line/LIZ-3/VehicleStorage	3990	Wasilla	Stop & Shop
					1

No.	Location	Site Name	No.	Location	Site Name
	Wasilla	Meadow Lakes Fire Station # 71	4025	Willow	Lot 100 Block 5 Willow Airport
	Wasilla	Lakes Public Safety Building 52	4025	Willow	Eyak Air at Willow Airport
3993	Wasilla	Wasilla Steel Property	4027	Willow	Public Safety Bldg. 121
3994	Wasilla	Campbell & Sons Fuel Service - AST	4028	Willow	North Star Aviation, Inc.
	Wasilla	Tesoro - Northstore #065 (Knik 7-11)	4029	Willow	MTA Willow Central Office
3996	Wasilla	Lakes Public Safety Building 51	4030	Willow	MTA Willow Central Office
3997	Wasilla	Williams Express Store #5005	4031	Willow	ARRC - Willow Station
3998	Wasilla	Hatcher Pass Gateway Center	4031	Wrangell	Wrangell Airport AST Spill
3999	Wasilla	Collins Construction	4032	Wrangell	AT&T Alascom Wrangell Relay
4000	Wasilla	Tesoro - Northstore #12	4034	Wrangell	AT&T Alascom Kashevarof Relay
4000	Wasilla	Valley Country Store II	4034	Wrangell	APC - Saint John Harbor LTF
4001	Wasilla	Tesoro Northstore #052	4035	Wrangell	Kechikan Air Service, Wrangell
4002	Wasilla	Williams Express Store #5005	4030	Wrangell	Wrangell Public Safety Building
4003	Wasilla	Wasilla Safeway	4037		2 2
4004	Wasilla	Nve Frontier Ford	4038	Wrangell	Wrangell Airport Terminal Blg
4003		7	4039	Wrangell	Temsco Helicopters Wrangell Airport
	Wasilla	North Shore Business Park		Wrangell	Wrangell Post Office
4007	Wasilla	Nye Frontier Ford	4041	Wrangell	Wrangell Air Service
4008	Wasilla	Fall Equipment Shop	4042	Wrangell	Wrangell Fisheries, Inc.
4009	Wasilla	Anchorage Cold Storage	4043	Wrangell	Etolin Island AP&T Repeater Site
4010	Wasilla	National Bank of Alaska - Wasilla	4044	Wrangell	KPC Labouchere Bay Log. Camp
4011	Wasilla	Old Wasilla Airport - Lot 3	4045	Wrangell	Wrangell Airport AST Spill
	Wasilla	Nye Ford Wasilla UST	4046	Wrangell	APC - Woodpecker Cove LTF
4013	Wasilla	Chevron - Wasilla	4047	Wrangell	APC - Roosevelt Harbor LTF
4014	Wasilla	Holiday Station # 605 - (Williams Express #5005)	4048	Wrangell	Roosevelt Harbor Durette Spill
4015	Wasilla	Valley Country Store I	4049	Wrangell	Wrangell Airport Terminal Blg
	Wasilla	Kwik Kard - Mile 47.9 Parks Highway	4050	Yakutat	FAA Yakutat Airport Quonset Hut
	Wasilla	Williams Express Store #5005-1999 Release	4051	Yakutat	Sudden Stream Drill Site
4018	Whittier	UHRO Barge Spill	4052	Yakutat	Dry Bay Processing Plant
4019	Whittier	Whittier Door 2 Heating Oil Tank	4053	Yakutat	Alaska Airlines - Cargo Buliding,
4020	Whittier	ADOT&PF Whittier RR Tunnel Pr.52374	4054	Yakutat	Saint Elias Auto Center - Yakutat
4021	Whittier	USFS Begich Boggs Visitor Center	4055	Yakutat	Icy Bay West Log Camps
4022	Whittier	Defense Fuels Support Center, Whittier	4056	Yakutat	ERA Aviation Yakutat
4023	Whittier	Main Bay Hatchery	4057	Yakutat	FAA - Yakutat Airport
4024	Willow	Mat-Su Borough Nancy Lake	• • • •		

**Appendix 1:** Community Spill Response - No costs incurred for communities in Fiscal years 2007 & Fiscal Year 08.

**Appendix 2:** Project Summaries - This appendix summarizes information for contaminated sites or pollution incidents for which the department made direct expenditures of \$10,000.00 or more during Fiscal year 2007 & 2008 from the Oil and Hazardous Substance Release Prevention and Response Fund. Indirect expenditures, expenditures paid from other sources and expenditures for budgeted legal services provided by the Department of Law are not included. Direct department response activities involve cleanup, control, containment, investigation and oversight.

## **Project Summary Index**

314 Wendell Ave (MC Commercial Cleaner)	117
6-Mile Groundwater Monitoring	118
ADNR Asphalt Drum Site	119
ADNR Ptarmigan Creek Trailhead	120
ADOT&PF 7 Mile Maintenance Station	121
ADOT&PF Aniak Airport	
ADOT&PF Bernice Lake Maintenance Facility	123
ADOT&PF DPS Ketchikan	124
ADOT&PF Dillingham Maintenance Station	
ADOT&PF Griffin Building	
ADOT&PF Haines Maintenance Station	127
ADOT&PF Homer Maintenance Station	128
ADOT&PF Kodiak Airport SREB	
ADOT&PF Kotzebue Airport Maintenance Station	130
ADOT&PF McGrath Airport Retardant Ramp	
ADOT&PF Nome Maintenance Station	132
ADOT&PF Northway Lakeview Maintenance Station	
ADOT&PF Peger Road Maintenance Station	
ADOT&PF Regional Complex – Juneau	
ADOT&PF Silvertip Maintenance Station	
ADOT&PF Sitka Airport Maintenance Station	
ADOT&PF Tanana Maintenance Station	
ADOT&PF Trims Maintenance Station	
ADOT&PF Tudor Road Maintenance Station	
ADOT&PF Willow Maintenance Station	
ADPS State Troopers – Peger Road	
Alyeska Pipeline WID	143
Aniak White Alice Site / Middle School	
Old School Site – Anvik	
Badger Road Area-wide	147
BPXA North Slope Sites	148
BP Exploration of AK (BPXA), Well Cellar Investigation	
Buckland Tank Farm Diesel Spill	
Cannery Creek Hatchery HOT's	151
Caribou Inn Spill	152
City of Kobuk former Fuel Tank Farm	153
Cook's Corner Tesoro – Sterling	
DeBarr Wal-Mart (Miller Properties)	155
Drill Site 16 Flowline Release	
DS-5 Access Road, Vac Truck Rollover	
Eni Rock Flour #2	
Eskimo Creek Seep	159
Fire Lake Flying Club	
Flow Station 2 Oil Transit Line Spill	

F/T Westward Grounding	162
F/V Nordic Viking Grounding	163
Gaffney Road Area-Wide Groundwater Investigation	164
GC-2 Oil Transit Line	166
GC2 Tank 8511 Spill	
GC2 and FS2 Oil Spills and Corrosion Investigation	168
Huslia Huntington School AST's	169
Iniakuk River (Bettles Abandoned Drums)	170
Kaltag School Oil Seep	
Kipnuk Ruptured Fuel Line	172
Kotlik – Former BIA School Playground	173
Kuparuk 2U-2W Crude Common Line Spill	174
Kwigillingok Former BIA School	175
M & M Enterprise Wyoming Dr	176
M/V Cougar Ace	178
Manley Hot Springs Gravel Pit	179
Mark Air – King Salmon	180
North Delta Tank Farm – End of the Alaska Highway Arch	181
Noyes Slough	182
Old Palmer Laboratory	183
Old Village Store – Mountain Village	184
Port Heiden Former Tank Farm	
Red Dog Mine Fugitive Dust Project	186
River Terrace RV Park	187
Sand Point Abandoned Drum Site	188
Selawik Tank Farm Release	
Shishmaref Tank Farm Spill	190
Sterling ZipMart	191
Stevens Village Old School	193
Togiak Fisheries	194
Trans Alaska Pipeline, RGV-32	195
Weeks Field Area Wide	196
West Nome Tank Farm	197
Wrangell Institute	198

**Project/Site Name:** 314 Wendell Ave (formerly MC Commercial Cleaners)

Location: Fairbanks, Alaska

 Project Manager:
 Farris, Ann
 Tel: (907) 451-2104

 Site ID Number:
 3821
 Ledger Code: 14981360

<u>Situation:</u> The results from Phase I and Phase II studies in 2001 and 2002 indicated a chlorinated solvent plume in the Wendell Avenue Area in downtown Fairbanks. A dry cleaner (formerly MC Commercial Cleaners) at 314 Wendell Avenue appears to be one source area and the Golden Heart Utility sewer lines appear to be transporting the contamination eastward along Wendell Avenue.

Tetrachloroethene, Trichloroethene, Dichloroethene, and Vinyl Chloride were detected in the groundwater and soil gas immediately up and downgradient of 314 Wendell at elevated concentrations. The estimated groundwater flow is to the north-northwest and there is a possibility that chlorinated solvents are reaching the Chena River. In addition, there are buildings on the 314 Wendell property and in the immediate vicinity that are potentially impacted by contaminant vapors.

## **FY08 Actions:**

The primary risk to human health in this area appeared to be exposure to vapors due to vapor intrusion. To address the potential for current exposure in these buildings, ADEC completed vapor intrusion assessment at three buildings with the highest risk. The vapor intrusion sampling indicated high soil gas concentrations on the dry cleaner property which warrants further investigation.

FY08 Response Fund Expenditures: \$48,824.00 FY08 Cost Recovery: \$0.00

## **FY09 Projected Actions and Expenditure Amounts:**

The contractor shall conduct a complete release investigation to delineate the source areas, understand the hydrology, and evaluate the transport pathways including vapor intrusion and the impacts on the Chena River.

Estimated FY09 Costs: \$245,000

Project/Site Name: 6-Mile Groundwater Monitoring

Location: Fairbanks/North Pole, Alaska

 Project Manager:
 Ann Farris
 Tel: (907) 451-2104

 Site ID Number:
 1987310924701
 Ledger Code: 14621570

#### Situation:

In 1995/1996, an area-wide trichloroethylene (TCE) groundwater plume was discovered in the Six-Mile Richardson Highway area. The plume is over a mile in length, up to 1200 feet wide, and up to 100 feet in depth. It extends in a northwesterly direction from south of the New Richardson Highway to the Six-Mile Village Subdivision area.

The plume impacted fifteen residential drinking water wells and the homeowners were provided financial assistance to install water treatment systems (e.g., carbon filters) to remove the TCE from their drinking water. Individual site investigations were conducted concurrently with the initial phases of the area wide groundwater investigation. Site investigations at the McCall, Holder, Walsky, and 6-Mile Truck Shop properties concluded that there are multiple source areas where TCE was discharged to the ground. The individual source areas are creating groundwater plumes that eventually merge together to form the area-wide plume. The source areas appear to be located on the Holder and Walsky properties.

In 1996, an annual long-term groundwater program was initiated that included permanent monitor wells and a selected number of residential wells. The data indicates a decreasing trend in contaminant concentrations over time.

#### **FY07 Actions:**

Continue the annual long-term ground water monitoring program and treatment system of residential water wells that are impacted.

FY07 Response Fund Expenditures: \$49,350.00

FY07 Cost Recovery: State Owned – No Cost Recovery

## **FY08 Actions**:

Continue the annual long-term ground water monitoring program and treatment system of residential water wells that are impacted.

FY08 Response Fund Expenditures: \$50,300.00

FY08 Cost Recovery: State Owned – No Cost Recovery

## **FY09 Projected Actions and Expenditure Amounts:**

In FY09, the long-term monitoring will be continued along with residential well sampling. Additionally, the contractor will complete an inventory of homes over the plume area to determine if the vapor intrusion pathway is potentially complete.

Estimated FY 09 Costs: \$35,525

Project/Site Name: ADNR Asphalt Drum Site
Location: Delta Junction, Alaska

 Project Manager:
 Neal Everson
 Tel: (907) – 451-2117

 Site ID Number:
 1156
 Ledger Code: 14258680

## Situation:

In 1990 ADEC investigated a public complaint regarding abandoned drums with unknown contents leaking on the ground. 16 corroded drums were found and determined to contain liquid asphalt. The extent of contamination and threat to human health was unknown. A 1998 site visit identified 22 drums of asphalt product. Drums were further deteriorated with bullet holes and corrosion. Given the remote location and lack of receptors, the site ranked as low priority. The drums are located 12 miles from Delta Junction at Mile 278 of the Richardson Highway behind Timber Station and appear to have been abandoned ten or more years ago. Site is several hundred feet northwest of the Haines Pipeline Timber Pump Station. The drums are located on state land managed by DNR.

#### **FY08 Actions:**

The drums were characterized and disposed. The soil contamination was also characterized.

FY08 Response Fund Expenditures: \$24,271.00

FY08 Cost Recovery: State Owned – No Cost Recovery

## **FY09 Projected Actions and Expenditure Amounts:**

The final report was pending and the contract ended before completion. Additional funds are for completion of the final report.

Estimated FY09 Costs: \$8,200

Project/Site Name: ADNR Ptarmigan Creek Trailhead

Location:Chugiak, AlaskaProject Manager:Jim FrechioneTel: (907) 451-5175Site ID Number:1997210024607Ledger Code: 14231780

## **Situation:**

The site currently serves as a parking area for the ADNR Chugach State Park – Ptarmigan Creek Trailhead. The past use of the property - possibly as a gravel pit - reportedly had a 10,000-gallon diesel tank installed by Denali Fuel Service. It was later removed by US Park Service. There was minimal assessment data to indicate if contamination existed on site and it was determined to assess the current conditions in order to make a determination regarding its environmental status.

## **FY07 Actions:**

The assessment report by ADEC term contractor provided site specific information to issue a decision document regarding the environmental status of the site.

FY07 Response Fund Expenditures: \$ 12,034.00

FY07 Cost Recovery: State Owned - No Cost Recovery

## **FY08 Actions**:

No activity and no further action is anticipated.

FY08 Response Fund Expenditures: \$ 0.00

FY08 Cost Recovery: State Owned – No Cost Recovery

Project/Site Name: ADOT&PF 7 Mile Maintenance Stati
Location: MilePost 62 Dalton Highway, Alaska

 Project Manager:
 Jim Frechione
 Tel: (907) 451-5175

 Site ID Number:
 1989720102401
 Ledger Code: 14209680

#### **Situation:**

The ADOTPF 7 Mile Maintenance Station was developed as a gravel extraction area and currently serves as a state maintenance facility. The activities required fuel storage for power generation; heating and/or vehicle use. There were numerous spills documented over the years with an estimated 18,000 gallons released in the 1980s. There was also a used oil tank (and contaminated soil) removed in 1995 and this area was subsequently buried beneath a new portion of the shop building. There was contaminated soil left in place because it could not be excavated due to building foundation and the utilities located there.

A 2006 site investigation installed three soil borings that were converted into groundwater monitor wells. The locations were intended to assess soil and groundwater around the shop building and the drinking water well. Soil contamination (DRO) was detected in all of the borings and groundwater (8 to 14 feet bgs) had DRO; GRO and benzene above cleanup levels. The drinking water well was sampled with no detection of contamination.

## **FY07 Actions:**

The assessment report by ADEC term contractor provided site specific information to issue a decision document regarding the environmental status of the site.

FY07 Response Fund Expenditures: \$31,636.00

FY07 Cost Recovery: State Owned – No Cost Recovery

## **FY08 Actions:**

No activity in this period.

FY08 Response Fund Expenditures: \$ 0.00

FY08 Cost Recovery: State Owned – No Cost Recovery

## FY09 Projected Actions and Expenditure Amounts:

Possible groundwater monitoring to establish concentration trends.

Estimated FY09 Costs: Unknown

Project/Site Name: ADOT&PF Aniak Airport

Location:Aniak, AlaskaProject Manager:Don SeagrenTel: (907)262-5210 (ext 233)Site ID Number:1992250133501Ledger Code: 14812980

#### **Situation:**

The Aniak Airport managed by ADOTPF has a number of environmental issues associated with hazardous substance contamination. They include: ADOTPF Maintenance Station; Bldg 301; Runway Apron; and the City of Aniak Shop property. In an effort to evaluate the contamination at the airport facility versus an individual site approach, ADEC initiated an area wide groundwater assessment to determine the nature and extent of contamination. The Aniak Airport facility was reviewed for hazardous substance contamination and impacts to groundwater. There were numerous sites previously addressed as separate areas but the 2003 effort was intended to assess the facility on an "area wide" approach. Site status was documented and soil samples collected from known and potential source areas to identify contaminants of concern for the purpose of site characterization and to assist with future cleanup decisions.

## **FY07 Actions:**

The groundwater monitor plan was reviewed and long term monitor wells were identified and other wells were identified for decommission. The groundwater continued to be monitored and an area of the runway was investigated for possible buried drums.

FY07 Response Fund Expenditures: \$ 20,676.00

FY07 Cost Recovery: State Owned – No Cost Recovery

## **FY08 Actions:**

No activity during this period.

#### **FY09 Projected Actions and Expenditure Amounts:**

One round of groundwater monitoring will be conducted.

Estimated FY09 Costs: \$36,100

Project/Site Name: ADOT&PF Bernice Lake Maintenance Facility

Location: Kenai, Alaska

Project Manager: N/A Tel: N/A

Site ID Number: 4606 Ledger Code: 14242880

## **Situation:**

During the removal of two 2,500 gallon diesel underground storage tanks (UST) that were not registered, a small area of DRO contamination of 769 mg/kg was collected underneath the piping. The extent of the area contaminated was very limited and it was close to the east edge of the UST excavation where no DRO impacts were observed. Groundwater was not encountered or impacted. Approximately 60 cubic yards of soil was excavated, screened and PID readings were less than 1ppmV and the soil was used as backfill in the excavation. Tanks pre dated the time of the Underground Storage Tanks registration, and were not used after the property was transferred from the Department of Natural Resources to Department of Transportation through an Interagency Land Management Transfer in May of 1964. At the time of property transfer records did not disclose the presence of an underground storage tank.

## **FY08 Actions:**

A contractor was hired to perform site characterization and underground storage tank closure. FY08 cleanup actions resulted in a determination that no further assessment or cleanup action was needed and the risk to human health and the environment was minimal at the site.

FY08 Response Fund Expenditures: \$28,777.00

FY08 Cost Recovery: State Owned – No Cost Recovery

## **FY09 Projected Actions and Expenditure Amounts:**

None.

Estimated FY09 Costs: \$0

Project/Site Name: ADOT&PF DPS Ketchikan

Location: Ketchikan, Alaska
Project Manager: Wanstall Bruce

Project Manager:Wanstall, BruceTel: (907) 465-5210Site ID Number:3991Ledger Code: 14158680

## Situation:

An unknown volume of petroleum contaminated material currently remains in mixed sand & gravel just above bedrock where regulated underground storage tanks were removed in 1999. The lens of residual contamination on the north side of the excavation is saturated by groundwater. The dispenser island piping was capped at the excavation and left in place under a concrete pad and awning cover over the main drive near the main building. The stockpile of contaminated material was stored on a liner on the property. In 2005 and in 2007, ADEC observed no sheen in sediment or water during inspection of a year-round stream located 20 feet from the former UST site.

## **FY08 Actions:**

In 2008, soil borings advanced to bedrock found no groundwater under the concrete dispenser island and piping run. Three monitoring wells were installed at the former UST excavation in a line parallel with the stream. Analysis of water samples from the wells found weathered gasoline in concentrations below ground and surface water standards. Analysis of the samples from contaminated soil stockpile detected none of the hydrocarbon analytes.

FY08 Response Fund Expenditures: \$14,800.00

FY08 Cost Recovery: State Owned – No Cost Recovery

## **FY09 Projected Actions and Expenditure Amounts:**

Collect water samples from the three monitoring wells and analyze for GRO, DRO and RRO.

Estimated FY09 Costs: \$10,000

Project/Site Name: ADOT&PF Dillingham Maintenance Station

Location: Dillingham, Alaska

 Project Manager:
 Don Seagren
 Tel: (907) 262-5210 (X 233)

 Site ID Number:
 2000250006701
 Ledger Code: 14205180

## **Situation:**

In September 1999, 3 underground storage tanks were removed and contaminated soil was identified. There was 35 cubic yards of soil excavated and stored on site. The sample data indicated contamination remained above cleanup levels in the ground and the soil stockpile.

## **FY07 Actions:**

DEC contracted with term contractor to evaluate current site conditions and collect samples from the site. Current data indicated contamination was lower than previously reported but areas still exceeded cleanup levels. The current data resulted in a conditional closure decision for the site.

FY07 Response Fund Expenditures: \$59,920.00

FY07 Cost Recovery: State Owned – No Cost Recovery.

## **FY08 Actions:**

No activity in this period.

FY08 Response Fund Expenditures: \$ 0.00

FY08 Cost Recovery: State Owned – No Cost Recovery

## **FY09 Projected Actions and Expenditure Amounts:**

Continue groundwater monitoring to establish trends in concentrations.

Estimated FY09 Costs: \$30,000.00

Project/Site Name: ADOT&PF Griffin Building

Location: Kodiak, Alaska

<u>Project Manager</u>: N/A <u>Tel</u>: N/A

Site ID Number: 489 <u>Ledger Code</u>: 14242380

## **Situation:**

Leaking heating fuel tanks installed during WWII and 100 cubic yards of contaminated soil were removed from this site in 1989. A recovery well was installed and remained in place until 2007.

## **FY08 Actions:**

A DEC contractor conducted a site assessment including soil and groundwater sampling. No contamination above cleanup levels was detected. DEC approved site closure.

FY08 Response Fund Expenditures: \$21,428.00

FY08 Cost Recovery: State Owned – No Cost Recovery

## FY09 Projected Actions and Expenditure Amounts:

None.

Estimated FY09 Costs: \$0

Project/Site Name: ADOT&PF Haines Maintenance Station

 Location:
 Haines, Alaska

 Project Manager:
 Bruce Wanstall
 Tel: (907) 465-5210

 Site ID Number:
 2000110001001
 Ledger Code: 14228480

#### **Situation:**

In October 1999, two underground storage tanks, piping and dispensers were removed. Petroleum contaminated soil was found in surface soil and four feet below ground surface where ground water was encountered. Contamination extended to six feet and 50 cubic yards of soil was excavated and transported off-site. Soil sample data identified contamination (approximately 20 cubic yards) remaining on-site. A heating oil tank was identified in 2004 as another possible source of contamination.

## FY 07 Actions:

In late April 2007, field activities at the Haines property were limited by unusual shallow groundwater levels at less than three feet depth resulting from the excessive winter snowfall. Attempts to dewater the buried heating oil tank to allow closure by removal were determined to be impractical. ADEC decided to close the tank in-place using clean sand. Test pits were excavated to collect soil samples at the tank ends. The contaminated groundwater was treated and discharged on-site. Reconnaissance of the site and adjacent properties was completed for the conceptual site model.

FY07 Response Fund Expenditures: \$ 26,654.00

FY07 Cost Recovery: State Owned – No Cost Recovery

#### FY 08 Actions:

In October 2007, Hoefler Consulting Group delivered *Groundwater Assessment Report for Haines ADOT&PF Haines, Alaska* for a project in FY07 that closed a heating oil tank and installed ground water monitoring wells to assess petroleum contamination from USTs removed and closed on the property. Although visual and olfactory evidence of diesel fuel was observed in soil borings, the analytical data on water samples collected from the wells detected petroleum concentrations below 18 AAC 75 Table C cleanup criteria. Although the approved final report recommends no further action at the site, 18 AAC 75.345(h) regulation requires that a trend in contaminant concentrations be established through long term monitoring to include seasonal variation.

FY08 Response Fund Expenditures: \$19,433.00

FY08 Cost Recovery: State Owned – No Cost Recovery

## **FY09 Projected Actions and Expenditure Amounts:**

Groundwater samples must be collected in spring 2009 to establish a seasonal trend in contaminated groundwater.

Estimated FY 09 Costs: \$12,000

Project/Site Name: ADOT&PF Homer Maintenance Station

Location: Sterling Highway, Homer, Alaska

 Project Manager:
 Don Seagren
 Tel: (907) 451-5175

 Site ID Number:
 1989230023003
 Ledger Code: 14205380

## Situation:

An estimated 700 gallons was spilled from a 1000 gallon used oil tank as a result of a faulty oil/water separator and possible tank overflow. The fuel product spilled into the floor drain and under the building and through the pipes that lead to a roadside ditch. Approximately 80 yards of soil was removed and transported off site. Further site assessment and cleanup generated 400 cubic yards of contaminated soil that was also transported off site. Contamination remains under the slab and adjacent to the foundation, along with contaminated perched groundwater.

## **FY07 Actions:**

The site assessment report by ADEC term contractor provided information regarding current status of soil and groundwater contamination.

FY07 Response Fund Expenditures: \$21,705.00

FY07 Cost Recovery: State Owned – No Cost Recovery

## **FY08 Actions:**

No activity in this period.

FY08 Response Fund Expenditures: \$ 0.00

FY08 Cost Recovery: State Owned – No Cost Recovery

## **FY09 Projected Actions and Expenditure Amounts:**

Possible groundwater monitoring to establish concentration trends.

Estimated FY09 Costs: \$4,000.00

Project/Site Name: ADOT&PF Kodiak Airport SREB

Location: Kodiak, Alaska

Project Manager: N/A <u>Tel</u>:

Site ID Number: 2610 Ledger Code: 14697580

## Situation:

During assessment activities in conjunction with the demolition of the Snow Removal Equipment (SRE) building at the Kodiak Airport, petroleum contaminated soils were encountered in association with the heating oil tank at the building. Monitoring wells were installed and excavated soil was stockpiled.

## **FY08 Actions:**

Cleanup completed. Stockpile was spread at the airport. Water monitoring indicated that remaining contamination could be expected to attenuate over time. The site is in a flight zone of the Kodiak Airport and land use is restricted to no buildings or obstructions.

FY08 Response Fund Expenditures: \$42,247.00

FY08 Cost Recovery: State Owned – No Cost Recovery

## **FY09 Projected Actions and Expenditure Amounts:**

None.

Estimated FY09 Costs: \$0

Project/Site Name: ADOT&PF Kotzebue Airport Maintenance Station

Location: Kotzebue, Alaska

Project Manager:Cardona-Marek, TamaraTel: (907) 451-2192Site ID Number:25111Ledger Code: 14243780

## Situation:

The Contaminated Sites (CS) database has listed several sites in Kotzebue that are currently active and for which the risks for human health and/or the environment have not been assessed. These risks will be assessed through CIP funding for FY09. However, petroleum contamination risks are expected to be present at ADOT&PF Kotzebue Airport Maintenance Station and the Kotzebue Drum Dump which may require further site characterization and clean up.

The purpose of this contract will be to follow up with the investigation done during FY09 in which the status of the contamination at several sites in Kotzebue is planned to be assessed. This contract will include actions such as additional monitoring or cleanup work at the Kotzebue sites.

#### **FY08 Actions:**

Consultant reviewed all the files and generated a work plan to fill data gaps and understand area wide hydrology.

FY08 Response Fund Expenditures: \$21,654.00

FY08 Cost Recovery: State Owned – No Cost Recovery

## **FY09 Projected Actions and Expenditure Amounts:**

The proposed work will cover additional characterization work needed to determine the extent of contact with surface water in Kotzebue Lagoon and Kotzebue Sound and the potential ecological impact to fisheries if contaminants migrate to surface water.

Estimated FY09 Costs: \$44,600

Project/Site Name: ADOT&PF McGrath Airport Retardant Ramp

Location: McGrath, Alaska

Project Manager: N/A Tel:

Site ID Number: 23291 <u>Ledger Code</u>: 14679280

## Situation:

The site is owned by the State of Alaska ADOTPF; it is leased by BLM and sub leased to DNR for fire suppression activities. The site was originally used by the military and the runway was built over an old dumpsite; buried drums were reported to be visible off the end of the runway following spring flooding. There are reports of BLM fuel spills in the early 1970's. ADNR (Division of Forestry) removed two underground.fuel tanks in 1991. Soil and groundwater contamination was noted in assessments in 1991; 1993; 1995; 1997 and 2001. Since the site was active (i.e., continued use as a fire fighting staging area), cleanup options were limited. A soil vapor extraction system operated from 1995 until it was removed in 2007.

## **FY08 Actions:**

DEC hired a term contractor to assess the current status of groundwater wells and soil vapor extraction system in place at this site, sample groundwater, and decommission installations that are no longer needed. DEC determined that cleanup is complete. Although soil and groundwater contamination remain on site, this area continues to be used as an active fire suppression staging area and the contamination was determined to be stable. Site specific conditions were established that require DEC contact before soil or groundwater are proposed for off-site transport and groundwater wells are prohibited without DEC approval.

FY08 Response Fund Expenditures: \$ 18,590.00

FY08 Cost Recovery: State Owned – No Cost Recovery

## **FY09 Projected Actions and Expenditure Amounts:**

None.

Estimated FY09 Costs: \$0

Project/Site Name: ADOT&PF Nome Maintenance Station

Location:Nome, AlaskaProject Manager:Jim FrechioneTel: (907) 451-5175Site ID Number:1993320028101Ledger Code: 14204080

## **Situation:**

The ADOTPF Nome Maintenance Station had underground storage tanks for fuel (both gasoline and diesel) and heating oil. The tanks were removed in the 1993 and 1994 with evidence of soil contamination. The tanks passed a tightness test but they were directly beneath the dispensers with evidence of surface releases and spills. The soil sample results from the gasoline and diesel tank areas were elevated at the time of removal but the heating oil tank had low level DRO.

A 2006 assessment of the former tank locations resulted in four test pits being excavated to assess the current soil and groundwater conditions. The soil sample results detected DRO and benzene contamination at the former gasoline and diesel tanks but not above the ingestion and inhalation. It was concluded that the contamination was limited in extent. In addition, the two water wells on site and the well on the adjacent residential property were sampled but did not detect contamination.

## **FY07 Actions:**

The assessment report by ADEC term contractor provided site specific information to issue a decision document regarding the environmental status of the site.

FY07 Response Fund Expenditures: \$ 22,251.00

FY07 Cost Recovery: State Owned – No Cost Recovery

#### FY08 Actions:

No activity in this period.

FY08 Response Fund Expenditures: \$ 0.00

FY08 Cost Recovery: State Owned – No Cost Recovery

## **FY09 Projected Actions and Expenditure Amounts:**

Possible groundwater samples may be collected to ensure no impacts to groundwater on (and off) site.

Estimated FY09 Costs: \$6,200.00

Project/Site Name: ADOT&PF Northway Lakeview Maintenance Station

Location: Northway, Alaska

 Project Manager:
 Jim Frechione
 Tel: (907) 451-5175

 Site ID Number:
 1988330111101
 Ledger Code: 14203580

#### **Situation:**

The site is located near Yarger Lake on the Alaska Highway North of Northway Junction. In addition to the ADOTPF Maintenance Facility, the site also served as the location of a former Haines/Fairbanks Pipeline Pump Station. The pipeline was decommissioned in 1960 but three above ground fuel storage tanks with associated piping and a fuel island remained at the facility. ADOTPF is currently using one of the ASTs and the dispenser island. An undetermined amount of fuel has been released at the site and impacted the drinking water well.

## **FY07 Actions:**

The April 2007 assessment report by ADEC term contractor provided site specific information from 12 test pits excavated and sampled for petroleum hydrocarbons. The hydrogeology is shallow top soil underlain by fractured bedrock. The drinking water well (280 feet) had benzene at 740 ppb. Additional characterization is required at the above ground tank location.

FY07 Response Fund Expenditures: \$41,773.00

FY07 Cost Recovery: State Owned – No Cost Recovery

## **FY08 Actions:**

Three above ground tanks were removed and 450 cy of contaminated soil was stockpiled on-site. Soil samples were collected in the excavation and stockpile. The on-site drinking water well was sampled and contained benzene above 500 ug/L.

FY08 Response Fund Expenditures: \$95,328.00

FY08 Cost Recovery: State Owned – No Cost Recovery

## **FY09 Projected Actions and Expenditure Amounts:**

None. The next planned expenditure will occur in FY10.

Estimated FY09 Costs: \$0

Project/Site Name: ADOT&PF Peger Road Maintenance Station

Location: Fairbanks, Alaska

 Project Manager:
 Ann Farris
 Tel: 907-451-2104

 Site ID Number:
 1991310907201
 Ledger Code: 14800780

#### Situation:

The Alaska Department of Transportation and Public Facilities (ADOTPF) Operations and Maintenance facility is located on Peger Road in Fairbanks. Environmental investigations began in the early 1990s, first under the direction of the ADOTPF, then continuing since 1998 under the direction of the Alaska Department of the Environmental Conservation (ADEC).

The release of chlorinated solvents, specifically trichoroethlene (TCE), and gasoline and diesel fuels have contaminated soil and groundwater within the facility. There are ground water contaminant plumes that extend off-site in the general direction of the regional ground water flow (southeast to northwest). There are two TCE ground water plumes and a petroleum plume. The TCE ground water plume associated with the Materials Laboratory is the longest off-site plume.

The TCE plume extends beyond 17<sup>th</sup> Avenue and during site characterization - other contaminants (benzene) were detected. Additional assessment activities in this neighborhood continued to define the distal end of the TCE and benzene plumes.

#### **FY07 Actions:**

The efforts to delineate the TCE and benzene plumes and identify other source areas continued. Additional ground water monitoring wells were installed and sample results were evaluated to define the nature and extent of the contamination.

In 2006-07, a GIS system of ground water and residential well data was initiated for future data retrieval and analysis. There were 12 residential water wells sampled and three new monitor wells installed. The monitor data was evaluated for updates to the conceptual site model.

FY07 Response Fund Expenditures: \$124,499.00

FY07 Cost Recovery: State Owned – No Cost Recovery

#### FY 08 Actions:

The plume delineation was completed for both the benzene and TCE plumes. Initial vapor intrusion samples were collected at the Materials Lab and the O&M building, which indicated high soil gas concentrations.

FY08 Response Fund Expenditures: \$139,867.00

FY08 Cost Recovery: State Owned – No Cost Recovery

## **FY09 Projected Actions and Expenditure Amounts:**

The groundwater plumes have been fully delineated as of the end of FY08. The FY09 work plan is to gather data on 11 monitoring wells that do not yet have established trends or have increasing trends. Several old, damaged labs will be decommissioned. The GIS will be maintained. The vapor intrusion pathway will be further evaluated to determine if the depressurization system should be operated at the materials lab.

Estimated FY 09 Costs: \$96,534

Project/Site Name: ADOT&PF - Regional Complex - Juneau

Location:Juneau, AlaskaProject Manager:Wanstall, BruceTel: (907) 465-5210Site ID Number:25131Ledger Code: 14223080

#### Situation:

Elevated concentrations of gasoline range hydrocarbons and benzene were detected in water samples from five of the monitoring wells and elevated concentrations of diesel range hydrocarbons were detected in seven of the wells located at former UST sites on the property. ORC socks were installed in monitoring wells to promote natural attenuation of petroleum contamination of the groundwater. Vapor badges were placed in six locations to screen for benzene in the ambient air of the office buildings in 2003; results were non-detect. LUST event ID 2594 comprises contaminated soil left in-situ at 5 UST closures by removal locations on the property.

## **FY08 Actions:**

Ground water monitoring of all wells and field testing of ambient air in one of the occupied buildings on the property was completed in 2007 and 2008. Results indicate that benzene and gasoline range hydrocarbon concentrations in groundwater between the source area and occupied buildings are declining. Exposure along the indoor air vapor intrusion pathway is not a current risk for the building that was tested.

FY08 Response Fund Expenditures: \$42,162.00

FY08 Cost Recovery: State Owned – No Cost Recovery

## **FY09 Projected Actions and Expenditure Amounts:**

Additional ground water monitoring is needed in FY09 and FY10 and the use of oxygen releasing compounds (ORC) socks to promote the attenuation trend is recommended. A temporary contaminated soil stockpile should be removed and remediated off-site in FY09 or FY10. Indoor air assessment/monitoring is not recommended unless the declining groundwater concentration trend is reversed in the FY09 data.

Estimated FY09 Costs: \$30,000

Project/Site Name: ADOT&PF Silvertip Maintenance Station

Location: MilePost 60 Seward Highway, Alaska

 Project Manager:
 Don Seagren
 Tel: (907) 451-5175

 Site ID Number:
 1990230013606
 Ledger Code: 14950780

## Situation:

This former ADOTPF Silvertip Maintenance facility had diesel and gasoline tanks removed in the late 1980s but the site was not assessed for the nature and extent of contamination. A recent ADEC assessment of the site identified another tank and impacted soil.

## **FY07 Actions:**

The site assessment report by ADEC term contractor provided information regarding removal of the tanks and further characterization of contamination.

FY07 Response Fund Expenditures: \$ 35,072.00

FY07 Cost Recovery: State Owned – No Cost Recovery

## **FY08 Actions:**

No activity in this period.

FY08 Response Fund Expenditures: \$ 0.00

FY08 Cost Recovery: State Owned – No Cost Recovery

## **FY09 Projected Actions and Expenditure Amounts:**

Possible groundwater monitoring to establish concentration trends.

Estimated FY09 Costs: \$10,000.00

Project/Site Name: ADOT&PF Sitka Airport Maintenance Station

Location:Sitka. AlaskaProject Manager:Wanstall, BruceTel: (907) 465-5210Site ID Number:23179Ledger Code: 14240680

#### Situation:

Diesel range hydrocarbons and gasoline hydrocarbons were detected in soil samples collected at the water table interface at three feet below ground surface. DRO and GRO concentrations were 16,000 mg/kg and 640 mg/kg respectively; benzene was not detected.

## **FY08 Actions:**

In November, 2007, term contractor SLR completed ground water assessment of soil and groundwater for regulated underground storage tank closures and with the new data developed a conceptual site model for the facility. *ADOT&PF Airport Maintenance Shop Site Assessment Report Sitka*, *Alaska* indicated that target analytes were detected in soil and ground water below applicable Method Two screening levels with the exception of benzene in soil from HB04 at 0.00295mg/kg.

SLR 2007 Report data determined that since ground water at the facility is shallow (4.1 feet below ground surface) and the underground storage tanks are in the zone of ground water influence, a direct release from the existing buried tanks could occur. Even though no contaminant concentrations exceeded cleanup levels, ground water is considered an impacted media with regards to the conceptual site model. Other completed exposure pathways include incidental soil ingestion or dermal contact and indoor or outdoor air. The level of risk is abated by the presence of an asphalt cap across the site.

FY08 Response Fund Expenditures: \$29,717.00

FY08 Cost Recovery: State Owned – No Cost Recovery

## **FY09 Projected Actions and Expenditure Amounts:**

Sample the monitoring wells and analyze for BTE, GRO, DRO, and RRO

Estimated FY09 Costs: \$12,000.00

Project/Site Name: ADOT&PF Tanana Maintenance Station

Location: Tanana, Alaska Project Manager: Jim Frechione

Tel: (907) 451-5175 Site ID Number: 2004310127501 Ledger Code: 14231480

## Situation:

Several abandoned drums were identified behind the ADOT&PF maintenance shop at the Tanana Airport in 2004. The drums were suspected to contain waste oil and were in a former location of a leaking above ground storage tank that was removed in 2006.

## **FY07 Actions:**

The interim removal action and site assessment were intended to provide site specific information to issue a decision document regarding the environmental status of the site.

FY07 Response Fund Expenditures: \$ 21,124.00

FY07 Cost Recovery: State Owned – No Cost Recovery

## FY 08 Actions:

The interim removal action and site assessment were intended to provide site specific information to issue a decision document regarding the environmental status of the site. DEC prepared a proposal to have the 4 drums transported off site (to an approved facility) and to address the soil contamination in the area of the leaking drums and the above ground tank

FY08 Response Fund Expenditures: \$ 19,050.00

FY08 Cost Recovery: State Owned – No Cost Recovery

## **FY09 Projected Actions and Expenditure Amounts:**

Possible groundwater samples may be collected to ensure no impacts to groundwater on (and off) site. The final report from FY08 is pending. Recommendations will follow.

Estimated FY 09 Costs: \$52,900 <u>Project/Site Name</u>: **ADOT&PF Trims Maintenance Station**<u>Location</u>: MilePost 218 Richardson Highway, Alaska

 Project Manager:
 Jim Frechione
 Tel: (907) 451-5175

 Site ID Number:
 1988330129109
 Ledger Code: 14209580

## **Situation:**

The ADOTPF Trims Maintenance facility had numerous spills of fuel product over the years. There were underground tanks removed in 1986 and 1998 with soil contamination identified. However, a release investigation was not conducted but it was recognized that the shop and former leach field required assessment. An August 2002 sample of the drinking water well did not detect contamination.

## **FY07 Actions:**

The assessment report by ADEC term contractor provided site specific information to issue a decision document regarding the environmental status of the site.

FY07 Response Fund Expenditures: \$26,479.00

FY07 Cost Recovery: State Owned – No Cost Recovery

## **FY08 Actions:**

No activity in this period.

FY08 Response Fund Expenditures: \$ 0.00

FY08 Cost Recovery: State Owned – No Cost Recovery

## FY09 Projected Actions and Expenditure Amounts:

Possible groundwater monitoring (drinking water well) to determine any impacts

Estimated FY09 Costs: \$5,000.00

Project/Site Name: ADOT&PF Tudor Road Maintenance Station

Location: Boniface Parkway and Tudor Road, Anchorage, Alaska

 Project Manager:
 Bill O'Connell
 Tel: (907) 269-3057

 Site ID Number:
 1990210918601
 Ledger Code: 14978980

### Situation:

The 20-acre site is used to store and maintain road maintenance vehicles and store materials and chemicals for road maintenance since the early 1970's. Contamination of the property (soil and groundwater) resulted through releases from five former UST's, direct discharge of liquid waste to the ground surface, and facility practices. There are approximately 40 monitoring wells at the site to characterize three main groundwater plumes. Free phase gasoline and its plume at building 4801, gasoline/diesel groundwater contamination at building 5820, and chlorinated solvent contaminated groundwater at building 5750. Four clustered monitoring wells have been installed near building 5750 to determine any vertical concentration gradient. Data indicates that groundwater contaminant concentrations are higher in the upper portion of the aquifer. This information will be used to determine remedial actions to be implemented.

# FY07 Actions:

Groundwater and surface water sampled and decommissioned 31 wells. Surface water samples were collected from the storm water detention pond.

FY07 Response Fund Expenditures: \$11,997.00

FY07 Cost Recovery: State Owned – No Cost Recovery

#### **FY08 Actions:**

Activities conducted in FY 08 included surface water and sediment sampling, groundwater sampling, and sampling of soil near the sand/salt storage area to evaluate impacts to offsite ecological receptors.

FY08 Response Fund Expenditures: \$42,808.00

FY08 Cost Recovery: State Owned – No Cost Recovery

# **FY09 Projected Actions and Expenditure Amounts:**

None.

Estimated FY09 Costs: \$0

Project/Site Name: ADOT&PF Willow Maintenance Station

Location:Willow, AlaskaProject Manager:Todd BlessingTel: (907) 451-5175Site ID Number:1993220112701Ledger Code: 14229280

### **Situation:**

In 1993, a 1,000 gallon heating oil tank was removed from the site and diesel contaminated soil was discovered. In 1997, two 3,000 gallon underground storage tanks (USTs) and associated dispensers were removed from the northeast portion of the site. The material excavated during the removal was used to backfill the excavation. A fire destroyed the former maintenance station in the early 2000s. In 2007, ADEC's contractor, Shannon and Wilson, conducted a site characterization. Twenty one test pits were dug and eight soil borings were advanced and completed as groundwater monitor wells. Soil and groundwater samples indicated that both media were impacted above ADEC cleanup criteria.

### **FY07 Actions:**

The assessment report by ADEC term contractor provided site specific information to issue a decision document regarding the environmental status of the site.

FY07 Response Fund Expenditures: \$ 43,000.00

FY07 Cost Recovery: State Owned – No Cost Recovery

#### **FY08 Actions:**

ADEC's contractor provided a final report, including a conceptual site model, documenting 2007 field activities to characterize soil and groundwater contamination. The report included: project background, a description of field activities, all field and laboratory test results, a site plan, soil boring logs, photographs, groundwater flow characteristics, field observations, any deviations from the work plan, an interpretation of findings and conclusions and recommendations for further assessment, monitoring and corrective actions.

FY08 Response Fund Expenditures: \$ 6,309.00

FY08 Cost Recovery: State Owned – No Cost Recovery

## **FY09 Projected Actions and Expenditure Amounts:**

ADEC's contractor will prepare a site investigation/cleanup work plan; coordinate with EPA's Underground Injection Control Program for injection well decommissioning, excavate and dispose of impacted soil at the former heating oil UST, holding tank, former diesel and gasoline USTs, and dry well locations; sample the on-site drinking water and monitoring wells; decommission the drinking water well; and provide a final report to ADEC.

Estimated FY09 Costs: \$53,213.06

Project/Site Name: ADPS State Troopers - Peger Road

Location: Fairbanks, Alaska

 Project Manager:
 Ann Farris
 Tel: 907-451-2104

 Site ID Number:
 1999310015901
 Ledger Code: 14997960

## **Situation:**

The Alaska Department of Public Safety, State Troopers facility is located on Peger Road in Fairbanks. Two fuel storage tanks (a gasoline and aviation fuel) were removed in 1999. There is a groundwater contaminant plume in the area and this site was investigated to determine if it a possible source area for benzene contamination.

## **FY07 Actions:**

The assessment report by ADEC term contractor provided site specific information to issue a decision document regarding the environmental status of the site. There was no contamination identified at this site.

FY07 Response Fund Expenditures: \$41,992.00

FY07 Cost Recovery: State Owned – No Cost Recovery

## **FY08 Projected Actions and Expenditure Amounts:**

No further action proposed.

Estimated FY08 Costs: \$0.00

Project/Site Name: Alyeska Pipeline WID

Location: Alyeska Pipeline Corridor and Valdez Marine Terminal

Project Manager:McLoone, KeatherTel: (907) 269-7526Site ID Number:VariousLedger Code: 14818360

## **Situation:**

This is an "umbrella" financial code for all Alyeska Pipeline Services sites. Currently there are 36 conditionally closed and 43 open sites.

# FY 08 Actions:

Activities performed on these sites are limited to ADEC oversight which includes review and approval of plans and reports, meetings, site visits, file review for site decisions, database updates etc.

FY08 Response Fund Expenditures: \$ 24,090.00 FY08 Cost Recovery: \$ 12,984.00

# FY09 Projected Actions and Expenditure Amounts:

FY 09 activities will be generally the same as those in FY 08.

Estimated FY 09 Costs: \$90,000.00

Project/Site Name: Aniak White Alice Site / Middle School

Location: Aniak, Western Alaska

Project Manager: John Halverson Tel: (907) 269-7545

<u>Site ID Number</u>: 198925X902506 <u>Tracking Number</u>: 14812960

### Situation:

Aniak is located on the south bank of the Kuskokwim River in the Yukon-Kuskokwim Delta with a population of 528. It lies 92 air miles northeast of Bethel and 317 miles west of Anchorage. The Aniak Middle School building and property was initially developed and used by the Air Force in the 1950s as a "White Alice" communication system during the Cold War. By the late 1970s the military facility was obsolete and was turned over to the School District, which renovated the main building and used it for a school from 1981 until 2003. The Alaska Department of Transportation and Public Facilities has owned the property since 1965 and currently leases the site to the Kuskokwim School District and ALASCOM, Inc.

During White Alice operations and renovation of the school by contractors, fluids containing polychlorinated biphenyls (PCBs) were spilled in and around the generator room and onto the ground outside the building, resulting in soil contamination. Hazardous materials were placed into drums that were moved to various locations on the property, where additional spills reportedly occurred.

The U.S. Air Force and ADEC conducted PCB cleanup at the site between 1979 and 1983 and attempted to remove all PCB contaminated material and soil containing more than 50 parts per million (ppm) PCB. After additional contamination was discovered in 1994, the Army Corps of Engineers assumed responsibility for the military's portion of the contamination under "Formerly Used Defense Site Program".

In 1997, the U.S. Environmental Protection Agency released a report that showed PCBs remained in soil outside the middle school wood shop, which was the former generator room at the White Alice Site. Subsequent sampling inside the school documented that PCBs had been tracked into the building. With DEC oversight, the Corps' contractors cleaned the inside of the Middle School and covered PCB-contaminated soil outside the school with a temporary liner and six inches of clean soil.

Since 1998, DEC has been working with the potentially responsible parties (PRPs) for PCB contamination at the site including: the federal government, the State (as the landowner), the Kuspuk School District and its contractors that renovated the site, and the Air Force contractors that operated the White Alice site.

Between 1998 and 2003, DEC hired contractors to better characterize the extent and location of remaining PCB contamination, cleanup a portion of the site, and complete a feasibility study to evaluate alternatives for completing the cleanup. Excavation and off-site disposal of soil containing more than 1 ppm PCB was recommended as the best overall alternative when considering regulatory compliance, protection of human health and safety, implementability, effectiveness and cost.

In 2004, the Alaska Department of Law sent letters to the potentially responsible parties (PRPs) requesting reimbursement of past State costs for responding to the PCB contamination and completion of the cleanup as outlined in the feasibility study report during 2004, or the State would conduct the cleanup and seek full cost recovery. DEC, the Dept. of Law, and the PRPs have been negotiating through an alternative dispute resolution process in an effort to reach a settlement agreement on the past and future cleanup costs and work. Extensive records reviews and information exchange have been completed, witness lists were created, depositions held, and negotiations are continuing. Questions were raised on PCB contamination in and potentially around the White Alice site septic system.

## **FY07 Actions:**

Settlement negotiations continued. The parties involved agreed further characterization is needed at and around the former WACS septic system. DEC contracted with Shannon and Wilson to conduct further sampling during October 2006. The septic system lines were excavated, but not removed, and soil samples collected beneath them. A grid system was used to guide surface and shallow subsurface soil samples

around the septic system manholes. Additional sampling was conducted in an area between the "equipment building" and the runway apron.

The Shannon and Wilson site characterization report prepared in May 2007 documents concentrations of PCBs, arsenic, chromium and TCE above cleanup levels in soil samples collected along the septic system piping. Samples collected from the septic system contained up to 262 mg/kg PCB, 3.27 mg/kg TCE and associated daughter products, along with elevated inorganics. Samples from soil borings installed around the septic system indicate contamination is fairly localized. A groundwater sample from a monitoring well adjacent to the septic system contained TCE at 0.0056 mg/l, slightly above the cleanup standard of 0.005 mg/l. PCB contaminated surface soil (up to 433 ppm) was documented around the septic system and behind the new truck fill containment pad for the above ground fuel tanks. TCE was also found in an upgradient soil boring at a depth of approximately 18 feet below ground and a concentration of 0.305 mg/kg.

FY07 Response Fund Expenditures: \$20,676.00 FY07 Cost Recovery: \$38,093.00

## **FY08 Actions:**

During FY08 Shannon and Wilson, under contract to DEC, installed and sampled several soil borings and monitoring wells to further define the extent of TCE contamination and implemented what was planned as the final PCB cleanup work. However, a larger extent and volume of PCB contaminated soil was found than anticipated. A recently installed truck loading rack for a bulk fuel storage system had to be removed. Contaminated soil was excavated, contained and staged in Aniak for shipment to permitted disposal facilities in the lower 48.

FY08 Response Fund Expenditures: \$ 581,877.00 FY08 Cost Recovery: \$ 0.00

### **FY09 Projected Actions and Expenditure Amounts:**

PCB cleanup work extended into FY09. Additional contaminated soil was excavated, the old septic system was removed, contaminated materials were shipped off-site for disposal and reports are being written to document the work completed. Due to the larger area and volume of contamination that were found, additional cleanup is planned in FY09/10 (calendar year 2009) to complete the project. Settlement negotiation with the PRPs will continue with respect to cost recovery.

Estimated FY09 Costs: \$3,753,683

Project/Site Name: Anvik - Old School Site

Location: Anvik, Alaska

Project Manager:Carnahan, JohnTel: (907) 451-2166Site ID Number:NA (reuse/redevelopment)Ledger Code: 14244160

## **Situation:**

The school was built by the Territory of Alaska in the mid 1950's with land deeded or leased to them by the Episcopal Church. In 1959 the school was turned over to the State of Alaska which ran the school until the late 1970's when it was turned over to the Iditarod Area School District. This site sits on about two acres on which one abandoned building still stands. The local tank farm is located on the northwest corner of the lot, approximately 100 feet from the main site. Suspected contaminants are restricted to the site and a small area surrounding the lot. A pipeline was built from the site, carrying electrical material and fuel for the generator, back through the woods to where the City of Anvik offices are now located. The property boundaries are not clear and it is not known if a survey was ever conducted. A private home owner believes a portion of his lot sits on the northeast to east corner of the Old School Site.

In the early 1980's the Iditarod Area School District contracted with a local resident (William Kruger) to clean up the Old School Site. The individual that was awarded the contract went in and demolished the school structure, removed some outlying buildings for personal use, and left rubble that still sits on the lot today. Most of the rubble has been covered or hidden by vegetation that has since grown over the lot. A pipeline also ran from the riverbank to the school's holding tanks, hauling fuel for the schools use. This pipeline was in operation for approximately 20 years and was believed to have leaks that were never tended to in a timely manner.

Asbestos, lead (remnant hazardous building materials) and possibly petroleum contamination is suspected at the site. It is assumed that any contamination is restricted to, and extends to a limited area surrounding the site.

#### **FY08 Actions:**

A modified Phase I Environmental Site Assessment was conducted in compliance with ASTM E1527-05 at the site and a work plan was developed. Field visits were conducted to determine the potential risk of exposure for future use. Upon completion of the field effort, the consultant prepared a final report that summarized their findings and made a recommendation for reuse of the site by the community.

FY08 Response Fund Expenditures: \$14,111.00

FY08 Cost Recovery: State Owned – No Cost Recovery

## **FY09 Projected Actions and Expenditure Amounts:**

None

Estimated FY09 Costs: \$0

<u>Project/Site Name</u>: **Badger Road Area-wide**Location: Fairbanks/North Pole

Project Manager: Jim Frechione Tel: 907-451-5175

Site ID Number: Tracking Number: 14136260

## Situation:

There were volatile organic compounds (VOC) detected at low concentrations (below drinking water cleanup levels) in several residential drinking water wells. The residential wells were originally tested as part of the Badger Chevron leaking underground storage tank (LUST) investigation in 2002 but the contaminants identified were not normally associated with a typical LUST site. Additional assessment activity was determined appropriate and residential wells were re-tested in 2005 to determine if there might be other source areas not associated with Badger Chevron. The 2005 test results were not conclusive and the source of the low level ground water contamination remains unknown.

## **FY07 Actions:**

DEC hired a term contractor to assess current groundwater quality conditions in the Badger Road area and determine any risk to drinking water wells.

FY07 Response Fund Expenditures: \$41,993.00 FY07 Cost Recovery: \$ 0.00

## **FY08 Actions:**

No activity in this period.

FY08 Response Fund Expenditures: \$ 0.00 FY08 Cost Recovery: \$ 0.00

## FY09 Projected Actions and Expenditure Amounts:

The area will be researched for all possible sources of contamination and the ground water sampling associated with the Badger Chevron LUST site will continue.

Estimated FY09 Costs: \$10,000.00

Project/Site Name: BPXA North Slope Sites

Location: Prudhoe Bay and surrounding area, Alaska

Project Manager:O'Connell, BillTel: (907) 269-3057Site ID Number:Various-See belowLedger Code: 14237960

## **Situation:**

This ledger code covers various Contaminated Sites for which BP Exploration (Alaska) is the responsible party including:

Hazard ID	Site Name
398	BPX Crude Oil Topping Unit South
588	BPX Drill Site Maintenance Pad - Shop Site (ARCO)
880	BPX/ARCO Hangar Disposal Site
1176	BPX Tuboscope, Inc. Lease Tract
2672	BPX PBOC Generator Module (former ARCO)
2686	BPX/AMOCO Foggy Island Bay State #1
3116	BPX Well Pad H Spill
3258	BPX Building U-21
3262	BPX Endicott SM 605 Spill
3263	BPX Well Pad W Spill
3707	BPX Milne Point A Pad
4254	BPX Kuparuk State 7-11-12
4256	BPX Abel State 1
4263	BPX T Pad
4265	BPX Milne Point B Pad
4266	BPX Central Gas Facility Therminol Spill
4320	BPX MCC Old Fuel Dock
4328	BPX North Prudhoe Bay State #1
4335	BPX Vehicle Collision F & G Pad Roads Intersection
4386	BPX North Kuparuk State 26-12-12
4387	BPX Flow Station 1
4548	BPX Flow Station 3 Natural Gas Liquids Release
4551	BPX Drill Site 9 Well 11
4594	BPX South Hangar Pad
4657	BPX Crude Oil Topping Unit North
4056	BPX Red Barn Storage Pad
4259	BPX Lake State 1

#### FY08 Actions:

Cost recoverable activities conducted at these sites in FY08 include the review of work plans, reports, risk assessments/evaluations and analytical data, site visits, and meetings with BPXA and other interested stakeholders. In addition regulatory oversight of these existing contaminated sites, this ledger code is used for cost recovery for projects with contaminated site issues that may not be listed as such on the database such as the review of Temporary Water Use Permits, Facility Upgrade Plans, Contaminated Soil Handling Plans, Contaminated Material Storage Cell Approvals, and Soil Treatment Reports.

FY08 Response Fund Expenditures: \$20,837.00 FY08 Cost Recovery: \$18,197.00

## **FY09 Projected Actions and Expenditure Amounts:**

FY09 activities will be similar to those listed above for FY08

Estimated FY09 Costs: \$24,000.00

Project/Site Name: BP Exploration of AK (BPXA), Well Cellar Investigation

<u>Location</u>: Prudhoe Bay

Project Manager: Tom DeRuyter Tel: (907) 451-2145

<u>Spill Number</u>: 06399921101 <u>Tracking Number</u>: 14163460

### Situation:

In June of 2006 a written complaint was received by the Department of Environmental Conservation that BPXA was operating wells in the Prudhoe Bay oil field that were known to leak oil and that the oil was migrating both over the surface of the gravel pad and subsurface to the adjacent tundra ponds. Although, in this letter there were other complaints against BPXA, it was this issue that fell clearly under the regulations that the Prevention and Emergency Response Program enforces.

## **FY07 Actions:**

In July 2007 ADEC and AOGCC initiated a joint investigation of this complaint. Over 70 wells were inspected to look for leakage and other management issues that were alleged in the complaint. These particular wells were selected for investigation due to waivers issued by BPXA allowing them to operate these wells with known surface casing leaks.

It was discovered that many of the well cellars did contain some oil from leaking surface casings and hydraulic fittings. Some of these well cellars contained oil in quantities that should have been reported to the Department. It was also clear that in some instances BPXA was not following their own internal policies for reporting and cleanup of oil leaks / spills in these well cellars.

BPXA developed a working group to define the problem and institute solutions. This working group has been reporting their progress to the Department.

FY07 Response Fund Expenditures: \$13,038.00 FY07 Cost Recovery: \$11,559.00

### **FY08 Actions:**

No activity in this period.

FY08 Response Fund Expenditures: \$ 0.00 FY08 Cost Recovery: \$ 1,645.00

## FY09 Projected Actions and Expenditure Amounts:

The BPXA working group will continue to refine their well management practices and initiate the identified action items in FY08. This will involve the installation of secondary containment around wells that are known to leak oil, cleanup of the well houses, removal of the contaminated gravel to eliminate subsurface migration and redesign of the hydraulic panels so that they have fewer leaking fittings.

The ADEC Prevention and Emergence Response Program will continue to advise the BPXA working group and oversee the cleanup activities of the contaminated gravel in the well cellars.

Estimated FY08 Costs: \$5,00 0.00.

Project/Site Name: Buckland Tank Farm Diesel Spill

Location:Buckland, AlaskaProject Manager:Wes GhormleyTel: (907) 451-2164Site ID Number:08389909601Ledger Code: 14257460

## **Situation:**

On April 5, 2008 while refueling equipment, the superintendent of Kuskokwim Architect Engineers (KAE) discovered a pool of diesel near the tank farm piping and reported it to the ADEC. The initial reports were that an estimated 1,000 gallons of diesel had been released and that 100 square feet of frozen wetlands had been impacted. KAE employees were instructed to hire an environmental firm to accurately conduct a site assessment and to further delineate the size of the impacted area.

#### **FY08 Actions:**

KAE response contractor Alaska Chadux Corporation and an ADEC representative arrived on site on April 6, 2008. After reviewing fueling records, further site assessment and delineation of the wetlands the amount of fuel released was estimated at 7,750 gallons and the area impacted increased to 5,850 square feet. The cause of the release was determined to be from a split fueling pipe that connected to the pump shed.

KAE hired local village responders to work directly under Alaska Chaduxs supervision. Cleanup crews used heavy equipment and hand tools to segregate clean snow from contaminated snow. Responders removed 306 cubic yards of contaminated snow and 150 cubic yards of clean snow from the impacted area. In addition, they used a 2 inch transfer pump to recover "pockets" of fuel that had accumulated under the ice. Containment berms and a boiler system were constructed in the heavy equipment shop to assist in melting the contaminated snow and to recover the spilled fuel. The melted snow was further cleaned by filtering it through an Absorb-W water treatment system before discharging it into the waste water treatment lagoon.

During the response, which lasted 18 days, a total of 26,950 gallons of melted snow were treated and discharged to the lagoon. In addition, 3,100 gallons of diesel were recovered and will be used in the village for heating purposes and 558 cubic feet of contaminated vegetation were burned in Smart Ash burners. Twelve super sacks of contaminated soil were shipped via Northland Barge to Washington State for disposal. Confirmation sampling confirmed that the cleanup had been successful. Earthen dikes were constructed around the impacted area and sorbent booms were deployed to assist in containing fuel sheens and fuel that may have become mobile in the area during annual spring flooding. During the floods ADEC stayed in daily contact with village responders and they reported that no sheens were visible in the spill area.

FY08 Response Fund Expenditures: \$ 13,496.00 FY08 Cost Recovery: \$ 0.00

## **FY09 Projected Actions and Expenditure Amounts:**

It has been determined that the cleanup had been successful and the spill will be closed in the database but left open for monitoring purposes. For a precaution, the booms will be deployed again during the spring of 2009 during flooding season and ADEC will be in daily contact with village responders.

Estimated FY 09 Costs: None

Project/Site Name: Cannery Creek Hatchery HOTs

<u>Location</u>: Cordova (Prince William Sound), Alaska

Project Manager: N/A Tel: N/A

Site ID Number: 1020 <u>Ledger Code</u>: 14225780

## **Situation:**

Lab analysis of soil samples following removal of 3 residential heating oil USTs in 1990 found that a fuel distribution valve (Tank 2) leaked over a 10-year period and impacted surrounding soils. Lateral extent and depth of contaminant plume are unknown, groundwater estimated at 12 to 14 feet below ground surface was not encountered in the excavation. Estimates of release quantity for the 10 year period range from 300 gallons (moderate, 0.5%) to 15,000 gallons (25%). Final disposition of the tanks and excavated impacted soil is unclear. USTs replaced with two 500 gallon double walled ASTs. Located in the Chugach National Forest.

## **FY08 Actions:**

Soil and groundwater monitoring reports in FY08 showed only one soil and one water sample with detectable concentrations below the cleanup standards. Cleanup was determined to be complete at this site.

FY08 Response Fund Expenditures: \$36,523.00

FY08 Cost Recovery: State Owned - No Cost Recovery

## **FY09 Projected Actions and Expenditure Amounts:**

None.

Estimated FY09 Costs: \$0

Project/Site Name: Caribou Inn Spill
Location: Deadhorse, Alaska
Project Manager: Wes Ghormley
Site ID Number: 08399914401

### Situation:

On May 23, 2008 the management staff of the Caribou Inn discovered that a 2400 gallon above ground storage tank had rolled over and spilled an unknown quantity of what appeared to be used oil onto property owned by Dr. Gaston of Georgia and lands of the State of Alaska. The tank was staged on a large lot behind the Inn and had been moved numerous times around the lot by lease holders of the property. During the spill an extensive investigation into the ownership of the tank was conducted but no owner has been identified. Numerous interviews were conducted, as well as written statements received from lease holders of the lot pertaining to the knowledge of the tank and possible parties involved in moving the tank which may have led to the discharge of its contents. The oil contaminated 43,714 square feet of tundra and a small portion of the gravel pad. The quantity of oil spilled is unknown but the initial estimate of 200-400 gallons appears to be fairly accurate.

Tel: (907) 451-2164

Ledger Code: 14261760

### FY 08 Action:

Initially, two North Slope spill response companies responded to the spill on May 23, 2008 and an ADEC responder from Fairbanks arrived on the scene on May 24, 2008 to investigate the cause of the spill and to provide spill response guidance. One environmental spill response company was hired by the PRP for the duration of the cleanup which, lasted ten days.

Cleanup crews deployed boom, sorbents and used vacuum trucks and super-suckers to remove oil from the tundra and adjacent tundra pools. Aggressive bird hazing tactics were implemented using cannons, balloons and trained wildlife hazers. A total of 185 barrels of oil/water mixture were vacuumed from the tundra and disposed of through British Petroleum Exploration Alaska (BPXA). In addition, 75 cubic yards of oiled gravel were excavated from the gravel pad and disposed of through the grind and inject facilities of BPXA. A total of 409 bags of oily waste were removed and delivered to Colville Inc. in Deadhorse, Alaska and shipped to Spokane, Washington for incineration and will be converted into electricity.

A North Slope laboratory pulled samples for product identification to assist in the investigation of ownership, disposal purposes and to verify cleanup accuracy. The case was turned over to the environmental crimes unit in Fairbanks for investigation but was denied.

FY08 Response Fund Expenditures: \$51,405.00 FY08 Cost Recovery: \$0.00

## **FY09 Projected Actions and Expenditure Amounts:**

During the summer of 2008 ADEC has performed field visits to the site to determine if the spill warrants closure. It has been determined that the cleanup had been successful and the spill will be closed in the database but left open for monitoring purposes. For a precaution, the bird hazing material was left in place until September 2008 but has been recently removed by the environmental firm.

Estimated FY 09 Costs: During routine North Slope rotations field visits will occur and the site will eventually be closed.

Project/Site Name: City of Kobuk Former Fuel Tank Farm

Location:Kobuk, AlaskaProject Manager:Carnahan, JohnTel: (907) 451-2166Site ID Number:4615Ledger Code: 14244360

## Situation:

This is a Reuse/Redevelopment site. The City of Kobuk owns this site and maintained a tank farm prior to the AEA bulk fuel consolidation. Kobuk sought and obtained a Community Development Block Grant (CDBG) from the Department of Commerce, Community and Economic Development (DCCED) to procure a new emergency generator for their community. The site had not been previously assessed, but it was assumed there were historical petroleum impacts that Kobuk wanted to address before reusing the site. In addition to the CDBG, the community also obtained dedicated funds to conduct some cleanup of the site.

## **FY08 Actions:**

A DEC contractor directed and oversaw site characterization and contaminated soil removal using onsite equipment. The intent focused on making the site ready for reuse by the community as a location to house a backup generator. DEC's objective was to maximize the necessary removal of contaminated soil that could impede future use of the site as intended.

Material was removed from the site by the City of Kobuk to an offsite location for future use at the Kobuk landfill. The soil will be used as daily cover for the landfill in the future.

FY08 Response Fund Expenditures: \$31,112.00 FY08 Cost Recovery: \$0.00

## **FY09 Projected Actions and Expenditure Amounts:**

None.

Estimated FY09 Costs: \$0

Project/Site Name: Cook's Corner Tesoro - Sterling

Location:Sterling, AlaskaProject Manager:Horwath, PaulTel: (907) 262-5210 Ext 250Site ID Number:23742Ledger Code: 14951570

### **Situation:**

Contamination of soil and GW by automotive gasoline. This LUST project converted to a State-lead status when the owner refused to comply with State law requiring containment and cleanup response. In May 1989, ADOT&PF notified DEC that soil and GW contamination had been detected at this facility. In June 1989, DEC issued an Notice of Violation/Request for Corrective Action to the owners, asking that they take measures to assess their site and to mitigate any on-going releases. Tank and line tightness testing conducted by the owners in June revealed numerous leaks in the underground fuel line joints and piping connections. Site assessment activities were contracted by ADEC. GW contamination was detected across the Sterling Highway on adjacent property. No other potential sources were identified. Based on this assessment data, the DEC again requested that the owners conduct additional assessment and cleanup work at their site. The owners refused, and in 10/89, the DEC again contracted to perform the required site assessment and cleanup work. The owner / responsible party took the lead when the State Underground Storage Tank Financial Assistance program became available to UST system owners/operators. Substantial assessment and cleanup work has been conducted at this facility over the years. Future work at this site involves maintenance of groundwater monitoring wells and continued long-term groundwater quality monitoring both onsite and offsite. As a result of a legal settlement of environmental liability between the State of Alaska and the potentially responsible parties, the State received a financial settlement in order to tend to the future oversight response costs, and the current and future land owners have been relieved of liability for the historical fuel releases at this site.

## **FY08 Actions:**

Some groundwater monitoring wells that were no longer needed to track groundwater quality were decommissioned. The onsite groundwater treatment system and associated wells and piping were also decommissioned. A conditional closure decision was issued for this project site. Institutional controls were established which serve to notify the public of the presence of residual petroleum contamination at this facility, and required continued long-term groundwater monitoring to ensure groundwater quality continues to improve over time.

FY08 Response Fund Expenditures: \$24,354.00 FY08 Cost Recovery: \$546,966.00\*

#### **FY09 Projected Actions and Expenditure Amounts:**

Inspection of the groundwater monitoring wells by ADEC staff.

Estimated FY09 Costs: \$1,000 (staff time only)

<sup>\*</sup> A legal settlement negotiated by the Alaska Department of Law secured funding to allow for ADEC's continued oversight costs.

Project/Site Name: DeBarr Wal-Mart (Miller Properties)

Location: Anchorage, Alaska

Project Manager:Olson, EileenTel: (907) 269-7527Site ID Number:4321Ledger Code: 14112860

### **Situation:**

The site was contaminated by numerous surface and subsurface spills including petroleum products and solvents associated with use of the property since the 1950s for fueling, maintaining, cleaning, and storing heavy equipment and vehicles associated with a construction company. This database record is a combination of the three sites listed below, with each site comprising 8- to 10-acre parcels with separate MOA tax identification numbers:

M-B Contracting North Yard, Reckey 2002210930601;

M-B Contracting West Yard, Reckey 2002210930602; and

M-B Contracting East Yard, Reckey 2000210926401.

Wal-Mart purchased the three parcels in mid-2005 and entered into a Prospective Purchaser Agreement with ADEC. Following purchase, Wal-Mart re-platted the parcels so that the former sites no longer correspond to tax parcel boundaries. The Contaminated Sites Program combined the three former sites in the database as a single site and has recorded environmental actions by Wal-Mart beginning in July 2005 under the site name "DeBarr Wal-Mart." The record of site activities prior to mid-2005 can be found under the individual site names above.

#### **FY08 Actions:**

Staff reviewed plans and reports for groundwater monitoring and other environmental work conducted according to the PPA, and will continue to do so in FY09.

FY08 Response Fund Expenditures: \$ 14,626.00 FY08 Cost Recovery: \$ 15,005.00

# **FY09 Projected Actions and Expenditure Amounts:**

Staff will continue to review plans according to the PPA.

Estimated FY09 Costs: \$15,000.00

Project/Site Name: Drill Site 16 Flowline Release

Location: Prudhoe Bay, Alaska

Project Manager: Paul Lhotka Tel: (907)451-2175

Site ID Number: 07399928801 <u>Ledger</u>

Code: 14244860

#### Situation:

On October 15<sup>th</sup>, 2008, BPXA reported a release of approximately 1,932 gallons of methanol/water/crude from Drill Site 16 flowline near Flow Station 2 in the Prudhoe Bay Oil Field. Investigation into the incident revealed that workers were using a water/methanol mixture to free ice within the line. Excessive movement, or "slugging" of the flowline caused it to strike the corner of an adjacent horizontal support member and rupture. BPXA made temporary repairs to the line, while spill responders used warm water flushing techniques and vacuum trucks to remove product from the tundra, pond, and adjacent gravel pad. The site was sampled and determined by ADEC to meet the cleanup levels established for that spill site. During August 2008 ADEC personnel had the opportunity to conduct a spill site visit. General observations at the spill site concluded that site was minimally impacted and expected to fully recover. The spill is scheduled for closure, but monitoring.

## **FY08 Actions:**

ADEC dispatched two responders to oversee the cleanup. BPXA made temporary repairs to the line, while contract spill responders used warm water flushing techniques and vacuum trucks to remove product from the tundra, pond, and adjacent gravel pad. The site was sampled and determined by ADEC to meet the cleanup levels established for that spill site. During August 2008 ADEC personnel had the opportunity to conduct a spill site visit. General observations at the spill site concluded that site was minimally impacted and expected to fully recover. The spill is scheduled for closure, but monitoring.

FY08 Response Fund Expenditures: \$18,468.00 FY08 Cost Recovery: \$12,131.00

## FY09 – Projected Actions and Expenditure Amounts:

One additional site visit is expected in July of 2009 to document the site has fully recovered.

Estimated FY09 Costs: \$1,000.00

Project/Site Name: DS-5 Access Road Vac Truck Rollover

Location: Prudhoe Bay
Project Manager: Tom DeRuyter

<u>Project Manager</u>: Tom DeRuyter <u>Tel</u>: (907) 451-2145

<u>Spill Number</u>: 07399909801 <u>Tracking Number</u>: 14164660

### Situation:

On April 8, 2007, a vac truck driver delivering a load of diesel fuel to DS-5 drove off the access road. The truck rolled over causing the release of 6930 gallons of arctic grade diesel fuel. The fuel oil flowed along the toe of the road and out across tundra to an ice covered tundra pond. The ice in the pond was frozen to the bottom but had many cracks which allowed the oil in infiltrate over half of the ponds surface area.

#### **FY07 Actions:**

Response actions included the excavation of the ice from the pond and the contaminated soil at the bottom of the pond and excavation of the contaminated gravel of the road. The oiled tundra was treated by vacuuming up the free standing liquids, packing the tundra with sorbent material and then burning the oiled vegetation. This was followed up by trimming the surface soil to remove the contamination down to cleanup standards. This was done in hopes of leaving some of the living plant root structure in place.

FY07 Response Fund Expenditures: \$15,424.00 FY07 Cost Recovery: \$0.00

## **FY08 Actions:**

No activity in this period.

FY08 Response Fund Expenditures: \$ 0.00 FY08 Cost Recovery: \$17,436.00

### **FY09 Projected Actions and Expenditure Amounts:**

The tundra plants have been severely damaged and restoration activities will be initiated. In cases like this the true extent of the damage to the tundra may not be known for several years when the plant roots have had a chance to gather enough energy to send out shoots. The tundra will be monitored during the summer months and restoration plans developed for future activities.

Estimated FY08 Costs: \$5000.00

Project/Site Name: Eni Rock Flour #2
Location: Project Manager: Tom DeRuyter

Project Manager: Tom DeRuyter <u>Tel</u>: (907) 451-2145

<u>Spill Number</u>: 07399900401 <u>Tracking Number</u>: 14164460

### **Situation:**

On January 4, 2007 at the Eni exploratory site known as Rock Flour #2, drilling mud was dumped in to an ice lined storage cell as part of their drilling activities. The quantity of drilling mud dumped in to the cell in that particular batch had enough mass to retain the needed heat energy to melt out through the side wall of the containment. The breech of the containment wall allowed 3,150 gallons of drilling mud and cuttings to flow out onto the tundra surface.

## **FY07 Actions:**

A response team from Alaska Clean Seas (ACS) and personnel and equipment from the drilling company arrived on site to remove the drilling mud. Extreme cold temperatures hampered the response efforts by freezing most of the drilling mud and forcing site laborers indoors to wait for warmer and less windy conditions.

The initial response actions removed most of the gross contaminate. It was decided to wait until late winter to complete the last part of the cleanup with the expectation that the weather conditions would be more suitable to perform the type of cleanup that would be needed to remove the drilling mud but not injure the tundra. The site was mapped using GPS coordinates so that it could easily be found even though the site would be snow covered.

In March, ACS response teams once again accessed the spill site. The snow cover was removed and much the remaining drilling mud was removed using hand tools. A summer site visit revealed that some of the tundra vegetation still retained a coating of drilling mud. The site was accessed again and a low power drum vac was used to remove the mud coating without damaging the vegetation.

**FY07** Response Fund Expenditures: \$ 12,808.00 **FY07** Cost Recovery: \$ 16,339.00

#### **FY08 Actions:**

Inspection completed and case is closed. No further action necessary.

FY08 Response Fund Expenditures: \$ 1,994.00 FY08 Cost Recovery: \$ 0.00 <u>Project/Site Name</u>: **Eskimo Creek Seep** <u>Location</u>: King Salmon, Alaska

 Project Manager:
 Rich Sundet
 Tel:
 (907) 269 - 7578

 Site ID Number:
 1994250122801
 Ledger Code:
 14875960

### **Situation:**

The Alaska Department of Environmental Conservation (ADEC) was contacted in 1994 regarding a petroleum hydrocarbon seep into Eskimo Creek in the vicinity of Eddie's Fireplace Inn. The source(s) of contamination was unknown but sample analysis indicated a diesel range fuel product. Possible suspect areas included a former heating oil tank buried behind Eddie's Fireplace Inn and possible debris and/or runoff from the King Salmon Airport.

ADEC assumed the lead role in the site investigations at Eddie's Fireplace Inn because the owner had died and his estate was unwilling or unable to do so. The former heating oil tank had previously been decommissioned by the former owner without any sample data. It was suspected as a source and the ADEC investigation identified soil and groundwater contamination in the former tank location. Interim corrective action included the installation of recovery wells to intercept product before it entered the creek. However, soil contamination at (and adjacent to) the seep area continued to cause sheen and product release to the creek.

In November 2001, ADEC's term contractor installed an interception trench and recovery system. The 70 cubic yards of petroleum contaminated soil excavated from the trench was transported off site and stored at the community landfill. In October 2002, 30 cubic yards of contaminated soil was excavated adjacent to Eskimo Creek and transported off site to the landfill. The contaminated soil was thermally treated in 2003 and used as landfill cover material.

### **FY07 Actions:**

DEC continued to perform free product recovery in the interception trench and recovery wells at the site. Groundwater monitoring continued from existing monitor wells and the drinking water well on site.

FY07 Response Fund Expenditures: \$ 15,530.00 FY07 Cost Recovery: \$ 7,317.00

## **FY08 Projected Actions and Expenditure Amounts:**

Continue the operation of the interception trench and free phase product recovery system Sample ground and surface water for water quality conditions, including the public drinking water well on site.

Estimated FY08 Costs: \$30,000.00

<u>Project/Site Name</u>: **Fire Lake Flying Club** Location: Eagle River, Alaska

 Project Manager:
 Rich Sundet
 Tel: (907) 269-7578

 Site ID Number:
 1995210013702
 Ledger Code: 14114360

### **Situation:**

In May 1995, two aviation fuel tanks, piping and dispenser were removed and replaced by a new tank and piping in 1998. Contamination was found along the piping and at the dispensers. The shallow groundwater was found to be contaminated. Four soil/groundwater areas were sampled in 2004 and were found to be contaminated, just to the south of the drinking water well. In June 2006, the responsible party excavated 68 tons of contaminated soil (to the north of the drinking water well) and transported it off site for thermal treatment. Three groundwater monitor wells were installed and contamination in soil and groundwater above site cleanup levels was identified. Groundwater is shallow (4 feet below ground surface) and the remaining contamination is located near the drinking water well. Fire Lake is also within 40 feet of contamination. The drinking water well was sampled in 2005 but did not have detectable levels of contamination.

### **FY07 Actions:**

DEC made a determination that the responsible party was no longer willing (or able) to conduct further assessment and cleanup activities. A DEC term contractor was hired to continue the assessment activities and continue excavating contaminated soil.

FY07 Response Fund Expenditures: \$31,863.00 FY07 Cost Recovery: \$0.00

## FY 08 Actions:

DEC made a determination that the responsible party was no longer willing (or able) to conduct further assessment and cleanup activities. A DEC term contractor was hired to continue the assessment activities, continue excavating contaminated soil, and to monitor the groundwater and drinking water at this site.

FY08 Response Fund Expenditures: \$138,062.00 FY08 Cost Recovery: \$0.00

## **FY09 Projected Actions and Expenditure Amounts:**

Collect groundwater samples from three monitoring wells, and collect a water sample from the on property drinking water well in the fall of 2008 and the spring of 2009. Preparation of a report of the results of the two groundwater monitoring events. Evaluation of remedial options to address the remaining soil and groundwater contamination at the site. Placement of clean fill in the excavation area to bring it up to grade.

Estimated FY 09 Costs: \$20,000

Project/Site Name: Flow Station 2 Oil Transit Line Spill

Location: Prudhoe Bay

Project Manager: Tom DeRuyter Tel: (907) 451-2145

<u>Spill Number</u>: 063989921801 <u>Tracking Number</u>: 14163560

### Situation:

On August 6, 2006 the oil transit line that carries market ready crude oil from the BPXA Flow Station 2 to Skid 50 located at Alyeska Pump Station 1 developed a hole caused by corrosion. The resulting oil spill release 966 gallons of oil to tundra and 7,392 gallons of the oil were collected in fast tanks prior to reaching the tundra surface.

#### **FY07 Actions:**

The area of contaminated tundra was surrounded with shore-seal boom and free standing water and oil was vacuumed up using a vac truck. Sorbent pads and rolls of sorbent material were applied to the tundra surface. This material was removed and the oiled tundra vegetation was burned. The site was then flooded and flushed using warm water containing a 1% soap solution to help loosen and float out the residual oil. The oily water was vacuumed up using a vac truck.

A tundra restoration plan has been developed that includes fertilizing the remaining root stock and monitoring plant growth.

**FY07** Response Fund Expenditures: \$136,904.00 **FY07** Cost Recovery: \$109,283.00

#### **FY08 Actions:**

The tundra suffered heavy damage as a result of the spilled oil. FY08 actions involved oversight of BPXA's Site Restoration Plan and monitoring site recovery.

FY08 Response Fund Expenditures: \$ 4,278.00 FY08 Cost Recovery: \$ 45,237.00

## **FY09 Projected Actions and Expenditure Amounts:**

With much of the tundra on this site damaged from the oil spill the insulation value of that tundra was lost. This has resulted in an increase in the active layer depth and settling of the soil surface creating water impoundment areas in the spill site. New restoration plans will be drafted to address this issue. ADEC will continue in provide review and approval of those plans, oversight of activities and monitoring of the tundra to insure success of the project.

Estimated FY09 Costs: \$5000

Project/Site Name: F/T Westward Grounding

Location:Klawock, AlaskaProject Manager:Scot W. TiernanTel: (907) 465-5378Spill ID Number:08119904801Ledger Code: 14250260

### **Situation:**

In the early morning hours of February 17, 2008 the Fish Tender vessel Westward (Westward) grounded along the shoreline on Prince of Wales Island approximately six miles northwest of Klawock, Alaska. As a result of the grounding the Westward's hull was holed in way of the bow allowing the vessel to take on water and sink. The vessel discharged an unknown quantity of diesel, lubrication and hydraulic oils as a result of the sinking.

The owner of the Westward, Jay Barnett, called the National Response Center to report the sinking and stated there was a potential for a loss of 4,000 gallons of mixed oils being lost from the vessel. The United States Coast Guard reported the sinking of the Westward to the Alaska State Trooper spill response line at 4:06 AM on February 17<sup>th</sup>. The Coast Guard Air Station Sitka, Alaska conducted a first light overflight of the area and found a sheen of oil extending 2.5 miles from the vessel.

## **FY08 Action:**

To address the pollution from the Westward, containment boom and spill response gear were accessed for the Alaska Department of Environmental Conservation spill equipment container in Craig, Alaska. During the course of the spill response that lasted for eight days approximately 4,100 gallons of mixed oil and water were removed from the vessel. The Westward also had a cargo of bait herring on board estimated at between 80 and 120 tons. This cargo was removed from the vessel and disposed of outside of State waters with the assistance of ADEC's Water Quality Program and the U.S Environmental Protection Agency.

The exact cause of the casualty has not been determined though it remains under investigation by the Coast Guard. This case was forwarded to the Departments Environmental Crimes Unit for further investigation.

FY08 Response Fund Expenditures: \$ 13,522.00 FY08 Cost Recovery: \$ 0.00

## **FY09 Projected Actions and Expenditure Amounts:**

No further action or expenses are anticipated by the Prevention and Emergency Response Program

Project/Site Name: F/V Nordic Viking Grounding

Location: Port Gravina, Prince William Sound, Alaska

 Project Manager:
 John W. Engles
 Tel: (907)835-4698

 Site ID Number:
 07229920201
 Ledger Code: 14240160

### **Situation:**

At approximately 10:35 pm on July 21, 2007, the F/V Nordic Viking ran aground on an island in Port Gravina between Olsen and St. Matthew's Bays. The vessel operator reported that the vessel was hard aground and that at least one fuel tank containing approximately 3,500 gallons of marine diesel fuel had been breached and that the vessel was releasing fuel to the water and was taking on water. The engine room was flooded. A Good Samaritan vessel (F/V Seabrook) was on scene and had the crew on-board. The captain of the Seabrook was asked by the Coast Guard to administer drug and alcohol testing since they had kits available on scene. The three crew members were tested and the Master of the Nordic Viking who was driving at the time of the grounding refused to be tested.

The owner of the vessel contracted with Alaska Chadux to respond to the scene and work to contain the spill around the vessel. He also was represented by Hudson Marine as the – Qualified Individual (QI) Eventually, the M/V Alaska Challenger was brought to the scene and all of the rest of the remaining diesel fuel was lightered to tanks on the Challenger. Other than a few bags of oiled wrack (eel grass) and some sorbents from around the vessel no recovery of product occurred from off of the water. It was determined that only the forward fuel tank was breached and the vessel was refloated and brought to a safe anchorage near the island so it could be checked prior to being towed to Seward and taken into dry dock. On Friday, July 27<sup>th</sup> the Nordic Viking was towed to Seward and on Saturday the 28<sup>th</sup> removed from the water in Seward.

## FY08 Action:

The vessel ran aground on July 21 and response activities occurred from July 21 to when the vessel was removed from the water in Seward on July 28.

On January 18, 2008 one ADEC responder from Valdez and one USCG representative made a follow-up SCAT visit to the anadramous stream that had been impacted previously by sheen from the Nordic Viking.

On May 27, 2008 the final signature was obtained on a Civil Compliance Order by Consent. The owners of the Nordic Viking agree to the following required actions:

- 1. Nordic Viking will pay as damages and penalties \$17,500.00 into the ADEC Response Fund.
- 2. Nordic Viking will engage in a Supplemental Environmental Project (SEP) to benefit the marine environment. Nordic Viking will pay \$10,000.00 to the Gulf of Alaska Keeper for use in the organizations marine debris cleanup efforts.
- 3. Co-owner William Jacobson agrees to develop and use a US DOT and/or USCG approved drug and alcohol testing program on sister ships F/V Ruff & Ready, F/V Atlantico, and F/V Excalibur II for a period of one year.
- 4. Co-owner William Prout agrees to develop and use a US DOT and/or USCG approved drug and alcohol testing program on F/V Silver Spray for a period of one year. Prout further agrees to develop and utilize a written drug and alcohol abuse policy for the F/V Silver Spray and to undertake pre-employment drug and alcohol testing for all captains (masters) used on this vessel.

FY08 Response Fund Expenditures: \$ 22,105.00 FY08 Cost Recovery: \$ 42,159.00

## **FY09 Projected Actions and Expenditure amounts:**

No anticipated actions remain in FY09

**Project/Site Name:** Gaffney Road Area-Wide Groundwater Investigation

Location: Fairbanks, Alaska

 Project Manager:
 Ann Farris
 Tel: (907)451-2104

 Site ID Number:
 19973100931001
 Ledger Code: 14622260

## Situation:

The Gaffney Road area in Fairbanks has an area-wide groundwater contamination plume. The contaminants of concern include chlorinated hydrocarbons - primarily tetrachloroethylene (PCE); trichloroethene (TCE) and the dichoroethenes. Since there were no reported spills or releases in the area, DEC initiated a groundwater investigation in 1997. The assessment used passive soil gas (PSG) surveys, groundwater monitoring wells, and sewer line sampling methodologies to define the nature and extent of the contamination.

Two groundwater plumes were identified originating in the Gaffney Road area and extending downgradient, generally north-northwest towards the Chena River. The smaller, eastern plume was approximately 600 feet in length while the western plume was approximately 3000 feet long. It was generally concluded that the distribution of contaminants was associated with the sanitary sewer lines in the area. A major concern was the migration of the groundwater plume(s) towards the Chena River and the possible risk to the community's public drinking water supply.

The groundwater monitoring data from 2000 through 2004 identified two short TCE and PCE plumes east of Cushman Street and one longer PCE plume west of Cushman Street. The contamination had not reached the public water wells but there were a small number of private water wells in the area but they reportedly are not used for drinking water. There were two suspect source areas (former dry cleaning facilities) identified on Gaffney Road and DEC must still pursue site assessment actions at them to determine if they are responsible for the contamination.

The information to date indicates that natural attenuation of the contaminants is occurring and there is a documented decrease in concentrations from the Gaffney Road area toward the public water wells. The highest levels of contamination are in the western plume near Gaffney Road. Recent assessment efforts have focused on soil gas issues and vapor intrusion into buildings and structures in the area.

#### **FY07 Actions:**

The groundwater monitor plan was evaluated resulting in some wells identified for decommission and some new wells were installed. The sampling of existing groundwater monitor wells and soil gas probes have identified areas of concern for possible vapor intrusion. This led to several sample events of buildings in the area for vapor intrusion and indoor air concentrations.

FY07 Response Fund Expenditures: \$161,825.00 FY07 Cost Recovery: \$0.00

## FY 08 Actions:

During FY08, the sewer lines running through the Gaffney Road, Airport Way, Cushman Street area were determined to be a larger source of contamination than previously thought. Direct push drilling techniques were used to better characterize the soil and groundwater contamination along these lines as well as completely delineate the extent of vadoze zone contamination at the Good News Bible and Bookstore. Through this work, a new release was found at a sewer line junction south of Airport Way and additional soil contamination was found on the Park and Sell property and along the sewer lines east of Cushman Street near the Coin King Laundromat. The soil contamination in these areas is the ongoing source of the groundwater plumes and may also be causing vapor intrusion into overlying buildings.

Vapor intrusion was evaluated at 11 buildings north of Airport Way and west of Cushman Street; two buildings had vapors intruding into the building at concentrations exceeding ADEC's acceptable risk level. Six buildings were determined to not have a problem at this time and three buildings need further evaluation. The buildings south of Airport Way and east of Cushman Street need additional investigation.

Annual groundwater monitoring of both the western and eastern plumes was conducted.

FY08 Response Fund Expenditures: \$ 275,348.00 FY08 Cost Recovery: \$ 0.00

# **FY09 Projected Actions and Expenditure Amounts:**

During FY09, remediation options will be evaluated for the soil contamination hot spot at the Good News Bible and Bookstore. Direct push drilling will be used to further delineate the soil contamination by the Coin King Laundromat. Vapor intrusion will be evaluated at eight additional buildings near the newly discovered releases. Annual groundwater monitoring will be completed.

Estimated FY 09 Costs: \$ 223,800

<u>Project/Site Name:</u> GC-2 Oil Transit Line <u>Location:</u> Prudhoe Bay, Alaska <u>Project Manager:</u> Tom DeRuyter

 Project Manager:
 Tom DeRuyter
 Tel: (907)451-2145

 Site ID Number:
 06399906101
 Ledger Code: 14163060

### **Situation:**

On March 2, 2006 a leak was discovered in the oil transit line (OTL) that carried crude oil from BPXA's Gathering Center 2 facility to skid 50 near Alyeska Pump Station 1. The release was determined to be from a hole in the line caused by internal corrosion. The crude oil that leaked from the OTL contaminated approximately two acres of tundra and several hundred feet of shoreline on Q Pad Lake. In response to the release BPXA removed the pooled oil, contaminated snow and contaminated soil. The site was sampled and determined by ADEC to meet the soil cleanup levels established for that spill site.

BPXA developed a site restoration plan that was approved by ADEC that called for the majority of the site to be covered with chunks of soil and tundra mat known as tundra aggregate that was removed as part of a gravel mine site expansion project. The shoreline of the lake was built up with soil, topped with tundra aggregate and stabilized with matting. An irrigation system was installed so that during the summer months the tundra aggregate could be kept moist. This work was completed late winter of 2006.

A smaller area under the pipeline rack was to be vegetated with tundra mat taken from the same gravel mine site expansion as the tundra aggregate in what resembled a sod project to be overseen by the North Slope Borough as an experimental design. This work was not completed until 2007.

## **FY08 Actions:**

During August 2008 ADEC personnel had the opportunity to conduct a spill site visit. The tundra aggregate had undergone two growing seasons and the tundra mat (sod) one year. General observations at the spill site concluded that moss was the predominate species growing on the tundra aggregate. Although many different species could be found, the percent plant cover of the soil surface remains very low. The soil was moist with no standing water providing a good environment for plant growth. The plants had been grazed by both caribou and geese.

The area of tundra mat that had been placed under the pipelines appeared to be in excellent condition. Although the definition between the blocks of tundra that had been transplanted was noticeable the tundra itself was health, intact and growing. The matting along the lake shore used to control erosion was still in place. Erosion was being controlled and the tundra aggregate appeared to be in the same condition as it was on the rest of the spill site.

FY08 Response Fund Expenditures: \$ 10,453.00 FY08 Cost Recovery: \$ 4,007,329.08\*

\*Includes fines & penalties in the amount of \$4M.

## FY09 Projected Actions and Expenditure Amounts:

The Restoration Plan for this site requires BPXA to develop and submit to the Department a report of the restoration activities following the 2009 growing season. In order to complete the report site work will need to be accomplished that identifies the plant species found on-site, the percent of ground cover and the effectiveness of the restoration activates as compared to the performance standards listed in the Restoration Plan.

Estimated FY09 Costs: \$10,000

Project/Site Name: GC-2 Tank 8511 Spill

<u>Location</u>: Prudhoe Bay Project Manager: Tom DeRuyter

Project Manager: Tom DeRuyter Tel: (907) 451-2145

<u>Spill Number</u>: 06399935301 <u>Tracking Number</u>: 14164360

### Situation:

On December 19, 2006 an oil skim tank known as tank 8511 located at the BPXA GC2 facility developed a hole in the bottom of the tank releasing produced water into the secondary containment constructed below the facility. Total volume of the released was 255,278.

## **FY07 Actions:**

The bottom of tank 8511 is has a conical shape that allows solids to settle out of the produced water and be removed through a bottom valve. Several feet above the conical bottom is a pipe-line connection that could be used to empty the tank in the event that the bottom valve became plugged with solids. BPXA used this line to begin draining fluids out of tank 8511. It was known that there would be a thick layer of crude oil floating on the produced water. In order to drain the tank of as much crude oil as possible the oil level was allowed to drain down below the pipe-line and then water was introduced into the tank from the bottom valve to float the oil back above the pipe-line. This gave the oil lay enough residence time at the level of the pipeline to remove as much of the oil as possible before allowing the liquids to continue to drain from the hole in the tank bottom and bottom valve.

Simultaneously with the tank de-inventory process response teams had cleared the sump in the secondary containment of snow and ice and began to remove the crude and produced water with a vac truck. This continued until the tank had been completely emptied of liquids. The secondary containment was then flooded and flushed with warm water to move the remaining crude/produced water in to the sump for collection.

During the initial cleanup process it was discovered that there was a small breech in the secondary containment wall. This area was sand bagged off and liquids were not allowed to accumulate in that area. As a result only about 2 gallons of this spill escaped secondary containment. The wall of the secondary containment was repaired in the summer of 2007.

FY07 Response Fund Expenditures: \$ 13,645.24 FY07 Cost Recovery: \$ 12,161.59

## **FY08 Actions:**

Case closed.

FY08 Response Fund Expenditures: \$ 3,400.00 FY08 Cost Recovery: \$ 5,938.00

# FY09 Projected Actions and Expenditure Amounts:

No further expenditures are planned.

Project/Site Name: GC2 and FS2 Oil Spills and Corrosion Investigation

<u>Location</u>: North Slope, Alaska

<u>Project Manager</u>: Department of Law <u>Tel</u>:

Site ID Number: None <u>Ledger Code</u>: 14223760

### Situation:

The Flow Station 2 oil transit line spill on the North Slope began on August 6, 2006. Approximately 2,281 gallons of crude oil were released to the tundra. The spill was discovered when BPXA was shutting down the line in response to a smart pig operation. The pig data revealed 16 anomalies in 12 locations along this line with corrosion related pipeline wall thinning. For these reasons, BPXA shut down the Greater Prudhoe Bay oilfield, which is the largest oilfield in the United States accounting for approximately 8 percent of the nation's domestic oil production.

The Gathering Center 2 oil transit line release was discovered on March 2, 2006 by BPXA operators. The location of the release was a 34 inch single phase transit line between Gathering Center 2 and Pump Station 1 in the Western Operating Unit of Prudhoe Bay.

After the August 2006 BP Flow Station 2 transit line spills and resulting partial shutdown of the Prudhoe Bay Field, the Department of Law requested an RSA from DEC to fund the investigation of the oil spills and BP's pipeline maintenance and corrosion management practices.

The investigation began during FY07 and is continuing into FY09.

#### FY 08 Actions:

The FY07 RSA was established between the Department of Law and DEC in the amount of \$8,752,970.

FY07 Response Fund Expenditures: \$1,259,416.00 FY07 Cost Recovery: \$0.00

## FY09 Projected Actions and Expenditure Amounts:

An FY09 RSA for the continuing investigation was established in the amount of \$3,413,697.00

Estimated FY09 Costs: \$3,413,697.00

Project/Site Name: Huslia Huntington School ASTs

<u>Location</u>: Huslia, Alaska Project Manager: Carnahan, John

Project Manager:Carnahan, JohnTel: (907) 451-2166Site ID Number:23Ledger Code: 14228380

## **Situation:**

Past complaints from adjacent property owners implied possible migration of petroleum contamination that could be impacting school operations. Contaminated soil was found along 75 feet of water main to a depth of 3 feet, at a distance of 50 feet from the above-ground storage tanks, confirming the concern. The drinking water well is located ~100 feet away from the area, yet there is no indication of contamination at the water supply.

A site characterization was initiated at the Huslia Huntington School grounds in June 2007. Extensive soil contamination was encountered throughout the school grounds, associated with the former tank farm and piping system. Strong odors were noted by the contractor and the school employees during sampling activities. Exposure from vapor intrusion was identified as an immediate concern, as was exposure through direct contact by students who crossed contaminated soil at the school yard.

## **FY08 Actions:**

The site investigation was completed during the field season in calendar year 2007, targeting the tank farm and five abandoned heating oil tanks previously used for heating the school buildings. Soil-gas, water and soil samples were collected within the abandoned tank farm enclosure, near the abandoned tanks, and around the perimeter of the school grounds. An estimated 2,500 square feet of ground was identified as contaminated to a depth of at least 15 feet.

Due to the concern over the high potential that children and employees in the Huslia school buildings may be currently exposed to vapors above an acceptable risk level, the consultant was directed to collect air samples to assess the potential for vapor intrusion into the school buildings. As such, a subsequent vapor intrusion study was conducted at the high school, elementary school, vocational education building, and one of the housing buildings. Costs were associated with completing the previous site characterization study, and initiating a vapor intrusion investigation.

FY08 Response Fund Expenditures: \$63,702.00

FY08 Cost Recovery: \$ 0.00

### **FY09 Projected Actions and Expenditure Amounts:**

None.

Estimated FY09 Costs: \$0

Project/Site Name: Iniakuk River (Bettles Abandoned Drums)

Location: Ernie Lake above the headwaters of the Iniakuk River

Project Manager: Walt Sandel/Ed Meggert Tel: 451-2124

<u>Spill Number</u>: 04309928901 <u>Tracking Number</u>: 14220880

## Situation:

In the summer of 2004 National Park Service (NPS) personnel located and investigated a site containing 28 55 gallon drums, 26 of which were full. The estimated amount of fuel was 1500 gallons. Subsequent investigation indicated that these drums were on state land and ADEC was not able to indentify the owner of the drums. Since NPS had personnel and equipment in the area and expertise in drum removal, ADEC executed a Memorandum of Agreement (MOA) with NPS for removal of these drums the following year. In 2005 there were numerous fires in that area making the operation hazardous so the actual removal and disposal did not take place until 2006.

# FY07 Actions:

As per MOA signed with NPS. Drums were removed and disposed of.

FY07 Response Fund Expenditures: \$70,815.00 FY07 Cost Recovery: \$0.00

## **FY08 Actions:**

No activity in this period.

FY08 Response Fund Expenditures: \$ 0.00 FY08 Cost Recovery: \$ 0.00

## **FY09 Projected Actions and Expenditure Amounts:**

Continue the removal action.

Estimated FY09 Costs: \$\$

Project/Site Name: Kaltag School Oil Seep

Location:Kaltag, AlaskaProject Manager:Farris, AnnTel: (907) 451-2752Site ID Number:289Ledger Code: 14937680

### **Situation:**

Residents of Kaltag informed ADEC in 1991 that oil seeps were appearing every spring at the Kaltag School. Probable sources include the Alaska Village Electric Cooperative and Yukon Kuskokwim School District tank farms, which occupy the same gravel pad south of the Kaltag School. A historical tank farm serving the Kaltag school (located immediately east of the current tank farms) is also a suspected source. There is a history of fuel oil spills beginning in 1985. Outdated equipment and poor fuel transfer procedures also contributed to chronic leaks and spills from overfills. Site characterization in 1998 and 2000 show heavy soil staining at all three tank farm locations, and that DRO and benzene are the primary contaminants of concern. The suprapermafrost groundwater underneath the school has been impacted, and the contamination has migrated via this pathway underneath the school, along the ditches of the school road, and onto the neighboring Semaken property. General groundwater flow is to the north, parallel to the Yukon River.

In 1998 a DEC contractor performed site characterization and installed as an interim corrective action a roadway seepage control measure and a product recovery trench. Soil samples showed DRO present up to 67,300 mg/kg, GRO up to 1,330 mg/kg, and BTEX above ADEC cleanup levels. Groundwater analysis showed benzene contamination well above ADEC cleanup levels. Soil data for benzene was not conclusive, as the PQL was above ADEC cleanup levels for all samples.

The seepage filtration system (SFS) was to intercept water flow at the site's northern boundary, and to treat and dispose of collected seep water; however, low levels of groundwater have limited the effectiveness of the system. Groundwater monitoring has also been limited by low groundwater levels, and by traffic damage to wellpoints. No assessment of vapor intrusion has been done. School is located on state land. Also see file 850.02.002 and 850.02.003. Name of tank farm was Alaska Village Electrical Coop in 1989. Known spills at site: 200 gallons heating oil (1989), report of oil saturated ground at the tank farm (1987), unknown amount of fuel spilled near school (1986), overfilled diesel tanks next to school (1985).

## **FY08 Actions:**

The seepage filtration system was evaluated for current operational status and determined to no longer be functional. Soil characterization on the former tank farm pad and other areas was completed to fill in data gaps and completely delineate the petroleum-impacted soils. Vapor intrusion was evaluated at the school building.

FY08 Response Fund Expenditures: \$22,779.00

FY08 Cost Recovery: State Owned - No Cost Recovery

#### **FY09 Projected Actions and Expenditure Amounts:**

None.

**Project/Site Name:** Kipnuk Ruptured Fuel Line

Location: Kipnuk, Alaska Project Manager: Eric Henry

Site ID Number: 06279918601 Tracking Number: 14208560

### Situation:

On July 5, 2006, the Kugkaktlik Ltd. Native Corporation for the community of Kipnuk reported to ADEC a diesel fuel spill of approximately 7000 gallons. When ADEC and USCG response staff arrived at the spill site they determined that the discharge was from a ruptured flex hose and had impacted approximately 20,000 square feet of wetlands in the immediate area of the release. At the time of the initial report an unknown amount of fuel entered a small unnamed creek, which flowed into the Kugkaktlik River.

Tel: (907) 269-7542

## **FY07 Actions:**

The small unnamed creek was boomed off and started recovery released fuel to prevent further fuel migration into the river. Additional response resources were requested from the ADEC Bethel Response Container in order to continue with the cleanup response in the wetlands and in the Kugkaktlik River.

The assessment of local response personnel qualifications indicated that no one in the community or at the fuel storage facility had a current Hazardous Waste Operations & Emergency Response (HAZWOPER) certificate. ADEC and the USCG coordinated an on site HAZWOPER refresher to meet the 29 CFR 1910.120 requirements. At the end of the training the USCG and ADEC staff was able to qualify 20 local personnel to perform limited response activities.

Local responders continued on with the spill cleanup after ADEC responders departed on July 9, 2006. Upon further investigation it was determined that up to 3,500 to 4,000 gallons may have entered the Kugkaktlik River. No impacts to wildlife or other resources were reported or observed during the spill or cleanup. Additional information and photographs of the Kipnuk response can be found on the ADEC web page at: http://www.dec.state.ak.us/spar/perp/response/sum fy07/060705201/060705201 index.htm

FY07 Response Fund Expenditures: \$12,814.00 FY07 Cost Recovery: \$ 13, 242.00

## **FY08 Projected Actions and Expenditure Amounts:**

None

Project/Site Name: Kotlik -Former BIA School Playground

<u>Location</u>: Kotlik, Alaska Project Manager: Carnahan, John

Project Manager:Carnahan, JohnTel: (907) 451-2166Site ID Number:NALedger Code: 14244660

### **Situation:**

This is a Reuse/Redevelopment site. The community expressed concern about a former tank farm that may have leaked and caused the spread of contamination onto this property. The facility was also a location where residents were given tuberculosis vaccinations, and it was reported that used vaccination needles were buried on the property. The community was concerned that the site could be contaminated by petroleum hydrocarbons associated with the former tank farm activities. Additional concern is placed on the physical and bio-hazard presented by discarded syringes that were reportedly buried on the property. This same area was previously used as a children's playground when it was covered with plywood for a basketball court. DEC was sought to complete a historical review of the use of the site, and conduct limited testing to determine if the site is appropriate for reuse by the community.

## **FY08 Actions:**

DEC's consultant completed a modified Phase I Environmental Site Assessment that included interviews, historic review, and a site characterization that included sampling and testing, in order to identify circumstances and events suspected of causing environmental concerns at the property. Upon completion of the field effort, the consultant prepared a final report that summarized their findings and made a recommendation for reuse of the site by the community. There was no evidence of burial of any waste materials on the site, and the petroleum impacts were limited in extent, enabling reuse of the site as proposed.

FY08 Response Fund Expenditures: \$16,187.00

FY08 Cost Recovery: State Owned - No Cost Recovery

## **FY09 Projected Actions and Expenditure Amounts:**

None

Estimated FY09 Costs: \$0

Project/Site Name: Kuparuk 2U-2W Crude Common Line Spill

Location: Kuparuk, Alaska

 Project Manager:
 John Ebel
 Tel: (907)451-2102

 Site File Number:
 07399935001
 Ledger Code: 14247160

## **Situation:**

The 24-inch diameter produced oil line that connects Drill Sites 2W and 2U to Drill Site 2V, known as the 2WU Produced Oil line, leaked in the early morning on December 16, 2007, spilling approximately 102 barrels of oil and produced water onto the tundra. The failure was determined to be a 6-inch long rupture through the pipe wall, due to corrosion under insulation, at the 9 o'clock position on the pipe.

The crude oil misted on approximately 350,223 square foot (sq. ft.) of frozen lake surface; 183,824 sq. ft. of snow covered tundra; and released "heavy" contamination to approximately 7,405 sq. ft. of snow covered tundra. In response to the release ConocoPhillips (CPAI) removed the misted oil from the lake and tundra plumes and the pooled oil and contaminated snow beneath the flow-lines. The heavily oiled area was divided into six treatment cells, which were flooded with water to float and recover remaining oil, and reduce the salinity concentration from the produced water.

After the contaminated snow was removed from the tundra and lake plume, and the flood tactic executed in the "heavily" oiled site beneath vertical support member #157 (VSM), analytical samples were collected to assess the concentration of petroleum hydrocarbons remaining in the soil, snow, and lake ice. Analytical tests were performed in the treatment cells to assess the salinity remaining from the produced water which may affect redevelopment of tundra vegetation. The analytical results support a favorable cleanup performance as determined by ADEC cleanup regulations.

Passive wildlife hazing and an exclusion fence surrounded the treatment cell area during the 2008 growing season. CPAI will develop a site restoration plan after the first growing season to assess specific treatment strategies and tactics for tundra reestablishment during the next five years.

### **FY08 Actions:**

ADEC personnel conducted site visits to the spill area throughout the growing season. Alaska Clean Seas (ACS) and Alaska Biological Research (ABR) monitored the site throughout the season. The site was generally saturated; tundra reestablishment was inconsequential and limited to non-vascular species. In September 2008, CPAI submitted the final Physical Cause Analysis Report for the corrosion investigation.

FY08 Response Fund Expenditures: \$87,545.00 FY08 Cost Recovery: \$84,915.00

## FY09 Projected Actions and Expenditure Amounts:

ADEC anticipates a Restoration Plan for this site and another iteration of analytical samples collected from the treatment cells.

Estimated FY09 Costs: \$15,000.00

Project/Site Name: Kwigillingok Former BIA School

<u>Location</u>: Kwigillingok, Alaska

Project Manager: John Carnahan Tel: (907) 451-2166

<u>Site ID Number</u>: 2002250135101 <u>Tracking Number</u>: 14221480

#### Situation:

In 2001 DEC's AST program completed a limited assessment of several former tank farm locations in Kwigillingok, including the *old Bureau of Indian Affairs* (BIA) *School site*, which has four abandoned fuel tanks and associated piping remaining on the property. Elevated concentrations of both gasoline and diesel were identified and presumed to be impacting the river. Petroleum sheen was observed on surface water across the site, and the Kwigillingok River is about 130 meters east of the property. Due to elimination of funding to conduct tank farm assessments of this nature, no further action occurred.

In the spring of 2006, the Indian General Assistance Program (IGAP) environmental coordinator for Kwigillingok requested an assessment of the old BIA school property through DEC's Brownfield Assessment program. The community would like to take ownership of the currently blighted and contaminated site, which is of no current use to the state, and reuse the site for processing subsistence foods. Following a ranking and prioritization process, this site was selected for a site characterization assessment. State concerns are that the old school buildings contain asbestos and lead paint and are an attractive nuisance that could lead to vandalism and arson, as has occurred in other communities, causing significantly more environmental impact. There is also known fuel-contaminated soil that could be contaminating the river.

#### **FY07 Actions:**

In the spring of 2007 a DEC brownfield assessment was conducted by a DEC term contractor. The term contractor delineated the extent of petroleum impacts across the site, collected samples, and documented overall site conditions. Their findings indicate movement of petroleum in surface water and potentially through the subsurface to the Kwigillingok River, as well as extensive areas of petroleum-contaminated soil and tundra. Groundwater is near the surface, but is not used as a source of drinking water. A follow-up visit is planned by DEC response staff, and additional assessment to evaluate appropriate remedial actions is pending.

FY07 Response Fund Expenditures: \$35,452.00

FY07 Cost Recovery: State Owned - No Cost Recovery

#### **FY08 Actions:**

Consultant participated in a stakeholder and planning session with various parties via teleconference. Consultant then developed and implemented a dynamic site characterization work plan strategy and real time field screening processes to complete a site characterization. Consultant prepared a report that meets the requirements of 18 AAC 75.335(c) and provided recommendations for corrective action. Costs incurred in FY08 were for the contractor to complete the final report for the field effort carried out in FY07.

FY08 Response Fund Expenditures: \$13,101.00 FY08 Cost Recovery: \$0.00

# **FY09 Projected Actions and Expenditure Amounts:**

None.

FY09 Estimated Costs: \$ 0.00

Project/Site Name: M & M Enterprises – Wyoming Drive

Location: Anchorage, Alaska

 Project Manager:
 Rich Sundet
 Tel:
 (907) 269 - 7578

 Site ID Number:
 1987210912701
 Ledger Code:
 14670960

#### Situation:

M&M Enterprises processed scrap metal and automobile batteries at the above referenced property. The facility is located in a residential neighborhood in Anchorage and was originally investigated based on a complaints regarding the discharge of waste at the property. The site was first investigated in 1991 and elevated concentrations of metals and petroleum were detected. Efforts were made to have the property owner and/or their estate conduct further investigations but it was not until 2000 that DEC assumed the lead role in the investigation.

A site investigation in 2004 identified elevated levels of metals: lead at 84,000 milligrams per kilogram (mg/kg), arsenic at 78 mg/kg, total chromium at 32.1 mg/kg, and mercury at 10.29 mg/kg. In addition, total petroleum hydrocarbons (TPH) were detected at 24,800 mg/kg. Concentrations of mercury, cadmium, lead and total chromium in groundwater were found to exceed drinking water levels.

Additional investigation work determined that the majority of contaminated soil would be classified as hazardous waste according to federal Resource Conservation & Recovery Act (RCRA) regulations. Further sampling efforts identified lead at 92,000 mg/kg in surface soils above the health risk based levels for ingestion and inhalation. The site assessment data was used to conduct a feasibility study and several remedial options were considered on how best to mitigate any human health or environmental risk there. The study recommended excavation of the surface soils to two feet in depth to be replaced by clean surface material and installation of a fence.

#### **FY07 Actions:**

DEC further characterized the site where chlorinated solvents had been previously detected prior to the 2005 interim removal. It was suspected that those soils were removed in 2005 but sampling was not done at that time for those compounds. DEC also characterized surface soils in an area that was not subject to the interim removal in 2005. Findings from the investigation confirmed that the soil that contained the chlorinated compounds had been removed during 2005 to below risk levels, but that the other investigated area showed lead levels in the surface above applicable residential cleanup levels. Based upon the elevated surface lead samples, DEC subsequently capped that area with asphalt. DEC also coordinated with the Department of Law in the development of a Prospective Purchaser Agreement (PPA) so that the property could be sold and reused.

FY07 Response Fund Expenditures: \$ 21,734.00 FY07 Settlement: \$200,000.00

# FY 08 Actions:

DEC further characterized the site where chlorinated solvents had been previously detected prior to the 2005 interim removal. It was suspected that those soils were removed in 2005 but sampling was not done at that time for those compounds. DEC also characterized surface soils in an area that was not subject to the interim removal in 2005. Findings from the investigation confirmed that the soil that contained the chlorinated compounds had been removed during 2005 to below risk levels, but that the other investigated area showed lead levels in the surface above applicable residential cleanup levels. Based upon the elevated surface lead samples, DEC subsequently capped that area with asphalt. DEC also coordinated with the Department of Law in the development of a Prospective Purchaser Agreement (PPA) so that the property could be sold and reused.

FY08 Response Fund Expenditures: \$ 28,862.00 FY08 Cost Recovery: \$ 309,559.00\*

<sup>\*</sup>Include fine & settlement.

FY09 Projected Actions and Expenditure Amounts:

DEC will continue to work with the property owner to address surface drainage issues that he has raised as due to the asphalt capping project. DEC is evaluating methods to modify the existing asphalt cap and expects to modify the cap in FY09.

Estimated FY 09 Costs: \$65,900.00 Project/Site Name: M/V Cougar Ace
Location: Unalaska, Alaska
Project Manager: Lohn Brown

Project Manager: John Brown Tel: (907) 269-7688

<u>Site ID Number</u>: 06259920501 <u>Tracking Number</u>: 14212360

### Situation:

On July 23, 2006, the M/V Cougar Ace, a 654-foot car carrier home ported in Singapore, contacted the U.S. Coast Guard and reported that their vessel was listing at 80 degrees and taking on water. The Alaska Air National Guard and Coast Guard aircraft crews rescued 23 crewmembers on July 24, 2006. The Cougar Ace master estimated that the vessel had approximately 142,184 gallons of intermediate fuel oil 380 (IFO 380) and 34,182 gallons marine diesel oil was on board. In addition, the vessel was carrying 4,813 motor vehicles as cargo.

# **FY07 Actions:**

On July 31, 2006, the tug Emma Foss took the Cougar Ace in tow in a Northeast direction toward the tug Sea Victory which was in route from Seattle Washington to assist. On Aug 2, 2006 the Unified Command gave permission for the tug Sea Victory to take the Cougar Ace in tow and proceed toward Dutch Harbor with the intent of having the Cougar Ace dewatered by the time it made it to Dutch Harbor. In preparation of the transit to Dutch Harbor the Unified Command staff developed a Safe Port of Refuge plan, providing locations along the route to Dutch Harbor in an attempt to get salvage equipment aboard the Cougar Ace in an attempt to dewater the vessel. Vessels that assisted with the escort included the USCG cutters Morgenthau and Sycamore, M/V's Makushin Bay and Redeemer, and tugs Emma Foss and Gladiator. After multiple near-miss events, where both personnel and equipment were put at extreme risk, a decision was made to tow the Cougar Ace into Dutch Harbor, were safe refuge from the weather could be obtained.

On August 8, 2006 the attending tugs assisted in securing the Cougar Ace to two Icicle Seafood mooring buoys in Wide Bay. On August 31, 2006 all the dewatering was completed and the Coast Guard satisfactorily completed the final inspection for the Cougar Ace. The Cougar Ace was towed to Portland, Oregon by the tug Sea Victory in escort by the tug Gladiator. A four person crew was kept on board the Cougar Ace to keep watch around the ship, check the towing arrangement, and maintain the emergency generator. Additional information and photographs of the Cougar Ace response can be found on the ADEC web page at: http://www.dec.state.ak.us/spar/perp/response/sum fy07/060728201/060728201 index.htm

FY07 Response Fund Expenditures: \$21,074.00 FY07 Cost Recovery: \$26,069.00

# FY08 Projected Actions and Expenditure Amounts:

No further action required.

<u>Project/Site Name</u>: **Manley Hot Springs Gravel Pit** <u>Location</u>: Manley Hot Springs, Alaska

 Project Manager:
 Jim Frechione
 Tel: (907) 451-5175

 Site ID Number:
 1986310911501
 Ledger Code: 14982860

#### Situation:

The gravel pit has been used by the ADOTPF as a material source since before statehood. There were drums of herbicides stored there that ultimately leaked or spilled resulting in soil contamination (dioxin). An interim cleanup occurred in 1989 when 13 drums of contaminated soil and the original 3 drums of herbicides were transported off site for disposal in 1990. The spill area was fenced and signs were posted to prevent access.

#### **FY07 Actions:**

ADEC hired a term contractor to assess the current status of the site and provide any recommendations on future actions.

FY07 Response Fund Expenditures: \$85,323.00

FY07 Cost Recovery: State Owned – No Cost Recovery

# FY08 Actions:

No activity in this period.

FY08 Response Fund Expenditures: \$ 0.00

FY08 Cost Recovery: State Owned – No Cost Recovery

# **FY09 Projected Actions and Expenditure Amounts:**

Possible remedial measures include: address soil contamination on site or possible off site transport and disposal at an approved facility.

Estimated FY09 Costs: \$\$

Project/Site Name: MarkAir – King Salmon
Location: King Salmon, Alaska

Project Manager:O'Connell, BillTel: (907) 269-3057Site ID Number:1879Ledger Code: 14803580

#### **Situation:**

Groundwater in the area of the airport terminal has been impacted by leaking aboveground and underground fuel storage tanks as well as poor fuel handling and transfer practices. The resulting groundwater contamination is suspected of impacting a nearby potable water well and free product remains on the surface of the groundwater. Additional site characterization in 2007 did not fully delineate the extent of contaminated groundwater and free product recovery begun in 2007 continues into 2008. ADOT&PF is in the process of re-aligning the road in front of the terminal building potentially impacting existing monitoring wells, so additional site characterization will not be conducted until the project is complete

#### **FY08 Actions:**

Activities conducted in FY 08 included the installation and sampling of additional groundwater monitoring wells to delineate the extent of contamination, free product recovery and handling, and the sampling of potentially impacted drinking water wells.

FY08 Response Fund Expenditures: \$70,175.00

FY08 Cost Recovery: State Lead/Owned – No Cost Recovery

# **FY09 Projected Actions and Expenditure Amounts:**

ADOT&PF is currently conducting a road and runway realignment project that could significantly impact the project area. At a minimum, groundwater sampling and free product recovery will continue, however if the road project destroys exiting monitoring wells, they will need to be replaced.

Estimated FY09 Costs: \$17,100.00

Project/Site Name: North Delta Tank Farm – End of the Alaska Highway Arch

<u>Location</u>: Delta Junction, Alaska

Project Manager: John Carnahan Tel: (907) 451-2166

<u>Site ID Number</u>: 199233X117801 <u>Tracking Number</u>: 14811880

#### Situation:

The Former North Delta Tank Farm site was part of the Fort Greely Fuel Distribution System and was operated by the U.S. Army between 1954 and 1987. The site contained above-ground fuel tanks, a fuel pump station, and truck fill stands. The site is known to have had petroleum-hydrocarbon spills. Immediately adjoining the site is the Delta Junction Visitior Center owned by the city and operated by the Delta Junction Chamber of Commerce. The site is currently underutilized and one desired reuse project for the site is the "End of the Alaska Highway Arch."

The Army conducted limited cleanup at the site, but not to the satisfaction of the state or the city. The site is currently owned by the State of Alaska, Department of Natural Resources, which is interested in conveying the property to the city once the environmental problems can be resolved.

In the spring of 2006, the City of Delta Junction applied for an environmental site assessment through DEC's Brownfield Assessment (DBA) program. Because of the state interest in the site and its strong economic redevelopment potential, DEC completed the brownfield assessment.

#### **FY07 Actions:**

In November of 2006, the DEC term contractor completed an assessment that identified limited remaining soil that would likely impact the future use of the site as intended by the community. Contractor collected samples from the walls of the previous excavation completed by the Army, and found remaining diesel-contaminated soil. Plans were made for excavating the remaining contaminated soil and transporting it to Fort Greely for treatment.

FY07 Response Fund Expenditures: \$ 67,264.00

FY07 Cost Recovery: State Owned – No Cost Recovery

#### **FY08 Actions:**

After completing the final reporting on the most recent assessment work, a consultant developed the workplan for onsite delineation and excavation of approximately 800 cubic yards of contaminated soil and transport to Fort Greely for remediation. Contractor then arranged for transporting backfill to make the land ready for limited continued use by the community as a farmer's market. Contractor completed documentation of the activities and provided recommendation for future assessment of groundwater.

FY08 Response Fund Expenditures: \$ 69,976.38

FY08 Cost Recovery: State owned - No Cost Recovery

# **FY09 Projected Actions and Expenditure Amounts:**

The Contaminated Sites Program Federal Facilities section is working with Fort Greely to include funding to conduct a groundwater investigation at this site in the Fort Greely cleanup work plan in FY09.

FY09 Estimated Costs: \$ 0.00

Project/Site Name: Noves Slough Location: Fairbanks, Alaska

Project Manager: Sonja Benson

Site ID Number: N/A Tracking Number: 14231580

Tel: (907) 451-2156

#### **Situation:**

Noyes Slough has been the subject of much discussion and various environmental projects in Fairbanks for several decades. Over the years DEC has received numerous complaints related to the slough, most notably involving illegal dumping of debris, raw sewage, and snow piles. Several known contaminated sites with associated solvent- and fuel-contaminated groundwater plumes are either adjacent to or near the slough, especially on its eastern end. Results of several historical surface-water and sediment sampling efforts have indicated that the slough itself may have some solvent, fuel, and heavy-metals contamination. Grassroots organizations, including the Noves Slough Action Committee, which later was reorganized into the Tanana Valley Watershed Association (TVWA), the Fairbanks Paddlers Association, and local elementary school students, have conducted clean-up days and educational programs along the slough. Dredging of the slough has occurred in the past as well, but so far none of the various efforts have been successful in establishing Noves Slough as a sustainable, freely flowing, and unpolluted water body.

In the summer of 2006, the TVWA applied to the U.S. Environmental Protection Agency (EPA), with DEC assistance, for a Targeted Brownfield Assessment (TBA) of Noyes Slough. This TBA, which EPA awarded to the TVWA in January of 2007, is part of TVWA's efforts to revitalize the slough by creating a canoe trail as a new community asset. In May of 2007 a Triad systematic planning meeting for the TBA was held in Fairbanks, facilitated by EPA and U.S. Army Corps of Engineers (USACE) staff. In support of this Triad meeting and the TBA, DEC initiated a project to develop a summary report and GIS map of environmental information on Noyes Slough. The bulk of information in this report comes from DEC file and complaint log reviews and historical aerial photographs of the area.

#### **FY07 Actions:**

In the spring and early summer of 2007 a DEC term contractor reviewed DEC files and complaint logs, interviewed knowledgeable persons, and obtained historical aerial photographs of the area surrounding Noves Slough. A GIS map was generated of DEC interests, including contaminated sites and potential contamination sources. This information was used in the Triad planning meeting, and will, once revised and completed, form the basis for developing a sampling plan for the TBA that is planned for next year.

FY07 Response Fund Expenditures: \$ 20,257.00 FY07 Cost Recovery: \$ 0.00

#### **FY08 Actions:**

In the spring and early summer of 2007 a DEC term contractor reviewed DEC files and complaint logs. interviewed knowledgeable persons, and obtained historical aerial photographs of the area surrounding Noves Slough. A GIS map was generated of DEC interests, including contaminated sites and potential contamination sources. This information was used in the Triad planning meeting, and will, once revised and completed, form the basis for developing a sampling plan for the TBA that is planned for next year.

FY08 Response Fund Expenditures: \$ 16,914.00 FY08 Cost Recovery: \$ 0.00

#### **FY09 Projected Actions and Expenditure Amounts:**

None

Estimated FY09 Costs: \$ 0.00

Project/Site Name: Old Palmer Laboratory

Location:Palmer, AlaskaProject Manager:Jim FrechioneTel: (907) 451-5175Site ID Number:Ledger Code: 14224590

#### **Situation:**

The former DEC lab in Palmer was no longer needed as a result of the new lab constructed in Anchorage. In order to address the close out of the lease agreement for the former lab property, the facility had to be assessed for hazardous substance contamination in the building. A term contractor was hired to assess and remediate any hazardous substance contamination at the site.

# **FY07 Actions:**

ADEC hired a term contractor to assess the current status of the site and provide any recommendations on future actions.

FY07 Response Fund Expenditures: \$131,730.00

FY07 Cost Recovery: State Owned - No Cost Recovery

# **FY08 Projected Actions and Expenditure Amounts:**

No further action required at this site

Estimated FY08 Costs: \$0

Project/Site Name: Old Village Store – Mountain Village

Location: Mountain Village, Alaska

Project Manager:Carnahan, JohnTel: (907) 451-2166Site ID Number:4156Ledger Code: 14244560

#### Situation:

In 2005, EPA contractors conducted a Targeted Brownfield Assessment of the referenced facility. The tribe is interested in redeveloping this location for mixed-use commercial project. Part of that redevelopment involves assessment and remediation of known and suspected petroleum and chemical releases. Unfortunately, EPA did not complete the interior assessment and was not able to remove waste chemical containers, or sample beneath the structure.

The community requires direction on how best to manage hazardous materials abandoned in the building in order to prevent additional releases resulting from improper storage. There is also a high degree of concern that the structure provides an attractive nuisance and that it is prone to vandalism and possibly fire, which would result in additional releases of hazardous substances to the environment.

#### **FY08 Actions:**

DEC contractors completed an inventory of chemicals improperly stored in the abandoned store, and conducted sampling around the structure to provide evidence of potential releases associated with chemical storage. The consultant provided guided direction to the tribe to remove and relocate chemicals to better prevent a future release. Final reporting provided direct steps to ensure the safe and proper demolition of the building in order to complete cleanup associated with adjacent tanks, asbestos, and lead paint.

FY08 Response Fund Expenditures: \$14,978.00

FY08 Cost Recovery: State Owned - No Cost Recovery

#### **FY09 Projected Actions and Expenditure Amounts:**

None

Estimated FY09 Costs: \$0.00

Project/Site Name: Port Heiden Former Tank Farm

Location:Port Heiden, AlaskaProject Manager:Carnahan, JohnTel: (907) 451-2166Site ID Number:N/A (reuse/redevelopment)Ledger Code: 14244760

#### **Situation:**

The site is known to be the bulk fuel storage area for the past 20 years. Two 250,000-gallon tanks were once located in the old village of Meshik, but were moved to their current location. The tanks were decommissioned when a new bulk fuel tank farm was completed in 2002. The tanks are situated on the same pad area as the new tank farm. The Meshik Seafood Co-op has plans to redevelop the tanks into shop like storage buildings and utilize them during the off season months to do boat repairs and store boat equipment. However, the tanks are currently situated within a bermed and reportedly lined containment area. It is not clear if the site is actually lined, and if so, whether it was ever breached. The community requires that area surrounding the tanks be assessed to determine the petroleum contaminant concentrations, and delineate the volume of soil that may require management in order to make the tanks readily accessible for use as shop facilities, after they are retrofitted. It is anticipated that much of the soil within the berm may need to be removed as contaminated or relocated in order to create access

#### **FY08 Actions:**

A Phase I Environmental Site Assessment was conducted in compliance with ASTM E1527-05 at the site and a work plan was developed. Field visits were conducted to determine the potential risk of exposure for future use. Upon completion of the field effort, the consultant prepared a final report that summarized their findings and made a recommendation for reuse of the site by the community. Based on the findings of the report, the community is moving forward with plans for reuse of the site.

FY08 Response Fund Expenditures: \$42,028.00

FY08 Cost Recovery: State owned - No Cost Recovery

#### **FY09 Projected Actions and Expenditure Amounts:**

None.

Estimated FY09 Costs: \$ 0

roject/Site Name: Red Dog Mine Fugitive Dust Project

Location: Near Kivalina, Alaska

 Project Manager:
 Rich Sundet
 Tel:
 (907) 269 - 7578

 Site ID Number:
 1991320926601
 Tracking Number:
 14864860

#### Situation:

Red Dog Mine is located about 20 miles south of Kivalina and is one of the world's largest zinc and lead mines. The port and mine sites is operated by Teck Cominco and owned by NANA Corporation. The road is owned by Alaska Industrial Development and Export Authority (AIDEA) which passes through the Cape Krusenstern National Monument, managed by the National Park Service. The mineral soil is processed at the mine, which is located about 50 miles from the ocean, and the concentrate ore is transported by covered trucks to storage buildings at the port. During the open water period, the ore is moved by conveyor belt system from the buildings to barges, and transported from the barges to 3.0 miles off shore and placed into larger vessels.

Elevated levels of zinc and lead were detected along the road corridor between the mine and port in 1991. Subsequent investigations have determined that fugitive dust from the road corridor has resulted in zinc, lead and cadmium contamination along the 52 mile road.

In 2001, Teck Cominco elected to perform a risk assessment to determine whether the contamination poses a risk to human health and the environment. They began collecting soil and water data to assist in characterizing the site and for use in the risk assessment.

#### **FY07 Actions:**

DEC continued to review responses from Teck Cominco's contractor in response to comments on the draft risk assessment report.

FY07 Response Fund Expenditures: \$45,630.00 FY07 Cost Recovery: \$53,896.00

### **FY08 Actions:**

DEC discussed with Teck Cominco comments that remained outstanding regarding Teck Cominco's draft risk assessment report to address fugitive dust issues between the port and Red Dog Mine. DEC entered into comment resolution with Teck Cominco concerning the draft risk assessment report and approved of the final risk assessment report. DEC requested a management plan to address the risks to human health and the environment that were identified in the report.

FY08 Response Fund Expenditures: \$ 37,203.00 FY08 Cost Recovery: \$ 46,193.00

### **FY09 Projected Actions and Expenditure Amounts:**

DEC will issue a Responsiveness Summary to address comments provided by various stakeholders regarding the draft risk assessment report. DEC will review Teck Cominco's draft risk management plan to address fugitive dust.

Estimated FY09 Costs: \$24,800.00

Project/Site Name: River Terrace RV Park

Location: Soldotna, Alaska Project Manager: Rich Sundet

Tel: (907) 269 - 7578 Site ID Number: 1991230918701 Ledger Code: 14974360

### Situation:

River Terrace RV Park (RVRVP) is a 10-ace parcel located adjacent to the Kenai River in Soldotna. A dry cleaner facility operated there from the 1960s through the 1980s. Currently the parcel is occupied by a trailer court, a recreational vehicle park and associated facilities, including a Laundromat. In 1992, a complaint of leaking barrels was receive d by DEC and 22 barrels of waste oil and other hazardous substances were identified on site. One of the 55 gallon drums was labeled "Perchloroethylene" which is also known as tetrachloroethylene or PCE. The owner was requested to have an environmental contractor remove the barrels and investigate the property based on its past use as a dry cleaning facility. The assessments identified soil contamination above DEC cleanup levels for petroleum hydrocarbons and PCE

In 1997, DEC evaluated the information from the site investigation and established alternative cleanup levels (ACL) for the site. The groundwater monitoring results identified PCE above the ACL and the property owner developed a plan to address the problems. The owner excavated approximately 3,300 cy of soil under the direction of EPA and treated it on-site using a soil vapor extraction system. Following a settlement agreement with the property owner DEC assumed the lead role to investigate the

site and performed a water quality and sediment investigation in the Kenai River adjacent to RTRVP. Furthermore, a Remedial Investigation/Feasibility Study (RI/FS) was prepared that further characterized the site and evaluated several remedial alternatives to treat the contamination.

An interim treatment system to treat storm water discharge prior to it entering the Kenai River was installed. A Record of Decision established cleanup levels at the site and specified Hydrogen Release Compound (HRC) as the method to treat the groundwater. The injections would occur in a phased approach. In fall 2000, 56 HRC injection points were installed in Phase I and in 2001, another 51 injection wells were installed under Phase II.

In 2002 DEC determined that the degradation had stalled at the cis 1,2-dichloroethylene (cis DCE) stage and conducted a pilot bioaugmentation study to determine if microbes could facilitate the break down of the cis DCE. DEC continued to monitor the treatment at the site and evaluate trends in contamination in both the groundwater and the sediments in the Kenai River. In addition to cleanup activities, funding as been provided for legal advice on cleanup matters, litigation of the State's cost recovery action, and litigation to retain access to the site for the assessment and cleanup work.

#### **FY07 Actions:**

DEC performed a Phase V treatment by injecting Hydrogen Release Compound into selected injection points in the lower plume area as well as into several new injection wells installed at that time. Monitor well 47 was installed to monitor contaminants in the deeper till of the lower plume area. DEC continued groundwater monitoring at the site by performing semi-annual monitoring in spring and fall. Department of Law responded to a motion by the property owners to vacate the 2000 Consent Decree.

FY07 Response Fund Expenditures: \$198,744.00 FY07 Cost Recovery:

#### **FY08 Projected Actions and Expenditure Amounts:**

Continue semi-annual groundwater monitoring and pore water/sediment sampling in spring 2008.

\$120,000 Estimated FY08 Costs:

**Project/Site Name:** Sand Point Abandoned Drum Site

Location: Sand Point, Alaska

 Project Manager:
 John Brown
 Tel: (907) 269-7688

 Site ID Number:
 07259904601
 Ledger Code: 14241960

#### **Situation:**

ADEC responders spent a considerable amount of time in a multi-agency effort to remove 605 abandoned drums in an old rock quarry in Sand Point between the airport and town. The EPA, ADEC, City of Sand Point, Unga Tribal Council, Qagun Tayagungin Tribal Council, and the Aleutian Pribilof Islands Association are coordinating efforts to clean up this site.

Cleanup actions completed thus far, which involved CART staff, included recovering liquids released from the drums, characterizing the contents of the drums, and consolidating the drums contents into their various recyclable groups (e.g. used oil, gasoline, diesel fuel, antifreeze, water, and regulated hazardous waste). Twenty-five drums were segregated as potential hazardous waste. Diesel fuel, gasoline, and antifreeze were consolidated into sound drums and removed from the site for consumption by the City of Sand Point.

The final volumes of consolidated liquids are as follows:

- Gasoline 18 drums or 990 gallons.
- Diesel fuel 12 drums or 660 gallons.
- Antifreeze 10 drums or 550 gallons.
- Used oil 13,000 gallons.
- Water -2,500 gallons.
- Regulated Hazardous Waste potential 25 drums (laboratory analysis pending)

The second phase of the cleanup started in August 2008 with the site characterization. The Qagun Tayagungin Tribal Council sponsored the drafting of a Quality Assurance Program Plan that provides guidance and structure for the elements of Phase II, which will include funding from Federal sources. The Unga Tribal Council hired Braunstein Geological & Environmental Consultants (BGES), an environmental services consultant, to perform the necessary field and analytical work to make a determination on the status of the used oil, impacted soils, and potential hazardous waste at the site. BGES has completed the field work and is drafting a cleanup plan for the impacted soil, and also a report and interpretation of the analytical results for the consolidated liquids.

#### FY 08 Action:

ADEC reviewed and approved the Quality Assurance Program Plan.

On July 6, 2007 one ADEC responder traveled to the assist with the containment and recovery of the free floating oil in the secondary containment and began the characterization of the contents of the drums. One hundred ninety nine gallons of oil and nine hundred gallons of water were recovered from the spill site.

On August 13, 2007 three ADEC responders traveled to the drum site and completed the drum content characterization. The City of Sand Point hired three additional workers under the direct supervision of ADEC to assist with the liquid consolidation, drum cleaning, and crushing. The drum characterization was completed on August 22, 2007. The City of Sand Point completed the liquids consolidation a week later.

On August 12, 2008 a cost recovery packet was forwarded to the Department of Law for \$46,362.67.

FY08 Response Fund Expenditures: \$30,911.00 FY08 Cost Recovery: \$0.00

### **FY09-Projected Actions and Expenditure Amounts:**

ADEC will monitor the cleanup of impacted soils at the rock quarry, and review the final cleanup report. In the event the cleanup cannot meet the lowest practicable level of contamination the case will be forwarded to the contaminated sites program for additional oversight.

Estimated FY 09 Costs: \$5,000.00

Project/Site Name: Selawik Tank Farm Release

Location:Selawik, AlaskaProject Manager:Paul LhotkaTel: (907)451-2175Site ID Number:08389902301Ledger Code: 14248560

Situation: On 1-23-2008, Selawik Native Store employees contacted ADEC to report that an automated overfill protection valve on the tank farm's day tank had malfunctioned and released an estimated 5000 gallons of diesel into secondary containment. ADEC responded with pumps and response equipment and began recovering product. An estimated 2550 gallons of fuel oil were recovered and transferred to a tank dedicated to hold only the recovered oil. Equipment breakdowns, fresh snow in the fuel, extreme cold temperatures and wind hampered the recovery effort. The decision was made to recover the remaining fuel and de-water the containment in spring. On 5-18-08 ADEC continued recovery efforts using a drum skimmer, rope mop, and sorbents to recover the remaining fuel. An additional 1900 gallons were recovered before reaching clean-up end points. The Native Village of Selawik hired a contractor to conduct routine tank farm maintenance and repair the automated fuel transfer overfill protection. The case is closed and no further action is anticipated by ADEC

#### **FY08 Actions:**

ADEC responded with pumps and response equipment and began recovering product. An estimated 2550 gallons of fuel oil were recovered and transferred to a tank dedicated to hold only the recovered oil. Equipment breakdowns, fresh snow in the fuel, extreme cold temperatures and wind hampered the recovery effort. The decision was made to recover the remaining fuel and de-water the containment in spring. On 5-18-08 ADEC continued recovery efforts using a drum skimmer, rope mop, and sorbents to recover the remaining fuel. An additional 1900 gallons were recovered before reaching clean-up end points. The Native Village of Selawik hired a contractor to conduct routine tank farm maintenance and repair the automated fuel transfer overfill protection. The case is closed and no further action is anticipated by ADEC

FY08 Response Fund Expenditures: \$20,908.00 FY08 Cost Recovery: \$0.00

# **FY08 Projected Actions and Expenditure Amounts:**

None projected

Project/Site Name: Shishmaref Tank Farm Spill

Location: Shishmaref, Alaska

 Project Manager:
 Paul Lhotka
 Tel: (907)451-2175

 Spill Number:
 08389909901
 Ledger Code: 14257660

#### **Situation:**

On 4-18-2008, The City of Shishmaref called to report the discovery of 100-200 gallons of diesel fuel near the city's water plant. Local responders conducted the initial response, while ADEC mobilized Alaska Chadux Corporation to assist. Investigation into the cause revealed that approximately 4,300 gallons were released when tank farm operators opened bulk tank valves and inadvertently overfilled the water plant's day tank. The spill site was delineated while responder's worked to remove and stockpile contaminated snow into lined storage cells. Remaining free product was pumped into a designated storage tank while sandbag berms and underflow dams were constructed to catch residual fuel carried by spring run-off. On 6-19-08, ADEC returned to complete the clean-up and recover product from the contaminated snow cell. The remaining response equipment was demobilized and the site is being transferred to Contaminated Sites for future monitoring.

#### **FY08 Actions:**

Local responders conducted the initial response, while ADEC mobilized Alaska Chadux Corporation to assist. The spill site was delineated while responder's worked to remove and stockpile contaminated snow into lined storage cells. Remaining free product was pumped into a designated storage tank while sandbag berms and underflow dams were constructed to catch residual fuel carried by spring run-off. On 6-19-08, ADEC returned to complete the clean-up and recover product from the contaminated snow cell. The remaining response equipment was demobilized and the site is being transferred to Contaminated Sites for future monitoring.

FY08 Response Fund Expenditures: \$28,267.00 FY08 Cost Recovery: \$0.00

### **FY09-Projected Actions and Expenditure Amounts:**

None projected

<u>Project/Site Name:</u> Sterling ZipMart <u>Location:</u> Sterling, Alaska <u>Project Manager:</u> Linda Nuechterlein

 Project Manager:
 Linda Nuechterlein
 Tel: (907)269-7530

 Site ID Number:
 1995230028501
 Ledger Code: 14662160

#### **Situation:**

The Sterling ZipMart facility was a gas station which opened in 1985. The original underground storage tank (UST) system consisted of two 10,000 gallon steel tanks with a single wall pipe leading to a dispenser island. Whittier Properties, Inc. owned and operated the facility from April 1990 to December 2000. In August-September, 1993, the pipeline system was upgraded to double walled piping. In August, 1995, a new 20,000 gallon, three-compartment tank was installed to replace the two original steel tanks. Prior to the tank upgrade, only gasoline was dispensed. After installation of the three compartment tank, both gasoline and diesel fuels were available. Minor soil and groundwater contamination was encountered at the time of a 1995 tank upgrade. No cleanup action was conducted because it was not reported as a significant problem.

In December 2001, when Whittier Properties was closing the facility, additional contamination assessment was performed. The 2001 fieldwork (conducted initially by the Responsible Party (RP) under the ADEC Financial Assistance Program) identified significant soil and groundwater contamination associated with the piping and fuel dispensers. Thirteen inches of fuel product were detected in two 40 foot deep monitor wells.

A broken fill pipe in the upgraded underground storage tank system has been determined to be the cause of significant fuel releases at the Sterling ZipMart facility. The exact quantity of fuel spilled is unknown, but the Department of Environmental Conservation (DEC) has determined that the quantity exceeds 50,000 gallons, based on a review of fuel records.

DEC assumed the lead role on the project following the RP's indication that they were unable to continue. There were numerous monitor wells installed at the site and on properties adjacent to and downgradient of the Sterling ZipMart. The contamination migrated in a southeasterly direction and poses a risk to several drinking water wells in the area. A free product recovery system was installed resulting in more than 14,500 gallons of product recovered. A free product recovery system was installed resulting in more than 14,500 gallons of product recovered. A soil vapor extraction system (SVES) was also installed which recovered about 2,750 gallons of product. In 2007 the SVES was expanded to the east of the existing SVES. This expansion allowed for treatment and cleanup of the secondary source area on the Sterling Baptist Church property. The SVES was operated throughout the winter of 2006-2007 and removed an additional 750 gallons of gasoline.

# **FY07 Actions:**

The groundwater and drinking water wells in the area continued to be monitored and define the distal extent of the contamination. The cleanup actions included: continued operation of a soil vapor extraction system and expand it to the Sterling Baptist Church property.

FY07 Response Fund Expenditures: \$127,228.00 FY07 Cost Recovery: \$0.00

#### **FY08 Actions**:

The extent of the free product and groundwater (GW) contamination has been reasonably well defined, and a soil vapor extraction (SVE) system continued to operate near the release area. Biannual groundwater monitoring and sampling of target drinking water wells was on-going during FY 08.

FY08 Response Fund Expenditures: \$ 128,476.00 FY08 Cost Recovery: \$ 0.00

# FY09 Projected Actions and Expenditure Amounts:

Groundwater monitoring suggests that the dissolved-phase contaminant plume may still be advancing. Therefore, a pilot study has been proposed to evaluate the effectiveness of treating the down-gradient portion of the plume by injecting an oxygen source (ORC) into the aquifer to enhance natural attenuation and slow the further advance of the down-gradient dissolved phase gasoline plume.

There are also plans to decommission the Underground Storage Tank (UST) and stockpile up to 500 cubic yards of petroleum contaminated soil. A DEC contractor will conduct a feasibility study to evaluate various treatment options for the contaminated stockpiled soil.

FY09 Projected Cost: \$338,900

Project/Site Name: Stevens Village Old School
Location: Stevens Village, Alaska

Project Manager:Cardona-Marek, TamaraTel: (907) 269-7578Site ID Number:3075Ledger Code: 14103080

#### **Situation:**

Old BIA School building had three 4,000 gallon ASTs inside a bermed area. Building removed in 2003 and soils characterized. Tanks and contaminated soil removed in 2004. Soil at limits of excavation (up to 8 feet bgs) detected DRO levels up to 25,300 mg/kg. 1,500 cubic yards of stockpiled soil in landfill was characterized in 2007 (DRO ranged from 134-13,100 mg/kg). Site is now location for a medical clinic. Groundwater (approximately 9 feet bgs) characterization was attempted in 2007. Well points along the Yukon River bank showed no contamination above cleanup levels. Record of decision dated February 6, 2008 indicates a conditional closure was granted for this site.

#### **FY08 Actions:**

Hired contractor to assess groundwater conditions and the soil stockpile in August 2007. Groundwater was not encountered on site (above permafrost level) but four temporary well points sampled ground -surface water interface along Yukon River. No contamination above cleanup levels was detected in water samples. The soil stockpile (approximately 1400 cubic yards) located at the community landfill was sampled.

FY08 Response Fund Expenditures: \$21, 878.00

FY08 Cost Recovery: State Owned - No Cost Recovery

# **FY09 Projected Actions and Expenditure Amounts:**

No expenditures projected at this time.

Estimated FY09 Costs: \$0

Project/Site Name: Togiak Fisheries

 Location:
 Togiak

 Project Manager:
 Eileen Olson
 Tel: (907) 269-7527

 Site ID Number:
 1987250132701
 Ledger Code: 14895460

Situation: This five-acre cannery site is located on a spit across Togiak Bay from the city of Togiak. Gasoline and diesel spills (estimated in excess of 45,000 gallons) reportedly occurred there since 1988. The most recent release was a 260-gallon diesel release from a valve on a line between a supply tank and incinerator discovered on August 1, 2005. Extensive groundwater and soil contamination, including contamination of the adjacent river sediments, was largely mitigated through excavation and on-site thermal remediation by 2006. Togiak Fisheries initiated the risk assessment process for their property in 2005, with the final document submitted in August 2007. As of November 2008 the risk assessment was approved and conditional closure is expected to be granted before the end of the calendar year, with only long-term monitoring remaining to be done.

#### **FY07 Actions:**

ADEC provided regulatory oversight of the risk assessment process that included review of work plans and associated documents.

FY07 Response Fund Expenditures: \$ 12,334.00 FY08 Cost Recovery: \$ 0.00

#### **FY08 Actions:**

Reviewed and approved the risk assessment that will be subject to institutional controls and other conditions to be set forth in Conditional Closure and Record of Decision documents. Received and approved groundwater monitoring report and proposed groundwater sampling schedule.

FY08 Response Fund Expenditures: \$ 1,908.00 FY08 Cost Recovery: \$ 3,701.00

# FY09 Projected Actions and Expenditure Amounts:

Issue conditional closure documents, establish institutional controls (ICs); review future groundwater monitoring submittals and monitor for conditions specified in the closure decision document.

Estimated FY09 Costs: \$ 5,000

Project/Site Name: Trans-Alyeska Pipeline, RGV-32

<u>Location</u>: Between\_Pump Stations 4 and 5 near Coldfoot, Alaska

Project Manager: Walt Sandel/Ed Meggert Tel: 451-2124

<u>Spill Number</u>: 07399900901 <u>Tracking Number</u>: 14164560

# Situations:

On January 9, 2007 Alyeska Pipeline Service Company discovered a spill at the Trans Alaska Pipeline Service (TAPS) Remote Gate Valve (RGV) 32 location. The spill volume was determined to be 400-500 gallons of crude oil. The spill was caused by a loose valve on a 2" threaded O-ring. The spill was from an above ground section of the pipeline to the RGV pad. An Incident Management Team was stood up at the Fairbanks Emergency Operation Center. The pipeline was shut down for a few (about six) hours that day.

# **FY07 Actions:**

Initiated cost recovery procedures/ Case closed.

**FY07** Response Fund Expenditures: \$ 11,288.00 **FY07** Cost Recovery: \$ 12,633.00

# **FY08 Projected Actions and Expenditure Amounts:**

Case closed.

Project/Site Name: Weeks Field Area Wide

Location:Fairbanks, AlaskaProject Manager:Carnahan, JohnTel: (907) 451-2166Site ID Number:none (areawide)Ledger Code: 14231680

#### **Situation:**

Past investigations associated with the Fairview Manor site indicated that solvents were present that were probably associated with off-site sources. Historical research into the local area identified several possible causes of contamination:

- General use of the area as the Weeks Field airfield prior to 1951;
- A former gas station, Fairway Service Station, located at the northeast corner of Airport Way and Cowles Street, which operated until 1968;
- A dry cleaners I ocated in S hoppers F orum on the south side of Airport W ay a long Kennicott Avenue, which has operated nearly continuously under various names at least since 1961; and
- A dry cleaners located in the Arctic Bowl at 10<sup>th</sup> Avenue and Cowles Street that operated from at least 1961 to 1973.

This areawide project was established to investigate the sources of solvents that had been observed in the groundwater and to identify other potential source of contamination associated with the Weeks Field area that may hamper development in the area. When this project began, ADEC was also coordinating the City of Fairbanks and the Environmental Protection Agency on development plans for the Fairview Manor site, which included a \$70 million proposal for senior housing.

### **FY08 Actions:**

An areawide investigation was complete by a contractor in FY2008. The investigation included soil and groundwater sampling in or near areas of suspected source contamination. Sampling activities were completed in state right-of-way, except for sampling conducted on the Fairbanks North Star Borough property. The investigation confirmed that Arctic Bowl and Shoppers Forum were a source of solvent contamination. Petroleum contamination was also found at low levels at the former Fairway Service Station. Additional research into land ownership and tenants was also conducted for two properties in order to identify potentially responsible parties.

FY08 Response Fund Expenditures: \$ 95,182.00 FY08 Cost Recovery: \$ 0.00

# **FY09 Projected Actions and Expenditure Amounts:**

No work is planned for FY09. At locations were contamination was identified, letters will be sent to potentially responsible parties to request further action.

Estimated FY09 Costs: \$0

Project/Site Name: West Nome Tank Farm

<u>Location</u>: Nome, Alaska Project Manager: Sharon Richmond

Project Manager:Sharon RichmondTel: (907) 451-2158Site ID Number:575Ledger Code: 14934760

#### Situation:

This former US Air Force tank farm was built to support the WWII Lend/Lease Program. The property is owned by the USAF and the tank farm was operated from 1944 to 1991 by the USAF and its lessees. Chevron (Standard Oil) and Crowley Maritime. Soil and groundwater is contaminated with petroleum due to historical spills and refueling operations. Free product has been observed on the property and at the water table on the property boundary. Contaminated groundwater is present on and off-site; fuel impacts extend to the Snake River (an anadromous river) and Snake River sediment. Surface water quality violations have not been observed. PCBs and pesticides are potential contaminants of concern. The site consists of the former tank farm property, former fill stands, and remaining pipelines associated with the former tank farm. The USAF Relative Risk Evaluation Worksheets (9/4/95) ranked the former tank farm and pipeline sites as MEDIUM and LOW overall risks, respectively. The USAF worksheets also indicated that limited information is available from the 1988 Woodward-Clyde field investigation and the analytical findings from this report are valueless. A section of pipeline that crossed the Snake River was removed in April 1994; potential contamination along the underground portion of this pipeline and other pipelines has not been completely evaluated. Chevron performed significant characterization of soil contamination along the property boundary and management of contaminated soil and groundwater during the City of Nome's utility upgrade along Port Road in 2004/2005. Crowley conducted a site characterization study in 2008. The USAF is compiling a complete historical site summary report. Contamination and an interim-action treatment system (currently inactive) could interfere with the City's ability to tie in new utility customers.

#### **FY08 Actions:**

This federally-owned site is not DSMOA-eligible because there are multiple responsible parties (RPs: US Air Force, Chevron, and Crowley Maritime). CS staff initiated and participated in the development, approval, and implementation of a site characterization plan so that a corrective action plan can be developed, approved, and implemented in 2009. AG Office assisted during cost allocation negotiations among RPs and compelling the RPs to conduct the 2008 fieldwork; enforcement actions will follow if RPs do not meet requirements for timely site investigation and cleanup. DEC and AGO participated in meetings in Nome and Anchorage with RPs and interested stakeholders (Nome Joint Utilities Systems and the City of Nome), reviewed files, and responded to document submittals.

FY08 Response Fund Expenditures: \$17,156.00 FY08 Cost Recovery: \$0.00

# **FY09 Projected Actions and Expenditure Amounts:**

CS will review 2008 field documents and reports; develop, review, approve and oversee implementation of 2009 proposed plans and work plans for a final remedial action; develop and implement a community/public outreach and participation plan. Continued AG assistance will be required during cost allocation negotiations, potential enforcement actions, and development of decision documents. Multiple project management meetings, stakeholder meetings, and public meetings will be held in Nome and Anchorage, as appropriate.

Estimated FY09 Costs: \$100,000.00

Project/Site Name: Wrangell Institute

Location: Southeast/Wrangell, Alaska
Project Manager: Anne Marie Palmieri

<u>Site ID Number</u>: 1999130128001 <u>Tracking Number</u>: 14646860

#### **Situation:**

The Wrangell Institute was built in 1932 by the Bureau of Indian Affairs and used as a school for Native children until the 1970s. In 1978, the facility was transferred to the Cook Inlet Regional, Inc., and was used for several years as housing for the Forest Service for the Young Adult Conservation Corps. In 1995, ownership of the property was transferred to the City of Wrangell.

Tel: (907) 766-3184

Contamination at the site is the result of leaks and spills along the heating fuel transfer and fueling systems. On-site there were two large 20,000 gallon fuel tanks which stored heating oil for the school. The fuel was transferred from tankers uphill to the tanks by a pipeline and then dispersed to the individual fuel tanks at each building by another pipeline.

In 1999, the City removed all of the tanks and excavated 750 cubic yards of contaminated soil which was stockpiled in a rockpit. In 2001, the City performed a site assessment of the property, demolished all of the buildings, excavated additional contaminated soil which was stockpiled near the site, and collected samples to determine levels of contamination remaining on-site. In fall 2002, DEC contacted the Potentially Responsible Parties (PRPs) to begin discussions about future cleanup actions. In October 2003, DEC performed a thorough site characterization of the site, installing monitoring wells, and collecting soil, sediment, groundwater, and surface water samples.

# **FY07 Actions:**

As much as 8,000 cubic yards of petroleum-contaminated soil remained on site in the spring of 2007. The groundwater is also contaminated with diesel-range organics and polycyclic aromatic hydrocarbons. In March 2007, DEC contracted with SLR Alaska, Inc. to develop workplans for soil removal and water monitoring. In April, SLR conducted additional site characterization to help determine soil disposal options.

The Department of Justice signed a Consent Decree in June resolving issues of who pays for which part of the cleanup costs. The State will receive \$2.35 million as reimbursement for past and future costs incurred by both the State and the City of Wrangell. This money will also pay for cleanup and long-term monitoring. The City requested that DEC conduct the work on the City's behalf, brokering the settlement and managing the cleanup.

FY07 Response Fund Expenditures: \$ 36,100.00 FY07 Cost Recovery: \$ 0.00

#### **FY08 Actions:**

During FY08, DEC issued a contract to a term contractor for the excavating and stockpiling of contaminated soil. Approximately 5500 cubic yards of contaminated soil was excavated and stockpiled in accordance with DEC regulations. The excavation holes were sampled and backfilled with clean soil. In Fall 2007, fieldwork ceased due to the fall rains and the site was secured for the winter. Fieldwork resumed in Spring 2008 and additional soil was excavated and stockpiled. A total of almost 11,000 cubic yards of soil was excavated and stockpiled on-site. All excavations were sampled and backfilled.

FY08 Response Fund Expenditures: \$543,895.00 FY08 Cost Recovery: \$1,907,038.00\*

#### **FY09 Projected Actions and Expenditure Amounts:**

During FY09, the final site excavating activities will be completed and the stockpiles will be secured. The DEC term contractor demobilized from the site. DEC contracted with a term contractor specializing in disposal of contaminated soil to send 400 cubic yards of highly contaminated soil to a landfill in Oregon.

<sup>\*</sup>Includes penalties and settlements.

In FY09, DEC will also transport all of the remaining contaminated soil to the Wrangell Landfill to be used as cover material during the closure of the landfill. The original settlement agreement for the cleanup of the Wrangell Institute specified that the City and Borough of Wrangell would transport the soil, however based upon the increased volume in soil, DEC has agreed to transport the soil. The settlement agreement will be amended to reflect this change.

Estimated FY09 Costs: \$739,570

This page intentionally left blank

# Appendix 3

# OIL AND HAZARDOUS SUBSTANCE RELEASES

# **ALASKA STATUTES**

<u>Sec. 46.08.060</u>. **Report**. (a) The commissioner shall make available a report to the legislature not later than the 10<sup>th</sup> day following the convening of each first regular session of the legislature. The commissioner shall notify the legislature that the report is available. The report may include information considered significant by the commissioner but must include:

- (1) the amount of money expended by the department under AS 46.08.040(a) during the preceding two fiscal years.
- (2) The amount and source of money received and money recovered by or on behalf of the department during the preceding two fiscal years under
  - (A) AS 46.08.020; and
  - (B) AS 46.08.025;
- (3) a summary of municipal participation in the department's responses that were paid for by the fund;
- (4) a detailed summary of department activities in responses paid for by the fund during the preceding two fiscal years, including response descriptions and statements outlining the nature of the threat; in this paragraph, "detailed" includes information describing each personal services position and total compensation for that position, each contract in excess of \$10,000, and each purchase in excess of \$10,000; and
- (5) the projected cost to the department for the next two fiscal years of monitoring, operating, and maintaining sites where response has been completed or is expected to be continued during the next two fiscal years.
- (b) As part of the department's on-going identification efforts associated with oil spill or hazardous substance release or waste sites, the commissioner shall include in the report under this section
  - (1) the number of sites that are included in the department's contaminated sites data base, whether the site is active or closed; and
  - (2) a prioritized listing of those sites, both statewide and by community, based on the immediate and long-term threats to the public health or welfare or to the environment.
- (c) In addition to the department's report required under (a) of this section, the governor shall submit a report about use of the fund during the previous two fiscal years to the legislature not later than the 10<sup>th</sup> day following the convening of each first regular session of the legislature. In the report, the governor shall describe in detail the governor's use of money from the fund, with separate explanations, by agency, of the activities that were paid for under the authority of AS 46.08.045.