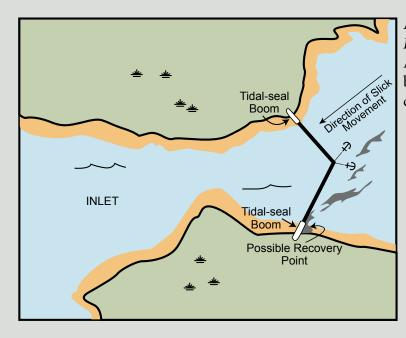
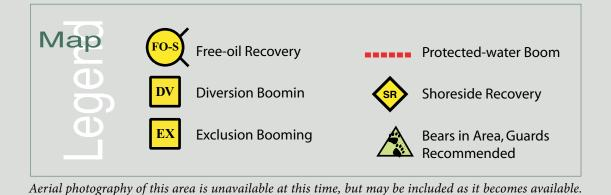


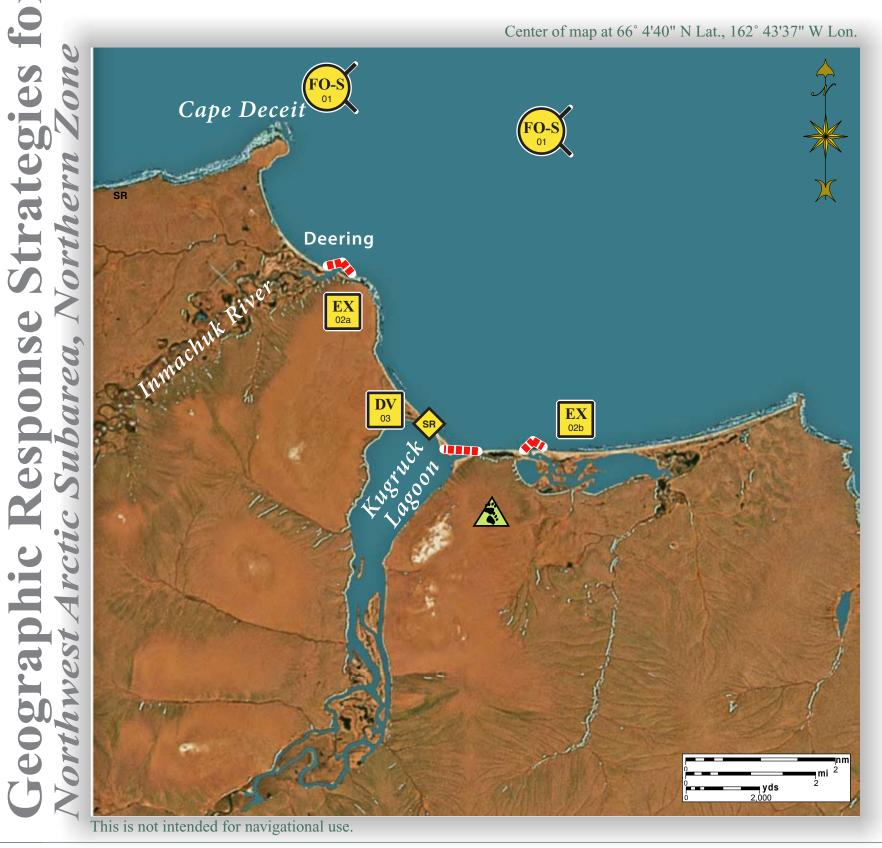
An example of the *Diversion Booming Tactic*. Actual deployment should be adjusted for local conditions.



An example of the *Exclusion Booming Tactic*. Actual deployment should be adjusted for local conditions.



Inmachuk River/Cape Deceit, NWA-N21



ID	Location and Description	Response Strategy	Implementation	Response Resources	Staging Area	Site Access	Resources Protected (months)	Special Considerations
N-21-01	Inmachuk River & Cape Deceit  Nearshore waters in the general area of:  Lat. 66° 05.8 N  Lon. 162°37.0 W	Free-oil Recovery  Maximize free-oil recovery in the offshore & nearshore environment of Inmachuk River & Kugruk Lagoon depending on spill location and trajectory.	Deploy free-oil recovery strike teams upwind and up current of Cape Deceit, Inmachuk River & Kugruk Lagoon.  Focus resources on oil expected to impact Cape Deceit.  Use aerial surveillance to locate incoming slicks.	Deploy multiple free-oil recovery strike teams as required to maximize interception of oil before it impacts sensitive areas.	Deering	Via marine waters Chart 16005	Same as N-21-02	Vessel master should have local knowledge.  Use extreme caution, shoal waters with numerous reefs and rocks.
N-21-02  EX	Inmachuk River & Nearby Lagoon System  a. Lat. 66° 04.48 N Lon. 162°42.70 W  b. Lat. 66° 02.40 N Lon. 162°35.44 W	Exclusion  Exclude oil from impacting the channels leading into the Inmachuk River & the nearby lagoon system.	Deploy anchors and boom with skiffs (class 6).  For each array place the specified amount of protected-water boom in a slight chevron pattern across the entrance to each stream or river.  If sea state and surf condition preclude this deployment, move the boom inside the entrance.  Tend throughout the tide.  Boom Length:  a. 700 ft.  b. 300 ft.	Deployment Equipment 1000 ft. protected-water boom 5 ea. anchor systems 8 ea. anchor stakes Vessels 2 ea. class 6 Personnel/Shift 4 ea. vessel crew 2 ea. response techs Tending Vessels 1 ea. class 6 Personnel/Shift 2 ea. vessel crew 1 ea. response tech	Deering	Via marine waters Chart 16005	Fish- herring spawning, chum, pink, salmon, dolly varden char, rainbow smelt, saffron cod  Birds-waterfowl concentration, seabird nesting (Cape Deceit)  Habitat- marsh, low lying tundra, exposed rocky shore, gravel beaches	Vessel master should have local knowledge.  A population of bears may be present in the area. A bear guard is required during shore operations.  Title 41 permitting required from ADNR.  Threatened or endangered species/habitat is present or possible in the area. Consult with NOAA and DOI prior to deployment.  Tested: not yet
N-21-03  DV	Kugruk Lagoon  Lat. 66° 02.25 N  Lon. 162°37.88 W	Divert and Collect Divert oil to shore-side collection points determined by spill source and trajectory.	Deploy anchors and boom with skiffs (class 6).  Place protected-water boom at proper angle to divert incoming oil to the collection site on the shore.  Set-up collection site using a shore-side collection unit or if oil volume is minimal, use sorbent boom or snare line to provide collection of oil.  Tend throughout the tide.	Deployment Equipment 1200 ft. protected-water boom 6 ea. small anchor systems 4 ea. anchor stakes 1 ea. shore-side collection units Vessels/Personnel/Shift Same as N-21-02 Tending Vessels/Personnel/Shift Same as N-21-02	Deering	Via marine waters Chart 16005	Same as N-21-02	Vessel master should have local knowledge.  FOSC Historic Properties Specialist should MONITOR onsite operations.  Take appropriate measures as outlined in the STAR Manual to protect the beach at the collection site.  Tested: not yet