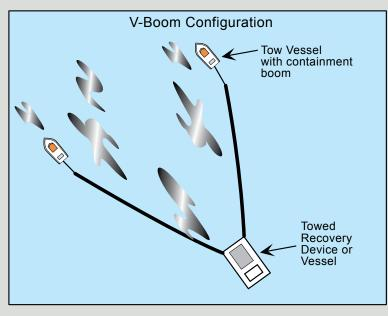
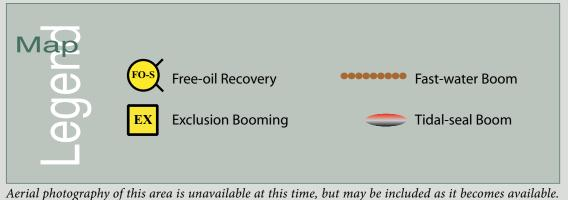


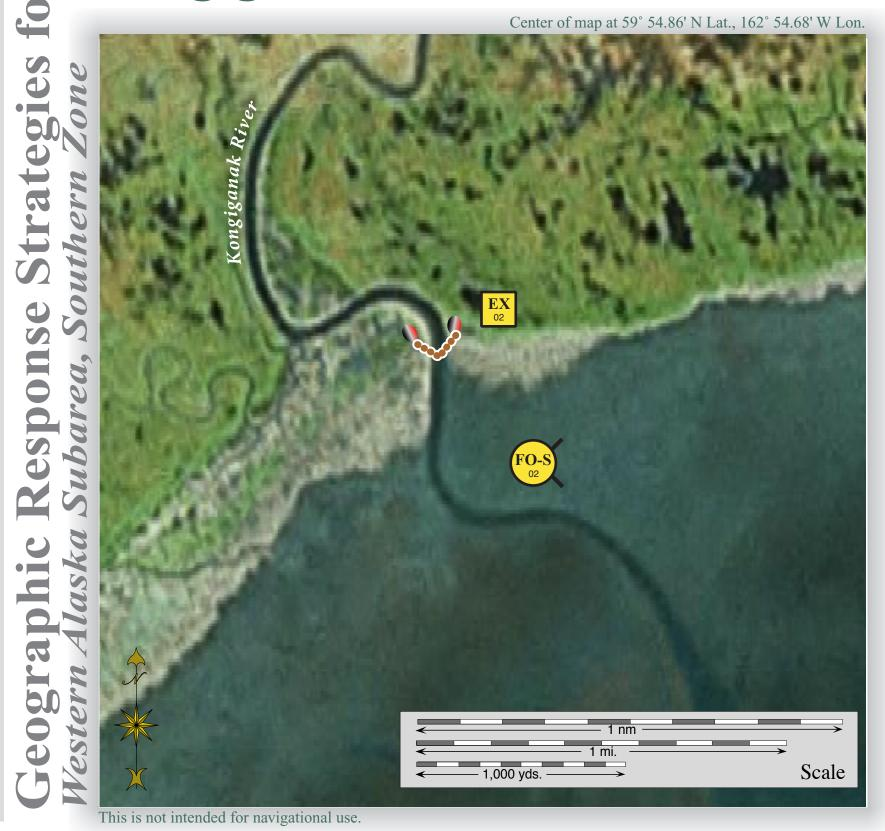
An example of the *Exclusion Booming Tactic*. Actual deployment should be adjusted for local conditions.



An example of the *Free-oil Recovery Tactic*.
Actual deployment should be adjusted for local conditions.



Kongiganak River, WAK-S07



ID	Location and Description	Response Strategy	Implementation	Response Resources	Staging Area	Site Access	Resources Protected (months)	Special Considerations
S-07-01 EX	Kongiganak River Lat. 59° 55.42'N Lon. 162°54.27'W	Exclude oil from impacting the stream and intertidal area in Kongiganak River.	Deploy anchors and boom with skiffs (class 6) at high tide. Place fast-water boom in a chevron pattern across the mouth of the Kongiganak River. Complete the array with 60 ft. of tidal seal boom on each leg. Tend throughout the tide.	Deployment Equipment 400 ft. fast-water boom 120 ft. tidal seal boom 2 ea. anchor systems 4 ea. anchor stakes Vessels 2 ea. class 6 Personnel/Shift 4 ea. vessel crew/general techs Tending Vessels 1 ea. class 6 Personnel/Shift 2 ea. vessel crew/general techs	Kongiganak	Via marine waters Chart 16606	Fish- intertidal spawning-herring(June), white fish Birds-waterfowl, seabird and shorebird concentration Marine mammals-walrus Habitat- exposed tidal flats, peat shoreline, marsh, Human use-subsistence	Vessel master should have local knowledge. Title 41 permitting required from ADNR. THREATENED OR ENDANGERED SPECIES/HABITAT POSSIBLE. Discuss with DOI prior to on-site operations. Surveyed: not yet Tested: not yet
S-07-02	Kongiganak River Nearshore waters in the general area of: Lat. 59° 54.86'N Lon. 164°54.68'W	Free-oil Recovery Maximize free-oil recovery in the offshore & nearshore environment of Kongiganak River depending on spill location and trajectory.	Deploy free-oil recovery strike teams upwind and up current of the Kongiganak River. Use aerial surveillance to locate incoming slicks.	Deploy multiple free-oil recovery strike teams as required to maximize interception of oil before it impacts sensitive areas.	Kongiganak	Via marine waters Chart 16606	Same as S-07-01	Vessel master should have local knowledge. Use extreme caution, shallow waters with shifting channels and bars.